

Staff Report to the Weber County Commission

Weber County Planning Division

Synopsis

Application Information

Application Request: A public hearing and possible action on an application to amend the development

agreement for the previously approved Eagle Crest development, located at approximately 4601 East Fairways Drive. The amendments are intended to help clarify the roles and responsibilities of both the developer and the governing body.

Agenda Date:June 3, 2025Applicant:Eagle Crest, LLCFile Number:ZDA2025-02

Frontier Project Link: https://frontier.co.weber.ut.us/p/Project/Index/21918

Property Information

Approximate Address: 4601 East Fairways Drive in the unincorporated Wolf Creek area.

Current Zone(s): AV-3, F-5, and MPDOZ Proposed Zone(s): AV-3, F-5, and MPDOZ

Adjacent Land Use

North: The Bridges Development South: Patio Springs and Eagle Ridge Subs (Res)

East: Eden Escape Sub (Residential) West: Vacant

Staff Information

Report Presenter: Charlie Ewert

cewert@webercountyutah.gov

801-399-8763

Report Reviewer: RG

Applicable Ordinances

§Title 102, Chapter 5 Rezone Procedures.

§Title 104, Chapter 27 Master Planned Development Overlay Zone.

Legislative Decisions

When the Planning Commission is acting as a recommending body to the County Commission, it is acting in a legislative capacity and has wide discretion. Examples of legislative actions are general plan, zoning map, and land use code amendments. Legislative actions require that the Planning Commission give a recommendation to the County Commission. For this circumstance, criteria for recommendations in a legislative matter require a review for compatibility with the general plan and existing ordinances.

Summary and Background

The purpose of this application is to amend an existing development agreement for the Eagle Crest development project. The Eagle Crest project consumes about 66.63 acres and is located west of the established Wolf Creek neighborhoods. The property's current zoning is not being proposed to change.

The proposed amendment will change the existing development agreement from its current format, simplify it, correct errors, and provide clearer roles and responsibilities for both the developer and the county. The process to amend a legislatively adopted development agreement is the same process used for a rezone. While no zoning is being proposed to change with this amendment, there may be references in this report to rezone process requirements.

The planning commission has recommended approval of the development agreement with specific considerations and recommendations provided in this report.

Policy Analysis

Please see Planning Commission Staff Report (Attachment B).

Planning Commission Motion

Motion: Jeff Barber – Motion to approve ZDA2025-02 per the findings and recommendations of staff with six additions:

- 1 Similar language be added as was [requested by the planning commission to be] added to the Bridges agreement with respect to inspections and approvals.
- 2 2.5 miles of paved path be stipulated.
- 3 The HOA to maintain the 2.5 miles of paved path on a year around basis.
- 4 Add language with respect to minimal earth disturbance throughout the project including on the building lots.
- 5 Add specific language with respect to noise mitigation
- 6 That a traffic study be conducted with respect to mitigating detrimental effects of the additional traffic, with the outlook toward the potential of collecting funds for some future road adjustments to Highway 158 as development continues down beyond this current development.

Motion 2nd: Bryce Froerer.

Motion passes unanimously 4-0.

Staff Review of Proposal and Planning Commission Recommendation

Staff's review of differences between planning commission's recommendation and applicant's final request to the county commission (staff's commentary in italics):

1 – Similar language be added as was [requested by the planning commission to be] added to the Bridges agreement with respect to inspections and approvals.

In the Bridges DA, and now here, the planning commission requested that the allowance for the applicant to require outsourced (expedited) reviews be removed. The applicant has specifically requested it remain in

2 – 2.5 miles of paved path be stipulated.

The Parks, Trails, and Open Space (PTOS) plan has been revised to show these trails and trail easements.

3 – The HOA to maintain the 2.5 miles of paved path on a year around basis.

This provision does not appear to be included in the proposed agreement. If the commission finds it necessary or desirable, then it should be included in the motion and staff and the applicant can make necessary adjustments prior to the chair signing the agreement.

4 – Add language with respect to minimal earth disturbance throughout the project including on the building lots.

This provision does not appear to be included in the proposed agreement. If the commission finds it necessary or desirable, then it should be included in the motion and staff and the applicant can make necessary adjustments prior to the chair signing the agreement.

5 – Add specific language with respect to noise mitigation.

Noise mitigation related to the processing of materials onsite is included in Exhibit E of the agreement.

6 – That a traffic study be conducted with respect to mitigating detrimental effects of the additional traffic, with the outlook toward the potential of collecting funds for some future road adjustments to Highway 158 as development continues down beyond this current development.

There is no specific provision of this nature being proposed in the development agreement. A traffic impact analysis is a usual and typical component of subdivision review. As such, there might not be a need to address it in the development agreement. However, if the commission has specific traffic mitigation concerns, it may be best to address the specificity in the development agreement. If desired, this can also me included in the motion and staff and the applicant will make necessary adjustments prior to the chair signing the agreement.

Commission Considerations

If the commission desires to approve this development agreement amendment, it should approve and execute the proposed development agreement attached as Attachment A.

Attachments

Attachment A: Proposed Development Agreement and Exhibits. Attachment B: Planning Commission Staff Report.



EXECUTION COPY

AMENDED AND RESTATED MASTER DEVELOPMENT AGREEMENT

FOR

EAGLE CREST

June ___, 2025

TABLE OF CONTENTS

RE	CITALS			1-2
1.	Incorpo	2		
	1.1.	Incorpora	ation	2
	1.2.	Definition	ns	2
		1.2.1.	Administrative Modifications	2
		1.2.2.	Administrator	2
		1.2.3.	Applicant	2
		1.2.4.	ARC	2
		1.2.5.	ARMDA	3
		1.2.6.	Buildout	3
		1.2.7.	CLUDMA	3
		1.2.8.	Commission	3
		1.2.9.	County	3
		1.2.10.	County Consultants	3
		1.2.11.	County's Future Laws	3
		1.2.12.	County's Vested Laws	3
		1.2.13.	Default	3
		1.2.14.	Denial/Denied	3
		1.2.15.	Design Standards	3
		1.2.16.	Development	3
		1.2.17.	Development Application	3
		1.2.18.	Development Report	4
		1.2.19.	Dispute	4
		1.2.20.	Dispute Resolution Process	4
		1.2.21.	Exceptions from County Standards	4
		1.2.22.	Exchange at Wolf Creek	4
		1.2.23.	Final Plat	4
		1.2.24.	Home Owners Association(s) (or "HOA(s)")	4
		1.2.25.	Master Plan	4
		1.2.26.	Maximum Residential Dwelling Units ("Maximum RDU's")	4
		1.2.27.	Notice	4
		1.2.28.	Open Space	4
		1.2.29.	Master Developer	4
		1.2.30.	Outsourcing	4
		1.2.31.	Outsourced Work	5
		1.2.32.	Parcel	5
		1.2.33.	Parks, Trails, and Open Space	5

		1.2.34.	Parties	5
		1.2.35.	Party	5
		1.2.36.	Phase	5
		1.2.37.	Prior Agreement	5
		1.2.38.	Private Improvements	5
		1.2.39.	Project	5
		1.2.40.	Property	5
		1.2.41.	Public Infrastructure	6
		1.2.42.	Residential Dwelling Unit ("RDU")	6
		1.2.43.	Subdeveloper	6
		1.2.44.	Subdivision	6
		1.2.45.	Subdivision Application	6
		1.2.46.	System Improvements	6
		1.2.47.	Technical Standards	6
		1.2.48.	The Bridges	6
		1.2.49.	Zoning	6
		1.2.50.	Zoning Map	6
2.	Effect	Of ARMDA	<u>A</u>	6
3.	Development Of The Project			6
	3.1.	Complian	nce with this ARMDA	6
	3.2.	Land Use	es within the Project, Configuration	7
	3.3.	Design St	Standards and Technical Standards	7
	3.4.	Maximun	m RDUs	7
		3.4.1.	Configuration of Maximum RDU's	7
		3.4.2.	Market Rate	7
		3.4.3.	Acknowledgment of Transfer of RDUs	7
	3.5.	Master D	Developer's Discretion	7
		3.5.1.	Concurrency Management of Future Development	7
	3.6.	Required	l Process	8
		3.6.1.	Approval Required Before Development	8
		3.6.2.	Building Permits	8
		3.6.3.	County and Other Governmental Agency Permits	8
		3.6.4.	Fees	8
		3.6.5.	County Cooperation and Approval	8
		3.6.6.	Outsourcing of Processing of Development Applications	9
			3.6.6.1. County Processing	9
			3.6.6.2. <i>Timing</i>	9
			3.6.6.3. Election/Cost Estimate	9
			3.6.6.4. Compliance with Applicable Codes	9
			3.6.6.5. Final Payment	9

			3.6.6.6.	Acceptance of Outsourced Work	9
		3.6.7.	Acceptance of	of Certifications Required for Development Applications	10
		3.6.8.	Independent	Technical Analysis for Development Applications	10
		3.6.9.	Intent of One	-Time Review	10
		3.6.10.	County Denie	al of a Development Application	10
		3.6.11.	Dispute Reso	lution	10
			County Denie	als of Development Applications Based on Denial from Non-County	, Agencies
					10
		3.6.13.	Construction	Prior to Completion of Infrastructure	10
		3.6.14.	Outsourcing	of Inspections	11
			3.6.14.1.	County Processing	11
			3.6.14.2.	Timing	11
			3.6.14.3.	Election/Cost Estimate	11
			3.6.14.4.	Compliance with Applicable Codes	11
			3.6.14.5.	Final Payment	11
			3.6.14.6.	Acceptance of Outsourced Work	12
	3.7.	Parcel Sa	les		12
	3.8.	Accounti	ng for RDUs f	or Developments by Master Developer	12
	3.9. Develop		nent Report		12
		3.9.1.	Ownership		12
		3.9.2.	Maximum RI	OUs	12
		3.9.3.	Units Previou	usly Platted Under this ARMDA	12
		3.9.4.	Ongoing App	lication Units	12
		3.9.5.	Units Propos	ed to be Developed	12
		3.9.6.	Units Transfe	erred or Remaining	12
		3.9.7.	Parks, Trails	, and Open Space	13
		3.9.8.	Material Effe	ects	13
	3.10.	Accounti	ng for Used or	Transferred RDUs	13
	3.11.	Phasing			13
		3.11.1.	Master Plan	and PTOS Compliance	13
		3.11.2.	Concurrency		13
		3.11.3.	Phasing Disc	eretion	13
	3.12.	Short Ter	m Rentals Pro	hibited	13
	3.13.	Fairways	Drive		13
4.	Zoning	and Vested	d Rights		14
	4.1.	Vested R	ights Granted l	by Approval of this ARMDA	14
	4.2.	Exception	ıs		14
		4.2.1.	Master Deve	lopment Agreement	14
		4.2.2.	State and Fed	deral Compliance	14
		4.2.3.	Codes		14

		4.2.4.	Taxes		14
		4.2.5.	Fees		14
		4.2.6.	Compelling,	Countervailing Interest	14
	4.3.	Reserved	Legislative Po	owers	14
5.	Term of	f Agreeme	<u>nt</u>		15
6.	<u>Applica</u>	tion Under	r County's Fut	ure Laws	15
7.	Public Infrastructure				
	7.1.	Construc	tion by Master	· Developer	15
		7.1.1.	Security for	Public Infrastructure	15
		7.1.2.	Bonding for	Landscaping	
	7.2.	Dedication	on of Public In	nprovements	15
8.	<u>Upsizin</u>	g/Reimbur	rsements To M	laster Developer	16
	8.1.	Upsizing			16
	8.2.	Dispute I	Resolution		16
9.	Parks, 7	Trails, and	Open Space		16
	9.1.	PTOS Pla	an		16
10.	On-Site Processing of Natural Materials/Mass Grading				16
	10.1.	On-Site I	Processing		16
	10.2.	Mass Gra	ading		16
11.	<u>Default</u>	17			
	11.1.	17			
	11.2.	Contents	of the Notice	of Default	17
		11.2.1.	Specific Clas	im	17
		11.2.2.	Applicable F	Provisions	17
		11.2.3.	Materiality		17
		11.2.4.	Optional Cu	re	17
		11.2.5.	Dispute Reso	olution	17
	11.3.	Remedie	S		17
		11.3.1.	Law and Equ	uity	17
		11.3.2.	Security		17
		11.3.3.	Future Appr	ovals	17
			11.3.3.1.	Essential Systems	17
			11.3.3.2.	Master Developer Defaults	17
			11.3.3.3.	Defaults of Subdevelopers or Assignees	18
			11.3.3.4.	Reimbursement of costs	18
	11.4. Public Meeting			18	
	11.5.	Emergen	cy Defaults		18
	11.6.	Extended Cure Period			18
	11.7. Default of Assignee			18	
12.	Dispute	Resolution	n		18

	12.1.	Meet and Confer regarding Development A	pplication Denials			
	12.2.	Mediation of Disputes				
		12.2.1. Issues Subject to Mediation				
		12.2.2. Mediation Process				
	12.3.	Arbitration of Disputes				
		12.3.1. Issues Subject to Arbitration				
		12.3.2. Mediation Required Before Arbi	tration			
		12.3.3. Arbitration Process				
	12.4.	District Court				
13.	Notices					
	13.1.	Effectiveness of Notice				
		13.1.1. Hand Delivery				
		13.1.2. Electronic Delivery				
		13.1.3. <i>Mailing</i>				
14.	Admini	strative Modifications				
	14.1.	Allowable Administrative Applications				
		14.1.1. Infrastructure	21			
		14.1.2. Minor Amendment	21			
	14.2.	Application to Administrator	21			
	14.3.	Administrator's Review of Administrative	Modification21			
		14.3.1. Referral as Amendment				
	14.4.	Appeal of Administrator's Denial of Admin	sistrative Modification			
15.	. Amendment					
	15.1.	Who May Submit Modification Application	as			
	15.2.	Modification Application Contents	21			
		15.2.1. Identification of Property				
		15.2.2. Description of Effect				
		15.2.3. Identification of Non-County Ag	encies			
		15.2.4. <i>Map</i>				
		15.2.5. Proposed Text	21			
	15.3.	Fee				
	15.4.	County Cooperation in Processing Modific	ation Applications			
	15.5.	Planning Commission Review of Modifica	ion Applications			
		15.5.1. Review				
		15.5.2. Recommendation				
	15.6. Commission Review of Modification Application					
	15.7. Commission's Objections to Modification Applications					
16.	Estoppel Certificate 22					
17.	Attorne	y's Fees				
18	Heading	JS.	22			

19.	No Third-Party Rights / No Joint Venture 22				
20.). <u>Assignability</u>				
	20.1.	Sale of Lots	23		
	20.2.	Related Entity	23		
	20.3.	Notice	23		
	20.4.	Time for Objection	23		
	20.5.	Partial Assignment	23		
	20.6.	County Objection	23		
	20.7.	Dispute Resolution	23		
	20.8.	Assignees Bound by ARMDA	23		
	20.9.	Recorded Notice	23		
21.	Binding	<u>r Effect</u>	24		
22.	No Wai	ver	24		
23.	Further Documentation24				
24.	Severability				
25.	Force N	1ajeure	24		
26.	5. <u>Time Is Of The Essence</u> 2				
27.	7. Appointment Of Representatives				
28.	Rights (Of Access	24		
29.	Mutual	<u>Drafting</u>	25		
30.	0. Applicable Law				
31.	1. <u>Venue</u>				
32.	2. Entire Agreement				
33.	Conflic	<u>ts</u>	25		
34.	Recorda	ation and Running With The Land	25		
35.	5. <u>Enforcement</u>				
36.	6. <u>Authority</u>				
TA	BLE OF	EXHIBITS	26		
SIC	NI A TI ID	EC	27.29		

AMENDED AND RESTATED MASTER DEVELOPMENT AGREEMENT FOR EAGLE CREST MASTER PLANNED COMMUNITY

This AMENDED AND RESTATED MASTER DEVELOPMENT AGREEMENT is made and entered as of the ____ day of June, 2025, by and between Weber County, a political subdivision of the State of Utah; and the Eagle Crest, LLC, a Utah limited liability company.

RECITALS

- A. The capitalized terms used in these Recitals are defined in Section 1.2, below.
- B. Master Developer owns and is developing the Property.
- C. The County and Master Developer have entered into the Prior Agreements governing the development of the Property.
- D. Other aspects of the Prior Agreements have been either performed, modified, or rendered irrelevant based on the occurrence of various actions and events.
- E. Master Developer and the County desire that the Property be developed in a unified and consistent fashion pursuant to the Master Plan that is adopted and incorporated into this ARMDA.
 - F. Development of the Property will include the Intended Uses as defined in this ARMDA.
- G. Development of the Project as a master planned community pursuant to this ARMDA is acknowledged by the parties to be consistent with CLUDMA and to operate for the benefit of the County, Master Developer, and the general public.
- H. The County Commission has reviewed this ARMDA and determined that it is consistent with CLUDMA.
- I. The Parties acknowledge that development of the Property pursuant to this ARMDA will result in significant planning and economic benefits to the County and its residents by, among other things, requiring orderly development of the Property as a master planned community and increasing property tax and other revenues to the County based on improvements to be constructed on the Property.
- J. Development of the Property pursuant to this ARMDA will also result in significant benefits to Master Developer, by providing assurances to Master Developer that they will have the ability to develop the Property in accordance with this ARMDA.
 - K. Master Developer and the County have cooperated in the preparation of this ARMDA.
- L. The Parties desire to enter into this ARMDA to specify the rights and responsibilities of Master Developer to develop the Property as expressed in this ARMDA and the rights and responsibilities of the County to allow and regulate such development pursuant to the requirements of this ARMDA.
- M. The Parties understand and intend that this ARMDA is a "development agreement" within the meaning of, and entered into pursuant to the terms of, <u>Utah Code Ann.</u> §§ 17-27a-102 and 528 (2025).

- N. This ARMDA and all of its associated "legislative", "broad, competing policy-considerations" and "generally applicable" decisions regarding the development of the Project as those terms are discussed in *Baker v Carlson*, 2018 UT 59 was considered by the Planning Commission on April 29, 2025 pursuant to <u>Utah Code Ann.</u> § 17-27a-528(2)(a)(iii) (2025), in making a recommendation to the County Commission.
- O. The County believes that this ARMDA and the Zoning of the Property constitute the completion of the "legislative", "broad, competing policy-considerations" and "generally applicable" decisions by the County Commission regarding the development of the Project as those terms are discussed in *Baker v Carlson*, 2018 UT 59.
- P. The County intends that the implementation of those "legislative", "broad, competing policy-considerations" and "generally applicable" decisions through the provisions and processes of this ARMDA relating to "fixed criteria" are "administrative" in nature.
- Q. This County's entry into this ARMDA is authorized by the adoption of Ordinance # on June ____, 2025.

NOW, THEREFORE, in consideration of the mutual covenants contained herein, and other good and valuable consideration, the receipt and sufficiency of which is hereby conclusively acknowledged, the County and the Master Developer hereby agree to the following:

TERMS

1. Incorporation of Recitals and Exhibits/ Definitions.

- 1.1. **Incorporation.** The foregoing Recitals and Exhibits "A" "H" are hereby incorporated into this ARMDA.
- 1.2. **Definitions.** As used in this ARMDA, the following terms, phrases, words, and their derivations shall have the meaning given herein where capitalized in this ARMDA. Words not defined herein shall have the same meaning as provided by the County's Vested Laws. When consistent with the context, words used in the present tense include the future, words in the plural number include the singular number, words in the singular number include the plural number, and the use of any gender shall apply to all genders whenever the context requires. The words "shall" and "will" are mandatory and the word "may" is permissive. References to governmental entities (whether persons or entities) refer to those entities or their successors in authority. If specific provisions of law referred to herein are renumbered, then the reference shall be read to refer to the renumbered provision.
 - 1.2.1. *Administrative Modifications* means those modifications to this ARMDA that can be approved by the Administrator pursuant to Section 14.
 - 1.2.2. *Administrator* means the person designated by the County as the Administrator of this ARMDA.
 - 1.2.3. *Applicant* means a person or entity submitting a Development Application.
 - 1.2.4. *ARC* means the Architectural Review Committee created by the HOA.

- 1.2.5. *ARMDA* means this Amended and Restated Master Development Agreement including all of its Exhibits.
- 1.2.6. **Buildout** means the completion of all of the development on all of the Project in accordance with the approved plans.
- 1.2.7. *CLUDMA* means the County Land Use, Development, and Management Act, <u>Utah Code Ann.</u> §§ 17-27a-101, *et seq.* (2025).
- 1.2.8. *Commission* means the elected County Commission of the County.
- 1.2.9. *County* means Weber County, a political subdivision of the State of Utah.
- 1.2.10. *County Consultants* means those outside consultants employed by the County in various specialized disciplines such as traffic, hydrology, or drainage, for reviewing certain aspects of the development of the Project.
- 1.2.11. *County's Future Laws* means the ordinances, policies, standards, procedures, and processing fee schedules of the County which may be in effect as of a particular time in the future when a Development Application is submitted for a part of the Project, and which may or may not be applicable to the Development Application depending upon the provisions of this ARMDA.
- 1.2.12. *County's Vested Laws* means the "Uniform Land Use Code of Weber County, Utah" which is codified as "Part II Land Use Code" in the "Weber County Code" which is in effect as of the date of this MDA except for "Title 102" of the Uniform Land Use Code of Weber County, Utah which is not included as a part of the County's Vested Laws and which are attached as Exhibit "H".
- 1.2.13. *Default* means a material breach of this ARMDA.
- 1.2.14. **Denial/Denied** means a formal denial issued by the final decision-making body of the County for a particular type of Development Application but does not include review comments or "redlines" by County staff.
- 1.2.15. *Design Standards* means the general standards for design of lots and RDUs as specified in Exhibit E.
- 1.2.16. **Development** means the development of any improvement, whether public or private, on the Project pursuant to an approved Development Application, including, but not limited to, any Public Infrastructure, Private Improvement, Subdivision, or any of the Intended Uses.
- 1.2.17. **Development Application** means an application to the County for development of a portion of the Project including a Subdivision or any other permit, certificate or other authorization from the County required for development of the Project.

- 1.2.18. **Development Report** means a report containing the information specified in Section 3.9 submitted to the County by Master Developer for a Development by Master Developer or for the sale of any Parcel to a Subdeveloper or the submittal of a Development Application by a Subdeveloper pursuant to an assignment from Master Developer.
- 1.2.19. *Dispute* means any disagreement between the Parties regarding the administration or implementation of the ARMDA, including but not limited to Denial or a Default.
- 1.2.20. *Dispute Resolution Process* means the processes for resolving any Dispute as specified in Section 12.
- 1.2.21. *Exceptions from County Standards* means the Technical Standards (Exhibit D) and the Design Standards (Exhibit E) which contain certain modifications to or from the County's current engineering and site design requirements.
- 1.2.22. *Exchange at Wolf Creek* means a development contemplated by a party related to Master Developer that is part of the subject of a "Development Agreement" dated as of August 15, 2023 recorded as Entry # 3297522 in the books and records of the Weber County Recorder.
- 1.2.23. *Final Plat* means the recordable map or other graphical representation of land prepared in accordance with <u>Utah Code Ann.</u> § 17-27a-603 (2025), or any successor provision, and approved by the County, effectuating a Subdivision of any portion of the Project.
- 1.2.24. *Home Owner Association(s) (or "HOA(s)")* means one or more associations formed pursuant to Utah law to perform the functions of an association of property Master Developer.
- 1.2.25. *Master Plan* means the general layout of the types and areas of development of the Project as illustrated on Exhibit "B".
- 1.2.26. *Maximum Residential Dwelling Units ("Maximum RDUs")* means the development on the Property of one hundred ninety-two (192) Residential Dwelling Units.
- 1.2.27. *Notice* means any notice to or from any party to this ARMDA that is either required or permitted to be given to another party.
- 1.2.28. *Open Space* means that definition as found in the County's Vested Laws as may be modified by the Master Plan.
- 1.2.29. *Master Developer* means the Eagle Crest, LLC, which owns the Property.
- 1.2.30. *Outsourcing* means the process of the County contracting with County Consultants or paying overtime to County employees to provide technical support in the review and approval of the various aspects of a

- Development Application as is more fully set out in this ARMDA. Outsourcing shall be at the sole discretion of the County.
- 1.2.31. *Outsourced Work* means any work performed pursuant to Outsourcing.
- 1.2.32. *Parcel* means a portion of the Property that is created by the Master Developer to be sold to a Subdeveloper that is not an individually developable lot and that has not been created as a Subdivision.
- 1.2.33. *Parks, Trails, and Open Space ("PTOS") Plan* means the plan for developing the parks, trails, and open space in the Project as specified in the PTOS Plan, Exhibit "C".
- 1.2.34. *Parties* means the Master Developer, and the County.
- 1.2.35. *Party* means either the Master Developer, or the County individually.
- 1.2.36. *Phase* means the development of a portion of the Project at a point in a logical sequence as determined by Master Developer.
- 1.2.37. *Prior Agreements* means any and all prior development agreements with the County or conditional use permits pertaining to the general development layout of the Property, including: a "Zoning and Development Agreement dated October 11, 2002, which is recorded as Entry # 1883524; an "Agreement Amending and Clarifying the Weber County Development Agreement for the Wolf Creek Resort" dated February 3, 2015, which is recorded as Entry # 2768159; an "Agreement Amending and Clarifying the Weber County Development Agreement for the Wolf Creek Resort" dated March 22, 2016, which is recorded as Entry # 2784398; a "Second Amendment to Weber County Development Agreement for the Wolf Creek Resort" dated June 14, 2016, which is recorded as Entry # 2802028; a "Third Amendment to Weber County Development Agreement for the Wolf Creek Resort" dated January 2, 2018, which is recorded as Entry # 22917393; a "Weber County Zoning Development Agreement" dated March 28, 1997, which is recorded as Entry Number 1463065; and "Development Agreement" dated August 15, 2023, which is recorded as Entry # 3297522.
- 1.2.38. *Private Improvements* means those elements of infrastructure needed for the completion of a Development which are not planned to be dedicated to the County.
- 1.2.39. *Project* means the total development to be constructed on the Property pursuant to this ARMDA with the associated public and private facilities, Intended Uses, Maximum RDUs, and all of the other aspects approved as part of this ARMDA.
- 1.2.40. *Property* means the approximately fifty-eight and sixty-five hundredths (58.65) acres as illustrated on Exhibit "B" and legally described in Exhibit "A".

- 1.2.41. **Public Infrastructure** means those elements of infrastructure that are planned to be dedicated to the County or other respective public entity as a condition of the approval of a Development Application including, but not limited to, the roads, drainage plan, and utilities.
- 1.2.42. *Residential Dwelling Unit ("RDU")* means a single unit intended to be occupied for residential living purpose.
- 1.2.43. *Subdeveloper* means a person or an entity not "related" (as defined by Internal Revenue Service regulations) to Master Developer which purchases a Parcel for development.
- 1.2.44. *Subdivision* means the division of any portion of the Project into developable lots pursuant to CLUDMA.
- 1.2.45. *Subdivision Application* means the application to create a Subdivision.
- 1.2.46. **System Improvements** means those components of the Public Infrastructure that are defined as such under the Utah Impact Fees Act.
- 1.2.47. *Technical Standards* means a detailed listing of those engineering and other technical requirements for the development of the Public Infrastructure and the Private Improvements that may be different from those otherwise applicable under the County's Vested Laws as specified in Exhibit "D".
- 1.2.48. *The Bridges* means a development contemplated by a party related to Master Developer that is the subject of an Amended and Restated Master Development Agreement dated as of May _____, 2025 recorded as Entry # _____ in the books and records of the Weber County Recorder.
- 1.2.49. **Zoning** means the zoning of the Property as FR-3 as modified by this ARMDA.
- 1.2.50. **Zoning Map** means the map of the zoning of the Property as FR-3 attached as Exhibit "G".
- 2. Effect of ARMDA. Except as specified herein, this MDA shall be the sole development agreement between the parties related to the Project and the Property. The Prior Agreements are hereby novated and superseded and shall be of no effect regarding the Property. The County and Master Developer shall record a Notice with the County Recorder of that novation in the chain of title of the Property. The Master Declaration of Covenants, Conditions and Restrictions dated May 15, 2002, recorded as Entry No, 1882728 in Book 2275 at Page 460, as amended by the First Amendment dated January 5, 2007 and recorded as Entry No. 2234358 and as amended by the Second Amendment dated February 26, 2013 and recorded as Entry No. 2624950, are not subject to this ARMDA and are recognized and acknowledged as being in full force and effect for Property.

3. **Development of the Project.**

3.1. **Compliance with this ARMDA.** Development of the Project shall be in accordance

with the County's Vested Laws, the County's Future Laws (only to the extent that these are applicable as otherwise specified in this ARMDA), and this ARMDA.

- 3.2. Land Uses within the Project, Configuration. The Master Plan reflects the general location and configuration of the Intended Uses and Open Space within the Project. The Master Plan provides the development requirements of the various aspects of the Project. Requirements not set forth in the Master Plan are controlled by the ARMDA, including the other exhibits thereto.
- 3.3. **Design Standards and Technical Standards.** The Project shall be engineered and designed pursuant to the County's Vested Laws except as those may be modified by the Design Standards or the Technical Standards. If there is any conflict between the Design Standards or the Technical Standards with the County's Vested Laws, the Design Standards and/or the Technical Standards shall control.
- 3.4. **Maximum RDUs.** At Buildout of the Project, Master Developer shall be entitled to have developed the Maximum RDUs as specified in and pursuant to this ARMDA subject to the restrictions on RDUs of Master Developer's Property. Buildings ancillary to a primary residential use, churches, schools, municipal or other institutional/governmental and other similar non-residential uses shall not be counted as a Residential Dwelling Unit for purposes of the Maximum RDUs. The development of other Intended Uses as provided in this ARMDA shall not reduce the number of Maximum RDUs.
 - 3.4.1. *Configuration of Maximum RDU's*. The general configuration of the Maximum RDU's is identified in the Master Plan. The Master Plan reflects the general location and configuration of PTOS, and residential uses within the Project.
 - 3.4.2. *Market Rate*. All of the RDUs in the Project are market rate units and there is no "affordability" requirements for any of the RDUs.
 - 3.4.3. Acknowledgment of Transfer of RDUs. The parties acknowledge that eighty (80) of the Maximum RDUs for the Project have been transferred into the Project from the Exchange at Wolf Creek and can no longer be used at the Exchange at Wolf Creek. No new units are being created by this ARMDA. The transfer of those eighty (80) RDUs is also partially compensated for by an entity related to Master Developer agreeing to construct Fairways Drive as a part of The Bridges.
- 3.5. **Master Developers' Discretion**. Nothing in this ARMDA shall obligate the Master Developer to construct the Project or any particular Phase therein or portion thereof, and the Master Developer shall have the discretion to determine whether to construct a particular Development or Phase based on such Master Developer's business judgment.
 - 3.5.1. Concurrency Management of Future Development. Any phasing shall ensure appropriate access, fire protection, utilities, and other infrastructure for future phases and Master Developer shall seek the County's input on such issues prior to submitting a Development Application for such phasing. Once construction has begun on a specific Development or Phase, the relevant Master Developer or Subdeveloper(s) shall have the obligation to complete the public and private road, storm drain, water, and other improvements that are a condition of the approved Development Application for such Development.

3.6. Required Process.

- 3.6.1. Approval Required Before Development. A Development Application shall be submitted for any Development. Except as otherwise provided herein, no improvements shall be constructed within the Project without Master Developer or a Subdeveloper first obtaining approval of the Development Application for such Development from the County. Upon approval by the County of any Development Application, the Development related to such approval may be improved in accordance with the approved Development Application, subject to the terms, conditions, and provisions of the Development Application.
- Building Permits. No building permit shall be issued by the County for 3.6.2. construction of any Development unless Master Developer or a Subdeveloper has completed to the level required by the County's Vested Laws the required infrastructure to comply with County requirements for phasing of infrastructure and completion of off-site improvements required by the relevant Development Application. Building permits shall be issued once there is water necessary for fire protection and any required street is constructed to a level that supports all of the fire authority's fire apparatuses. Except as provided in the County's Vested Laws, no buildings, improvements, or other structures shall be constructed within the Project without Master Developer and/or a Subdeveloper first obtaining an appropriate building permit(s), and/or grading and excavation permits, as applicable. Master Developer and/or a Subdeveloper may apply for and obtain a grading permit following approval of a preliminary Subdivision plat if Master Developer and/or a Subdeveloper has submitted and received approval of a site grading plan from the County Engineer and all required fees are paid.
- 3.6.3. *County and Other Governmental Agency Permits.* Before commencement of construction or Development of any buildings, structures or other work or improvements upon any portion of the Project, Master Developer or a Subdeveloper shall, at its expense, secure, or cause to be secured, any and all permits which may be required by the County or any other governmental entity having jurisdiction over the work. The County shall reasonably cooperate with Master Developer or a Subdeveloper in seeking to secure such permits from other governmental entities.
- 3.6.4. *Fees.* Master Developer or a Subdeveloper shall pay to the County the standard fees applicable to any submittal of a Development Application under the County's fee schedule in effect at the time of the application.
- 3.6.5. *County Cooperation and Approval.* The County shall cooperate reasonably and in good faith in promptly processing and reviewing all Development Applications in accordance with the procedures identified in this ARMDA. Development Applications shall be approved by the County if such Development Applications comply with the applicable portions of the County's Vested Laws, the County's Future Laws (if applicable, and this ARMDA.

3.6.6. Outsourcing of Processing of Development Applications.

- 3.6.6.1. County Processing. The provisions of Section 3.6.6 and 3.6.14 shall not apply to any Development Application being processed by the County, either directly or as an outsource from another jurisdiction, under the authority of the County Commission using the County's Vested Laws.
- 3.6.6.2. <u>Timing</u>. Within fifteen (15) business days after receipt of a Development Application and upon the request of Master Developer, the County and Master Developer will confer to determine whether the County desires to Outsource the review of any aspect of the Development Application to ensure that it is processed on a timely basis.
- 3.6.6.3. Election/Cost Estimate. If the County or Master Developer determines in either of their its discretion that Outsourcing is appropriate to meet review timeliness requirements of State Code, then the County shall promptly estimate the reasonably anticipated differential cost of Outsourcing in the manner selected by the County in good faith consultation with the Master Developer or Subdeveloper (either overtime to County employees or the hiring of a County Consultant). If the Master Developer or a Subdeveloper notifies the County that it desires to proceed with the Outsourcing based on the County's estimate of costs, then the Master Developer or Subdeveloper shall deposit in advance with the County the estimated differential cost and the County shall then promptly proceed with having the work Outsourced.
- 3.6.6.4. Compliance with Applicable Codes. Any Outsourced work shall be performed pursuant to applicable standards including, but not limited to, the County's Vested Laws, Federal law, State Code, and any adopted uniform standards such as AASHTO, the IBC and the IFC.
- 3.6.6.5. Final Payment. Upon completion of the Outsourcing Work and the provision by the County of an invoice (with such reasonable supporting documentation as may be requested by Master Developer or Subdeveloper) for the actual differential cost (whether by way of paying a County Consultant or paying overtime to County employees) of Outsourcing, Master Developer or the Subdeveloper shall, within ten (10) business days pay or receive credit (as the case may be) for any difference between the estimated differential cost deposited for the Outsourcing and the actual cost differential. Any dispute regarding his section shall be resolved pursuant to the Dispute Resolution Processes.
- 3.6.6.6. <u>Acceptance of Outsourced Work.</u> The County shall accept the results of any Outsourced Work under this section unless the

County determines that the Outsourced Work has not been performed pursuant to County standards or is materially incorrect. If the County does not give Master Developer Notice within ten (10) business days of receiving the Outsourced Work that the County disputes the acceptability of the Outsourced Work, then the County shall be deemed to have accepted the Outsourced Work. Any disputes relating to the Outsourced Work shall be subject to the Dispute Resolution Process.

- 3.6.7. Acceptance of Certifications Required for Development Applications. Any Development Application requiring the signature, endorsement, or certification and/or stamping by a person holding a license or professional certification required by the State of Utah in a particular discipline shall be so signed, endorsed, certified or stamped signifying that the contents of the Development Application comply with the applicable regulatory standards of the County.
- 3.6.8. *Independent Technical Analyses for Development Applications*. If the County needs technical expertise beyond the County's internal resources to determine impacts of a Development Application such as for structures, bridges, water tanks, and other similar matters which are not required by the County's Vested Laws to be certified by such experts as part of a Development Application, the County may engage such experts as County Consultants, with the actual and reasonable costs, being the responsibility of Applicant.
- 3.6.9. *Intent of One-Time Review.* The County should endeavor to make all of its redlines, comments or suggestions at the time of the first review of the Development Application unless any changes to the Development Application raise new issues that need to be addressed.
- 3.6.10. *County Denial of a Development Application*. If the County denies a Development Application the County shall provide with the denial a Notice advising the Applicant of the reasons for denial including specifying the reasons the County believes that the Development Application is not consistent with this ARMDA, the Master Plan, and/or any applicable County's Vested Laws (or, if applicable, the County's Future Laws).
- 3.6.11. *Dispute Resolution*. The County's denial of any Development Application shall be subject to the Dispute Resolution Processes.
- 3.6.12. County Denials of Development Applications Based on Denials from Non-County Agencies. If the County's denial of a Development Application is based on the denial of the Development Application by a Non-County Agency, Master Developer shall appeal any such denial through the appropriate procedures for such a decision and not through the processes specified herein.
- 3.6.13. *Construction Prior to Completion of Infrastructure*. Master Developer may apply for and obtain building permits and/or temporary Certificates

of Occupancy for uninhabited model homes, home shows, sales offices, construction offices or similar uses pursuant to the County's Vested Laws prior to the installation of all Public Infrastructure and Improvements required to be eventually completed so long as such installation is secured consistent with the County's Vested Laws including the requirements for fire protection. No permanent Certificate of Occupancy shall be issued by the County, except in compliance with the County's Code.

3.6.14. Outsourcing of Inspections.

- 3.6.14.1. <u>County Processing.</u> The provisions of Section 3.6.14 shall not apply to any inspections being performed by the County, either directly or as an outsource from another jurisdiction, under the authority of the County Commission using the County's Vested Laws.
- 3.6.14.2. <u>Timing.</u> Within fifteen (15) business days after receipt of a request from Master Developer to Outsource the inspections of the construction of any Development, the County and Master Developer will confer to determine whether the County desires to Outsource the inspections to ensure that they are processed on a timely basis.
- 3.6.14.3. Election/Cost Estimate. If the County or Master Developer determines in either of their discretion that Outsourcing is appropriate, then the County shall promptly estimate the reasonably anticipated differential cost of Outsourcing in the manner selected by the County in good faith consultation with the Master Developer or Subdeveloper (either overtime to County employees or the hiring of a County Consultant). If the Master Developer or a Subdeveloper notifies the County that it desires to proceed with the Outsourcing based on the County's estimate of costs, then the Master Developer or Subdeveloper shall deposit in advance with the County the estimated differential cost and the County shall then promptly precede with having the work Outsourced.
- 3.6.14.4. Compliance with Applicable Codes. Any Outsourced work shall be performed pursuant to applicable standards including, but not limited to, the County's Vested Laws, Federal law, State Code, and any adopted uniform standards such as AASHTO, the IBC and the IFC.
- 3.6.14.5. <u>Final Payment.</u> Upon completion of the Outsourcing services and the provision by the County of an invoice (with such reasonable supporting documentation as may be requested by Master Developer or Subdeveloper) for the actual differential cost (whether by way of paying a County Consultant or paying overtime to County employees) of Outsourcing, Master Developer or the Subdeveloper shall, within ten (10) business days pay or receive credit (as the case may be) for any difference

between the estimated differential cost deposited for the Outsourcing and the actual cost differential. Any dispute regarding his section shall be resolved pursuant to the Dispute Resolution Processes.

- 3.6.14.6. <u>Acceptance of Outsourced Work.</u> The County shall accept the results of any outsourced decision under this section without any further review by the County.
- 3.7. **Parcel Sales.** The County acknowledges that the precise location and details of the public improvements, lot layout and design, and any other similar item regarding the development of a particular Parcel may not be known at the time of the creation of or sale of a Parcel. Master Developer may obtain approval of a Parcel in any manner allowed by law. If, pursuant to Utah Code Ann. § 17-27a-103 (2025), there are no individually developable lots in the Parcel, the creation of the Parcel would not be subject to subdivision requirement in the County's Vested Laws including the requirement to complete or provide security for any Public Infrastructure at the time of the creation of the Parcel. The responsibility for completing and providing security for completion of any Public Infrastructure in the Parcel shall be that of the Master Developer or a Subdeveloper upon a subsequent Subdivision of the Parcel that creates individually developable lots. An instrument shall be recorded specifying the material details of any Parcel sale such as the number of acres, number of units and any other material information regarding what rights and/or obligations are being sold. The recorded instrument shall be signed by Master Developer and the buyer. The County shall also sign acknowledging that it has notice of the sale and that the recorded instrument complies with this subsection.
- 3.8. Accounting for RDUs for Developments by Master Developer. At the recordation of a final plat or other approved and recorded instrument for any Development developed by Master Developer that includes RDUs, Master Developer shall provide the County a Development Report showing any RDUs used with the Development and the RDUs remaining with Master Developer and for the entire remaining Project.
- 3.9. **Development Report.** With any Development Application, Master Developer shall file a Development Report showing:
 - 3.9.1. *Ownership* of the portion of the Property subject to the Development Application;
 - 3.9.2. *Maximum RDUs* The Maximum RDUs allowed by this ARMDA;
 - 3.9.3. *Units Previously Platted Under This ARMDA*. The number of RDUs previously platted pursuant to this MDA and their percentage of the Maximum RDUs;
 - 3.9.4. *Ongoing Application Units*. The number of RDUs that are part of a submitted but not yet platted Development Application, and their percentage of the Maximum RDUs;
 - 3.9.5. *Units Proposed to be Developed.* The number of RDUs intended to be platted by the proposed Development Application, and their percentage of the Maximum RDUs;
 - 3.9.6. *Units Transferred or Remaining.* The number of RDUs remaining with

- Master Developer pursuant to this ARMDA and their percentage of the Maximum RDUs;
- 3.9.7. *Parks, Trails, and Open Space.* The amount, type, location, and timing of any Parks, Trails, and Open Space, including the percentage of acreage for Parks and Open Space, or linear feet of trails, separating paved trail quantities from soft trail quantities, together with all of their respective percentage of totals proposed in the PTOS; and
- 3.9.8. *Material Effects.* Any material effects of the sale on the Master Plan.
- 3.10. Accounting for Used or Transferred RDUs. Master Developer is responsible for the accounting of, disposition of, or use of all RDUs within the Project. County shall have no obligation or authority to oversee, regulate, or mediate Master Developer's sale or other transfer of RDUs to any other party owning land within the Project, provided that their use is in compliance with this ARMDA and County Laws.
- 3.11. **Phasing.** The County acknowledges that Master Developer may develop the Project in Phases. No sequential phasing is implied by any numbering in the Master Plan. The Parties acknowledge that the most efficient and economic development of the Project depends on numerous factors, such as market conditions and demand, infrastructure planning, competition, the public interest, and other similar factors.
 - 3.11.1. *Master Plan and PTOS Compliance*. The Development Application for any Phase shall comply with the Master Plan and the PTOS Plan.
 - 3.11.2. *Concurrency*. The Development Application for each Phase shall establish that the needs of future phases for Public Infrastructure are properly accounted for and provide for future access and infrastructure connectivity and compatibility with future phases including the temporarily dead-end street provisions in County Vested Laws
 - 3.11.3. *Phasing Discretion.* Except as specified herein, the development of the Project in Phases shall be in the sole discretion of Master Developer.
- 3.12. **Short Term Rentals Prohibited.** None of the RDUs in the Project shall be used for short term rentals.
- 3.13. **Fairways Drive**. Prior to or with the issuance of the first building permit that requires access from Fairways Drive Master Developer shall, at its own cost and expense, shall construct Fairways Drive to the point specified in Exhibit "F". Prior to or with the Development Application for the 51st permit for building an RDU under this MDA, Master Developer shall cause the completion of Fairways Drive as specified in Exhibit "F". If County constructs any portion of Master Developer's responsibility for Fairways Drive, Master Developer agrees to reimburse County for actual and reasonable costs with appropriate documentation within sixty (60) days. For that portion of Fairways Drive where it is adjacent to property not owned by Master Developer as illustrated on Exhibit "F", Master Developer shall be responsible for only ½ of the costs of the road if it is constructed by the County.

4. Zoning and Vested Rights.

- 4.1. **Vested Rights Granted by Approval of this ARMDA.** To the maximum extent permissible under the laws of Utah and the United States and at equity, the County and Master Developer intend that this ARMDA grants to Master Developer all rights to develop the Project in fulfillment of this ARMDA except as specifically provided herein. The Parties intend that the rights granted to Master Developer under this ARMDA are contractual and also those rights that exist under statute, common law and at equity. The Parties specifically intend that this ARMDA grants to Master Developer "vested rights" as that term is construed in Utah's common law and pursuant to Utah Code Ann. § 17-27a-508 (2025).
- 4.2. **Exceptions.** The restrictions on the applicability of the County's Future Laws to the Project as specified in Section 1.2.11 are subject to only the following exceptions:
 - 4.2.1. *Master Developer Agreement.* County's Future Laws that Master Developer agrees in writing to the application thereof to the Project;
 - 4.2.2. **State and Federal Compliance.** County's Future Laws which are generally applicable to all properties in the County, and which are required to comply with State and Federal laws and regulations affecting the Project;
 - 4.2.3. *Codes.* County's Future Laws that are updates or amendments to existing building, plumbing, mechanical, electrical, dangerous buildings, drainage, or similar construction or safety related codes, such as the International Building Code, the APWA Specifications, AAHSTO Standards, the Manual on Uniform Traffic Control Devices or similar standards that are generated by a nationally or statewide recognized construction/safety organization, or by the State or Federal governments and are required to meet legitimate concerns related to public health, safety or welfare;
 - 4.2.4. *Taxes*. Taxes, or modifications thereto, so long as such taxes are lawfully imposed and charged uniformly by the County to all properties, applications, persons, and entities similarly situated:
 - 4.2.5. *Fees.* Changes to the amounts of fees (but not changes to the times provided in the County's Vested Laws for the imposition or collection of such fees) for the processing of Development Applications that are generally applicable to all development within the County (or a portion of the County as specified in the lawfully adopted fee schedule) and which are adopted pursuant to State law;
 - 4.2.6. *Compelling, Countervailing Interest.* Laws, rules or regulations that the County's land use authority finds, on the record, are necessary to avoid jeopardizing a compelling, countervailing public interest pursuant to <u>Utah Code Ann.</u> § 17-27a-508(1)(a)(ii) (2025).
- 4.3. **Reserved Legislative Powers.** The Parties acknowledge that under the laws of the State of Utah (including <u>Utah Code Ann.</u> § 17-27a-528 (2025)) and the United States, the County's authority to limit its police power by contract has certain restrictions. As such, the limitations, reservations, and exceptions set forth herein are intended to reserve for the County those police powers that cannot be so

limited. Notwithstanding the retained power of the County to enact such legislation under the County's police powers, such legislation shall only be applied to modify the vested rights of the Master Developer under the terms of this ARMDA based upon the policies, facts, and circumstances meeting the compelling, countervailing public interest exception to the vested rights doctrine in the State of Utah. Any such proposed legislative changes affecting the vested rights of the Master Developer under this ARMDA shall be of general application to all development activity in the County and, unless the County declares an emergency, Master Developer shall be entitled to prior written notice and an opportunity to be heard with respect to any proposed change and its applicability to the Project under the compelling, countervailing public interest exception to the vested rights doctrine.

- 5. Term of Agreement. The initial term of this ARMDA shall be until December 31, 2034. If as of that date, Master Developer is in compliance of this ARMDA and has not been declared to be in default as provided in Section 11, or if a default has been declared but has been cured or is in the process of being cured as provided therein, then this ARMDA shall be automatically extended until December 31, 2039, and, thereafter, for two (2) additional period of five (5) years each provided the forgoing condition is true. This ARMDA shall also terminate automatically at Buildout.
- 6. Application Under County's Future Laws. Without waiving any rights granted by this ARMDA, Master Developer may at any time, and from time-to-time, choose to submit a Development Application for some or all of the Project under the County's Future Laws in effect at the time of the Development Application so long as Master Developer is not in current breach of this Agreement. Any Development Application filed for consideration under the County's Future Laws shall be governed by all portions of the County's Future Laws related to the Development Application. The election by Master Developer at any time to submit a Development Application under the County's Future Laws shall not be construed to prevent Master Developer from applying for other Development Applications on the County's Vested Laws. Subdevelopers may not submit a Development Application under the County's Future Laws without the consent of the Master Developer.

7. Public Infrastructure.

- 7.1. **Construction by Master Developer.** Master Developer shall have the right and the obligation to construct or cause to be constructed and installed, all Public Infrastructure reasonably and lawfully required as a condition of approval of the Development Application.
 - 7.1.1. Security for Public Infrastructure. If, and to the extent required by the County's Vested Laws, unless otherwise provided by CLUDMA, security for any Public Infrastructure is required by the County it shall be provided in a form acceptable to the County (which may include security based on real property) as specified in the County's Vested Laws. Partial releases of any such required security shall be made as work progresses based on CLUDMA and the County Vested Laws.
 - 7.1.2. **Bonding for Landscaping.** Security for the completion of those items of landscaping that are weather or water dependent shall be provided as required by the County's Vested Laws in conformance with CLUDMA.
- 7.2. **Dedication of Public Improvements.** All of the infrastructure and improvements dedicated to the County pursuant hereto shall be constructed to the County's standard specifications unless otherwise agreed in this ARMDA or otherwise and shall be subject to County requirements for the payment of property taxes, inspections, and approval before acceptance by the County. The County shall accept such

dedication after payment of all taxes and fees and inspection and correction of any deficiency or failure to meet County standards.

8. <u>Upsizing/Reimbursements to Master Developer.</u>

- 8.1. "Upsizing". The County shall not require Master Developer to "upsize" any future Public Infrastructure (i.e., to construct the infrastructure to a size larger than required to service the Project) unless financial arrangements that are mutually acceptable to Master Developer and County are made to compensate Master Developer for the incremental or additive costs of such upsizing. For example, if an upsize to a water pipe size increases Master Developer's costs by 10% but adds 50% more capacity, the County shall only be responsible to compensate Master Developer for the 10% cost increase. Acceptable financial arrangements for upsizing of improvements include reimbursement agreements, payback agreements, pioneering agreements, and impact fee credits and reimbursements.
- 8.2. **Dispute Resolution**. Any dispute regarding this section shall be resolved pursuant to the Dispute Resolution Processes.

9. Parks, Trails, and Open Space.

9.1. **PTOS Plan.** All aspects of the parks, trails and open space for the Project shall be as specified in the PTOS Plan, Exhibit "C" and as follows. The percentage of RDUs proposed from the Maximum RDUs in any Development Application shall be the same percentage or no more than 15% less than the percentage of Open Space acreage from the overall proposed Open Space acreage, and the percentage of linear feet of trail from the overall proposed linear feet of trail, as provided in the PTOS Plan. For the Open Space acreage, the nearest Open Space acreage reasonably available shall be provided. For the trails, linear feet shall be added to the 10-foot wide paved trail when a proposed RDU or lot is located within 660 feet of the planned location of the 10-foot wide paved trail; otherwise linear feet shall be added to any trail as determined by Developer.

10. On-Site Processing of Natural Materials/Mass Grading.

- 10.1. **On-Site Processing.** Subject to the objective standards in the Design Standards, Master Developer shall have the right as a permitted use to use or sell the natural materials located on the Property such as sand, gravel, and rock, and may process such natural materials into construction materials such as aggregate, topsoil or concrete for use in the construction of infrastructure, homes or other buildings or improvements located in the Project and for use on other locations outside the Project within a three (3) mile radius of the Project. Master Developer shall obtain a land use permit from the County prior to extracting or processing the natural materials on the Property. If the proposed excavation for the use of the natural materials as contemplated in this section is consistent with standards specified in the Design Standards, then it shall be approved by the Administrator irrespective of whether the proposed excavation is in conjunction with a Subdivision or just the excavation by itself. The County shall issue a land use permit if the standards of this section are satisfied. Any dispute regarding this section shall be resolved pursuant to the Dispute Resolution Processes.
- 10.2. **Mass Grading.** Subject to the objective standards in the Design Standards, Master Developer shall also have the right as a permitted use to mass grade the site of the Project and grade the roads within the Project. The mass grading and road grading shall be in the approximate locations of the development and road areas of the Project as generally illustrated on the Master Plan, Exhibit "B".

11. **Default.**

- 11.1. **Notice.** If Master Developer or a Subdeveloper or the County fails to perform their respective obligations hereunder or to comply with the terms hereof, the party believing that a Default has occurred shall provide Notice to the other party. If the County believes that the Default has been committed by a Subdeveloper then the County shall also provide a courtesy copy of the Notice to Master Developer.
 - 11.2. **Contents of the Notice of Default**. The Notice of Default shall:
 - 11.2.1. **Specific Claim.** Specify the claimed event of Default;
 - 11.2.2. *Applicable Provisions.* Identify with particularity the provisions of any applicable law, rule, regulation, or provision of this ARMDA that is claimed to be in Default;
 - 11.2.3. *Materiality*. Identify why the Default is claimed to be material; and
 - 11.2.4. *Optional Cure.* If the County chooses, in its discretion, it may propose a method and time for curing the Default which shall be of no less than thirty (30) days duration.
 - 11.2.5. *Dispute Resolution*. Upon the issuance of a Notice of Default or, if the optional curing period is provided, upon failure to timely cure a claimed Default, the Parties shall engage in the Dispute Resolution Processes.
- 11.3. **Remedies.** If the Parties are not able to resolve the Default by the Dispute Resolution Processes, then the Parties may have the following remedies:
 - 11.3.1. *Law and Equity*. All rights and remedies available in law and equity including, but not limited to, injunctive relief and/or specific performance.
 - 11.3.2. **Security.** The right to draw on any security posted or provided in connection with the Project and relating to remedying of the particular Default.

11.3.3. Future Approvals.

- 11.3.3.1. <u>Essential Systems.</u> If the Default involves the construction of essential systems required for the development of the Project the County may withhold all further applications, reviews, approvals, licenses, building permits and/or other permits for development of the Project until the Default has been cured.
- 11.3.3.2. <u>Master Developer Defaults.</u> If the Default is complained to have been committed by Master Developer but is not of an essential system the County may withhold all further applications, reviews, approvals, licenses, building permits and/or other permits requested by Master Developer for development of those portions of the Project owned by Master Developer until the Default has been cured. The County may not under this

- subsection withhold any such applications, reviews, approvals, licenses, building permits and/or other permits for any Subdeveloper or assignee.
- 11.3.3.3. <u>Defaults of Subdevelopers or Assignees.</u> If the Default is complained to have been committed by a Subdeveloper or assignee but is not of an essential system the County may withhold all further applications, reviews, approvals, licenses, building permits and/or other permits requested by Subdeveloper or assignee claimed to be in Default for development of those portions of the Project owned by that Subdeveloper or assignee until the Default has been cured. The County may not under this subsection withhold any such applications, reviews, approvals, licenses, building permits and/or other permits for the Master Developer or any other Subdeveloper or assignee.
- 11.3.3.4. Reimbursement of costs. Master Developer shall pay to the County the reasonable and actual costs, if any that the County may incur in determining whether a Default is subject to the provisions this Section 11.3.3
- 11.4. **Public Meeting.** Before any remedy in Section 13.3 may be imposed by the County, the party allegedly in Default shall be afforded the right to attend a public meeting before the County Commission and address the claimed Default.
- 11.5. **Emergency Defaults.** Anything in this ARMDA notwithstanding, if the County Commission finds on the record that a default materially impairs a compelling, countervailing interest of the County and that any delays in imposing such a default would also impair a compelling, countervailing interest of the County, then the County may impose the remedies of Section 11.3 without the requirements of Sections 11.4. The County shall give Notice to the Developer and/or any applicable Subdeveloper of any public meeting at which an emergency default is to be considered and the Developer and/or any applicable Subdeveloper shall be allowed to address the County Commission at that meeting regarding the claimed emergency Default.
- 11.6. **Extended Cure Period.** If any Default cannot be reasonably cured within thirty (30) days, then such cure period shall be extended so long as the defaulting Party is pursuing a cure with reasonable diligence. The burden of proof of reasonable diligence shall be on the defaulting Party.
- 11.7. **Default of Assignee.** A default of any obligations assumed by an assignee shall not be deemed a default of Master Developer.
- 12. <u>Dispute Resolution</u>. Unless otherwise provided in the ARMDA, any Dispute shall be resolved as follows.
- 12.1. **Meet and Confer regarding Development Application Denials.** The County and Applicant shall meet within fifteen (15) business days of any Dispute to resolve the issues specified in the Dispute.

12.2. **Mediation of Disputes.**

- 12.2.1. *Issues Subject to Mediation*. Disputes that are not subject to arbitration provided in Section 12.3 shall be mediated.
- 12.2.2. *Mediation Process.* If the County and Applicant are unable to resolve a Dispute that is subject to mediation, the parties shall attempt within ten (10) business days to appoint a mutually acceptable mediator with knowledge of the legal or factual issue of the Dispute. If the Parties are unable to agree on a single acceptable mediator, they shall each within ten (10) business days, appoint their own representative. These two representatives shall, between them, choose the single mediator. Applicant shall pay the fees of the chosen mediator. The chosen mediator shall within fifteen (15) business days, review the positions of the parties regarding the Dispute and promptly attempt to mediate the Dispute between the parties. If the parties are unable to reach agreement, the mediator shall notify the parties in writing of the resolution that the mediator deems appropriate. The mediator's opinion shall not be binding on the parties.

12.3. Arbitration of Disputes.

- 12.3.1. *Issues Subject to Arbitration*. Issues regarding a Dispute that are subject to resolution by scientific or technical experts such as traffic impacts, water quality impacts, pollution impacts, etc. are subject to arbitration.
- 12.3.2. *Mediation Required Before Arbitration*. Prior to any arbitration the parties shall first attempt mediation as specified in Section 12.2.
- 12.3.3. *Arbitration Process.* If the County and Applicant are unable to resolve an issue through mediation, the parties shall attempt within ten (10) business days to appoint a mutually acceptable expert in the professional discipline(s) of the Dispute. If the parties are unable to agree on a single acceptable arbitrator, they shall each, within ten (10) business days, appoint their own individual appropriate expert. These two experts shall, between them, choose the single arbitrator. Applicant shall pay the fees of the chosen arbitrator. The chosen arbitrator shall within fifteen (15) business days, review the positions of the parties regarding the arbitration issue and render a decision. The arbitrator shall ask the prevailing party to draft a proposed order for consideration and objection by the other side. Upon adoption by the arbitrator, and consideration of such objections, the arbitrator's decision shall be final and binding upon both parties. If the arbitrator determines as a part of the decision that the County's position was not only incorrect but was also maintained unreasonably and not in good faith, then the arbitrator may order the County to pay the arbitrator's fees.
- 12.4. **District Court.** If the Dispute is not subject to arbitration then, after exhausting the Meet and Confer and Mediation processes above the Parties may seek relief in the Second District Court.
 - 13. Notices. All notices required or permitted under this Amended Development Agreement

shall, in addition to other means of transmission, be given in writing by certified mail and regular mail to the following address:

To Master Developer: EAGLE CREST, LLC

Attn: Mr. John Lewis

3718 North Wolf Creek Drive

Eden, Utah 84310 jlewis@evoutah.com

With a Copy to: Bruce R. Baird, Esq.

Bruce R. Baird PLLC

2150 South 1300 East, Fifth Floor Salt Lake County, UT 84106 bbaird@difficultdirt.com

To County: Weber County

Attn: Commission Chair 2380 Washington Blvd Ogden, UT 84401

With a Copy to: Weber County

Attn: Deputy County Attorney

2380 Washington Blvd Ogden, UT 84401 Chris Crockett

- 13.1. **Effectiveness of Notice.** Except as otherwise provided in this ARMDA, each Notice shall be effective and shall be deemed delivered on the earlier of:
 - 13.1.1. *Hand Delivery.* The day it is delivered personally or by courier service.
 - 13.1.2. *Electronic Delivery*. Its actual receipt if delivered electronically by email provided that a copy of the email is printed out in physical form and mailed or personally delivered as set forth herein on the same day and the sending party has an electronic receipt of the delivery of the Notice. If the copy is not sent on the same day, then notice shall be deemed effective the date that the mailing or personal delivery occurs.
 - 13.1.3. *Mailing*. On the day the Notice is postmarked for mailing, postage prepaid, by First Class or Certified United States Mail and actually deposited in or delivered to the United States Mail. Any party may change its address for Notice under this ARMDA by giving written Notice to the other party in accordance with the provisions of this Section.

14. Administrative Modifications.

14.1. **Allowable Administrative Applications:** The following modifications to the applicability of this ARMDA may be considered and approved by the Administrator.

- 14.1.1. *Infrastructure*. Modification of the location and/or sizing of the infrastructure for the Project that does not materially change the functionality of the infrastructure.
- 14.1.2. *Minor Amendment*. Any other modification deemed to be a minor routine and uncontested modification by the Administrator. An allowable minor modification shall NOT include changes in uses, minimum size of lots, or Maximum RDUs.
- 14.2. **Application to Administrator.** Applications for Administrative Modifications may only be requested by Master Developer and shall be filed with the Administrator.
- 14.3. Administrator's Review of Administrative Modification. The Administrator shall consider and decide upon the Administrative Modification within a reasonable time not to exceed forty-five (45) days from the date of submission of a complete application for an Administrative Modification. If the Administrator approves the Administrative Modification, the Administrator shall record notice of such approval against the applicable portion of the Property in the official County records.
 - 14.3.1. *Referral as Amendment.* The Administrator may determine that any proposed Administrative Modification should be processed as an Amendment pursuant to Section 15.
- 14.4. **Appeal of Administrator's Denial of Administrative Modification.** If the Administrator denies any proposed Administrative Modification, the Applicant may process the proposed Administrative Modification as a Modification Application.
- 15. <u>Amendment</u>. Except for Administrative Modifications, any future amendments to this ARMDA shall be considered as Modification Applications subject to the following processes.
- 15.1. **Who May Submit Modification Applications.** Only the County and Master Developer or an assignee that succeeds to all of the rights and obligations of the Master Developer under this ARMDA (and not including a Subdeveloper) may submit a Modification Application.
 - 15.2. **Modification Application Contents.** Modification Applications shall:
 - 15.2.1. *Identification of Property.* Identify the property or properties affected by the Modification Application.
 - 15.2.2. **Description of Effect.** Describe the effect of the Modification Application on the affected portions of the Project.
 - 15.2.3. *Identification of Non-County Agencies*. Identify any Non-County agencies potentially having jurisdiction over the Modification Application.
 - 15.2.4. *Map.* Provide a map of any affected property and all property within three hundred feet (300') showing the present or Intended Uses of all such properties.
 - 15.2.5. *Proposed Text*. Show the proposed changes to the text of this MDA using a redline format that allows for easy identification of the proposed text.

- 15.3. **Fee.** Modification Applications shall be accompanied by a fee as adopted by the County and as amended from time to time.
- 15.4. **County Cooperation in Processing Modification Applications.** The County shall cooperate reasonably in promptly and fairly processing Modification Applications.

15.5. Planning Commission Review of Modification Applications.

- 15.5.1. **Review.** All aspects of a Modification Application required by law to be reviewed by the Planning Commission shall be considered by the Planning Commission as soon as reasonably possible in accordance with the County's Vested Laws in light of the nature and/or complexity of the Modification Application and based on the ongoing workload of the applicable reviewers.
- 15.5.2. **Recommendation.** The Planning Commission's vote on the Modification Application shall be only a recommendation and shall not have any binding or evidentiary effect on the consideration of the Modification Application by the Commission.
- 15.6. **Commission Review of Modification Application.** After the Planning Commission, if required by law, has made or been deemed to have made its recommendation for the Modification Application, the Commission shall consider the Modification Application.
- 15.7. **Commission's Objections to Modification Applications.** If the Commission objects to the Modification Application, the Commission shall provide a written determination advising the Applicant of the reasons for denial, including specifying the reasons the County believes that the Modification Application is not consistent with the intent of this ARMDA and/or the County's Vested Laws (or, only to the extent permissible under this ARMDA, the County's Future Laws).
- 16. **Estoppel Certificate.** If Master Developer or a Subdeveloper is not, in fact, in default then, upon twenty (20) days prior written request by Master Developer or a Subdeveloper, the County will execute an estoppel certificate to any third party certifying that Master Developer or a Subdeveloper, as the case may be, at that time is not in default of the terms of this Agreement.
- 17. <u>Attorney's Fees.</u> In addition to any other relief, the prevailing Party in any action, whether at law, in equity or by arbitration, to enforce any provision of this ARMDA shall be entitled to its costs of action including a reasonable attorneys' fee. This shall not apply to mediation in accordance with Section 14.2.
- 18. <u>Headings</u>. The captions used in this ARMDA are for convenience only and are not intended to be substantive provisions or evidence of intent.
- 19. No Third-Party Rights/No Joint Venture. This ARMDA does not create a joint venture relationship, partnership or agency relationship between the County, and Master Developer. Further, the Parties do not intend this ARMDA to create any third-party beneficiary rights. The Parties acknowledge that this ARMDA refers to a private development and that the County has no interest in, responsibility for or duty to any third parties concerning any improvements to the Property unless the County has accepted the dedication of such improvements at which time all rights and responsibilities, except for warranty bond requirements under County's Vested Laws and as allowed by State law, for the dedicated public improvement shall be the County's.

- 20. <u>Assignability</u>. The rights and responsibilities of Master Developer under this ARMDA may be assigned in whole or in part by Master Developer with the consent of the County as provided herein.
- 20.1. **Sale of Lots.** Master Developer's selling or conveying lots in any approved Subdivision or Parcels to builders, users, or Subdevelopers, shall not be deemed to be an "assignment" subject to the above-referenced approval by the County unless specifically designated as such an assignment by Master Developer.
- 20.2. **Related Entity.** Master Developer's transfer of all or any part of the Property to any entity "related" to any Master Developer (as defined by regulations of the Internal Revenue Service), Master Developer's entry into a joint venture for the development of the Project or Master Developer's pledging of part or all of the Project as security for financing shall also not be deemed to be an "assignment" subject to the above-referenced approval by the County unless specifically designated as such an assignment by Master Developer. Master Developer shall give the County Notice of any event specified in this sub-section within ten (10) days after the event has occurred. Such Notice shall include providing the County with all necessary contact information for the newly responsible party.
- 20.3. **Notice.** Master Developer shall give Notice to the County of any proposed assignment and provide such information regarding the proposed assignee that the County may reasonably request in making the evaluation permitted under this Section. Such Notice shall include providing the County with all necessary contact information for the proposed assignee.
- 20.4. **Time for Objection.** Unless the County objects in writing within ten (10) business days of notice, the County shall be deemed to have approved of and consented to the assignment.
- 20.5. **Partial Assignment.** If any proposed assignment is for less than all of Master Developer's rights and responsibilities, then the assignee shall be responsible for the performance of each of the obligations contained in this ARMDA to which the assignee succeeds. Upon any such approved partial assignment, Master Developer shall be released from any future obligations as to those obligations which are assigned but shall remain responsible for the performance of any obligations that were not assigned.
- 20.6. **County Objection.** The County may withhold its consent only: if the County is not reasonably satisfied of the assignee's financial ability to perform the obligations of Master Developer proposed to be assigned; there is an existing breach of a development obligation owed to the County by the proposed assignee or related entity that has not either been cured or in the process of being cured in a manner acceptable to the County; the County may also deny any proposed assignment if the proposed assignee has a documented record of failing to perform on any other development projects in the County or elsewhere; or, if the provisions of Section 20.9 have not been complied with.
- 20.7. **Dispute Resolution.** Any dispute regarding this section shall be resolved pursuant to the Dispute Resolution Processes.
- 20.8. **Assignees Bound by ARMDA.** Any assignee shall consent in writing to be bound by the assigned terms and conditions of this ARMDA as a condition precedent to the effectiveness of the assignment.
- 20.9. **Recorded Notice.** An instrument shall be recorded specifying the material details of any assignment such as the number of acres, number of units, allocation of costs and responsibilities for any elements of the Project such as roads, parks, trails and open space, and any other material information regarding what rights and/or obligations are being assigned. The recorded instrument shall be signed by

Master Developer and the assignee. The County shall also sign acknowledging that it has notice of the assignment and that the recorded instrument complies with this subsection.

- 21. <u>Binding Effect</u>. If Master Developer sells or conveys Parcels of lands to Subdevelopers or related parties, the lands so sold and conveyed shall bear the same rights, privileges, Intended Uses, configurations as are applicable to such Parcel and be subject to the same limitations and rights of the County as when owned by Master Developer and as set forth in this ARMDA without any required approval, review, or consent by the County except as otherwise provided herein. Except as otherwise stated in this ARMDA, such Subdevelopers and related parties shall be subject to the same obligations as Master Developer would be if the sale or conveyance had not occurred.
- 22. **No Waiver.** No waiver of any of the terms of this Agreement shall be valid unless in writing and expressly designated as such. Any forbearance or delay on the part of either party in enforcing any of its rights as set forth in this Agreement shall not be construed as a waiver of such right for such occurrence or any other occurrence. Any waiver by either party of any breach of any kind or character whatsoever by the other shall not be construed as a continuing waiver of, or consent to any subsequent breach of this Agreement.
- 23. **Further Documentation.** This ARMDA is entered into by the Parties with the recognition and anticipation that subsequent agreements implementing and carrying out the provisions of this ARMDA may be necessary. The Parties shall negotiate in good faith with respect to all such future agreements.
- 24. <u>Severability</u>. If any provision of this ARMDA is held by a court of competent jurisdiction to be invalid for any reason, the Parties consider and intend that this ARMDA shall be deemed amended to the extent necessary to make it consistent with such decision and the balance of this ARMDA shall remain in full force and affect.
- 25. <u>Force Majeure</u>. Any prevention, delay or stoppage of the performance of any obligation under this Agreement which is due to strikes, labor disputes, inability to obtain labor, materials, equipment or reasonable substitutes therefor; acts of nature, governmental restrictions, regulations or controls, judicial orders, enemy or hostile government actions, wars, civil commotions, fires or other casualties or other causes beyond the reasonable control of the Party obligated to perform hereunder shall excuse performance of the obligation by that Party for a period equal to the duration of that prevention, delay or stoppage.
- 26. <u>Time is of the Essence</u>. Time is of the essence to this ARMDA, and every right or responsibility shall be performed within the times specified.
- 27. <u>Appointment of Representatives</u>. To further the commitment of the parties to cooperate in the implementation of this ARMDA, the County and Master Developer each shall designate and appoint a representative to act as a liaison between the County and its various departments and Master Developer. The initial representative for the County shall be the Planning Division Director. The initial representative for Master Developer shall be Lewis Homes, Inc. The Parties may change their designated representatives by Notice. The representatives shall be available at all reasonable times to discuss and review the performance of the Parties to this ARMDA and the development of the Project.
- 28. **Rights of Access.** The County Engineer and other representatives of the County shall have a reasonable right of access to the Property, and all areas of development or construction done pursuant to this ARMDA during development and construction, to inspect or observe the work on the improvements and to make such inspections and tests as are allowed or required under the County regulations.

- 29. <u>Mutual Drafting</u>. Each party has participated in negotiating and drafting this ARMDA and therefore no provision of this ARMDA shall be construed for or against either party based on which party drafted any particular portion of this ARMDA.
- 30. <u>Applicable Law.</u> This ARMDA is entered into in Weber County in the State of Utah and shall be construed in accordance with the laws of the State of Utah irrespective of Utah's choice of law rules.
- 31. **Venue.** Any action to enforce this ARMDA shall be brought only in the Second District Court for the State of Utah, Utah County.
- 32. **Entire Agreement.** This ARMDA, and all Exhibits thereto, is the entire agreement between the Parties and may not be amended or modified except either as provided herein or by a subsequent written amendment signed by all Parties.
- 33. <u>Conflicts.</u> The County's Vested Laws shall apply to each Development Application except as the County's Vested Laws are expressly modified by this ARMDA (including any written provision in all exhibits thereto). For any conflict between Exhibits B E and this ARMDA, this ARMDA shall prevail. For any conflict between Exhibits B E and each other, the most restrictive for Master Developer shall apply. The Parties agree that the graphic depiction of the Project provided in Exhibits B, C and F are conceptual in nature designed to illustrate the general layout and configuration of the Project's streets, clusters of lots, trails, open spaces, and other amenities to which Master Developer shall be entitled. By nature of being conceptual, these exhibits may not show all specifics necessary for the Project to comply with all County's Vested Laws, which shall not be interpreted to be an exception to County's Vested Laws.
- 34. **Recordation and Running with the Land.** This ARMDA shall be recorded in the chain of title for the Property. This ARMDA shall be deemed to run with the land.
- 35. **Enforcement.** The Parties agree that a violation of this agreement constitutes a violation of the County's Vested Laws and the County shall have all enforcement remedies therein at its disposal; and that a violation of the County's Vested Laws constitutes a violation of this agreement and the County shall have all enforcement remedies herein at its disposal.
- 36. <u>Authority</u>. The Parties to this ARMDA each warrant that they have all of the necessary authority to execute this ARMDA. Specifically, on behalf of the County, the signature of the Commission Chair of the County is affixed to this ARMDA lawfully binding the County pursuant to Ordinance No. _____ adopted by the County Commission on June ___, 2025.

IN WITNESS WHEREOF, the parties hereto have executed this Agreement by and through their respective, duly authorized representatives as of June , 2025.

TABLE OF EXHIBITS

Exhibit "A"	Legal Description of the Property
Exhibit "B"	Master Plan
Exhibit "C"	PTOS Plan
Exhibit "D"	Technical Standards
Exhibit "E"	Design Standards
Exhibit "F"	Fairways Drive Improvements
Exhibit "G"	Zoning Map
Exhibit "H"	County's Vested Laws

[signatures on following pages]

COUNTY
Weber COUNTY
, Commission Chair
ATTEST
, County Clerk/Auditor
Office of the County Attorney Approved as to form and legality
COUNTY ACKNOWLEDGMENT
STATE OF UTAH)
COUNTY OF WEBER)
On the day of June, 2025, personally appeared before me Sharon Bolos duly sworn, did say that he is the Chairman of the County Commission of Weber County, a political subdivision of the State of Utah and that the foregoing instrument was duly authorized by the County pursuant to an Ordinance adopted at a lawful meeting of the County Commission.
NOTARY PUBLIC

MASTER DEVELOPER

EAGLE CREST, LLC A Utah limited liability comp	anv
A Ctan innice hability comp	any
, Manager	
<u>M</u> A	ASTER DEVELOPER ACKNOWLEDGMENT
STATE OF UTAH)
COUNTY OF WEBER	:ss)
that he is the Manager of Ea	June, 2025, personally appeared before me duly sworn, did say agle Crest, LLC, a Utah limited liability company and that the foregoing zed by the company at a lawful meeting held by authority of its operating all of said company.
	NOTARY PUBLIC

EXHIBIT "A"

Legal Description of the Property

A PART OF THE SOUTHEAST QUARTER OF SECTION 16, AND THE NORTHEAST QUARTER OF SECTION 22, TOWNSHIP 7 NORTH, RANGE 1 EAST, OF THE SALT LAKE BASE AND MERIDIAN. BEGINNING AT A POINT ON THE EAST LINE OF SAID NORTHEAST QUARTER BEING LOCATED SOUTH 00°21'24" WEST 315.21 FEET FROM THE NORTHEAST CORNER OF SAID NORTHEAST QUARTER RUNNING THENCE ALONG SAID EAST LINE SOUTH 00°21'24" WEST 168.40 FEET TO THE NORTH RIGHT-OF-WAY LINE OF FAIRWAYS DRIVE; THENCE ALONG SAID NORTH RIGHT-OF-WAY LINE THE FOLLOWING SEVEN (7) COURSES: (1) ALONG THE ARC OF A 780.00 FOOT RADIUS CURVE TO THE LEFT 48.70 FEET, HAVING A CENTRAL ANGLE OF 03°34'39", CHORD BEARS SOUTH 59°34'58" WEST 48.69 FEET; (2) ALONG THE ARC OF A 360.00 FOOT RADIUS CURVE TO THE RIGHT 201.43 FEET, HAVING A CENTRAL ANGLE OF 32°03'31", CHORD BEARS SOUTH 73°49'23" WEST 198.81 FEET; (3) SOUTH 89°51'49" WEST 266.68 FEET; (4) ALONG THE ARC OF A 340.00 FOOT RADIUS CURVE TO THE LEFT 372.33 FEET, HAVING A CENTRAL ANGLE OF 62°44'38", CHORD BEARS SOUTH 58°28'50" WEST 354.00 FEET; (5) SOUTH 27°06'31" WEST 414.10 FEET; (6) ALONG THE ARC OF A 510.00 FOOT RADIUS CURVE TO THE RIGHT 664.22 FEET, HAVING A CENTRAL ANGLE OF 74°37'16", CHORD BEARS SOUTH 64°25'09" WEST 618.26 FEET; (7) NORTH 78°16'13" WEST 323.65 FEET; THENCE SOUTH 89°22'31" EAST 542.89 FEET; THENCE NORTH 00°20'40" EAST 1337.74 FEET; THENCE NORTH 00°20'47" EAST 107.20 FEET; THENCE SOUTH 89°27'29" EAST 850.31 FEET; THENCE SOUTH 05°50'25" WEST 12.30 FEET; THENCE SOUTH 23°24'29" EAST 284.74 FEET; THENCE SOUTH 61°48'17" EAST 323.90 FEET; THENCE SOUTH 89°39'26" EAST 66.51 FEET TO THE POINT OF BEGINNING. CONTAINING 25.058 ACRES.

ALSO:

A PART OF THE NORTHEAST QUARTER OF SECTION 22 TOWNSHIP 7 NORTH RANGE 1 EAST OF THE SALT LAKE BASE AND MERIDIAN. BEGINNING AT THE INTERSECTION OF THE SOUTH RIGHT-OF-WAY LINE OF FAIRWAYS DRIVE AND THE WEST LINE OF EDEN ESCAPE PLAT A BEING LOCATED SOUTH 00°20'04" WEST 576.58 FEET FROM THE NORTHEAST CORNER OF SAID SECTION 22: RUNNING THENCE ALONG THE WEST LINE OF SAID EDEN ESCAPES AND ITS EXTENSION SOUTH 00°20'45" WEST 1541.28 FEET; THENCE NORTH 89°38'30" WEST 739.99 FEET TO THE BOUNDARY LINE OF THE EAGLE RIDGE CLUSTER SUBDIVISION; THENCE ALONG THE BOUNDARY OF SAID EAGLE RIDGE CLUSTER SUBDIVISION THE FOLLOWING SIX (6) COURSES: (1) NORTH 32°26'24" WEST 185.79 FEET; (2) SOUTH 57°36'03" WEST 157.69 FEET; (3) ALONG THE ARC OF A 330.00 FOOT RADIUS CURVE TO THE LEFT 183.98 FEET, HAVING A CENTRAL ANGLE OF 31°54'53", CHORD BEARS NORTH 50°47'05" WEST 181.61 FEET; (4) NORTH 66°44'58" WEST 112.60 FEET; (5) ALONG THE ARC OF A 330.00 FOOT RADIUS CURVE TO THE LEFT 59.57 FEET, HAVING A CENTRAL ANGLE OF 10°20'36", CHORD BEARS NORTH 71°55'16" WEST 59.49 FEET; (6) NORTH 15°23'05" EAST 203.17 FEET; THENCE NORTH 15°21'56" WEST 220.64 FEET TO SAID SOUTH RIGHT-OF-WAY LINE; THENCE ALONG SAID SOUTH RIGHT-OF-WAY LINE THE FOLLOWING FIVE (5) COURSES: (1) ALONG THE ARC OF A 590.00 FOOT RADIUS CURVE TO THE LEFT 489.40 FEET, HAVING A CENTRAL ANGLE OF 47°31'33", CHORD BEARS NORTH 50°52'18" EAST 475.49 FEET; (2) NORTH 27°06'31" EAST 414.10 FEET; (3) ALONG THE ARC OF A 260.00 FOOT RADIUS CURVE TO THE RIGHT 284.72 FEET, HAVING A CENTRAL ANGLE OF 62°44'38", CHORD BEARS NORTH

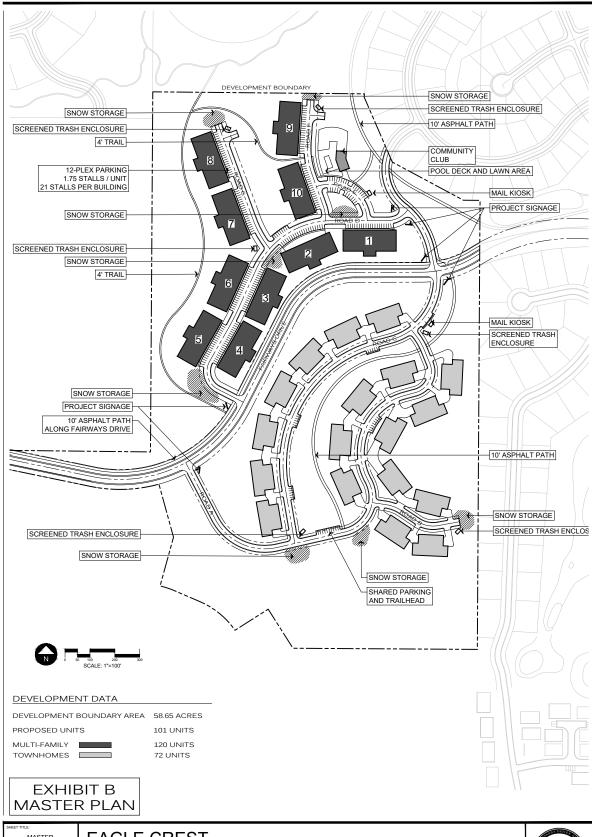
58°28'50" EAST 270.71 FEET; (4) NORTH 89°51'09" EAST 266.68 FEET; (5) ALONG THE ARC OF A 440.00 FOOT RADIUS CURVE TO THE LEFT 245.01 FEET, HAVING A CENTRAL ANGLE OF 31°54'18", CHORD BEARS NORTH 73°54'00" EAST 241.86 FEET TO THE POINT OF BEGINNING. CONTAINING 33.654 ACRES.

LESS AND EXCEPTING:

THAT PORTION OF THE NORTHEAST QUARTER OF SECTION 21, TOWNSHIP7 NORTH, RANGE 1 EAST, SALT LAKE BASE & MERIDIAN, LOCATED IN THE COUNTY OF WEBER, STATE OF UTAH, DESCRIBED AS FOLLOWS:COMMENCING AT THE NORTHEAST CORNER OF SAID SECTION 21, THENCE SOUTH 00D20'47" WEST 2067.06 FEET ALONG THE EASTERLY LINE OFSAID SECTION 21, THENCE SOUTH 90D00'00" WEST 640.98 FEET TO THE POINT OF BEGINNING, THENCE SOUTH 54D32'05" WEST 44.00FEET, THENCE NORTH 35D27'55" WEST 64.00 FEET, THENCE NORTH54D32'05" EAST 44.00 FEET, THENCE SOUTH 35D27'55" EAST 64.00FEET. CONT. 2,816 SQ.FT.

EXHIBIT "B"

Master Plan



BHETTITLE

MASTER PLAN

BHET MARIER

EX. B

WEBER COUNTY, UTAH

EXHIBIT "C" PTOS Plan

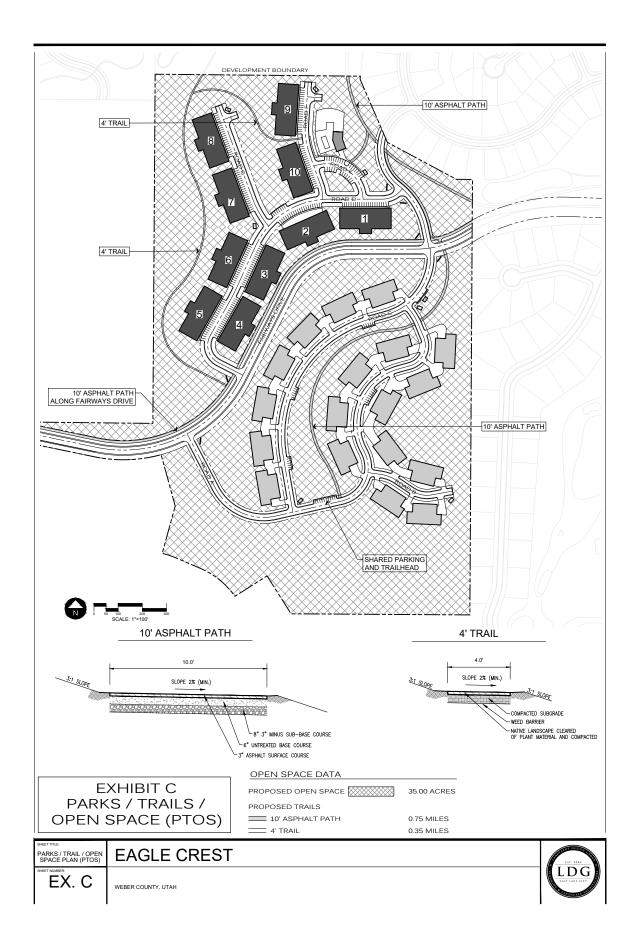
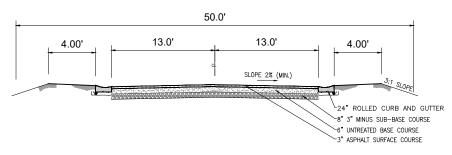


EXHIBIT "D"

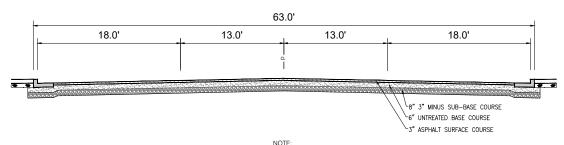
Technical Standards



 ${\tt NOTE:}$ ALL DEPTH STANDARDS ARE MINIMUM AND MORE CAN BE REQUIRED BASED ON GEOTECHNICAL REPORT

50' ROW - TYPICAL PRIVATE ROADWAY

NOT TO SCALE



 ${\sf NOTE:}$ ALL DEPTH STANDARDS ARE MINIMUM AND MORE CAN BE REQUIRED BASED ON GEOTECHNICAL REPORT

63' ROW - TYPICAL PRIVATE ROADWAY

NOT TO SCALE

ROAD PROFILES

NOT TO SCALE

EXHIBIT D TECHNICAL STANDARDS

SHEET TITLE: TECHNICAL STANDARDS	EAGLE CREST	15T. 2006
EX. D	WEBER COUNTY, UTAH	LDG SAIT LAKE CITY

EXHIBIT "E"

Design Standards

Intended Uses Table

The following table displays the uses permitted, conditionally permitted, or not permitted in the Project. The letter "P" indicates a permitted use. The letter "C" indicates a use that requires a conditional use permit, as governed by Title 108, Chapter 4. The letter "N" indicates a use that is prohibited. Any use not listed is prohibited. A use listed is a main use, unless listed in the "accessory uses" part of the table. Codes listed in the Special Provisions column reference County's Vested Laws. The "Townhomes" section applies to land uses within the area depicted on the Master Plan for Townhomes, and the "Multifamily" section applies to the land uses within the area depicted on the Master for Multifamily Dwellings.

Uses		Special Provisions	
	ACCESSORY USES		
Accessory building, accessory and incidental to the use of a main building.	P		
Accessory dwelling unit.	P	See Title 108, Chapter 19.	
Accessory use, accessory and incidental to the main use.	P		
Home occupation, accessory to a residential use.	P	See Title 108, Chapter 13.	
Household pets, accessory to a residential use.	P		
Parking lot, accessory to a main use allowed in the zone.	P		
Private park, playground or recreation area, accessory to residential uses in the Project.	P	May include clubhouse, pool, and related uses. No privately owned commercial park or amusement business.	
RESIDENTIAL USES			
Townhome Dwelling	P		
Multifamily Dwelling	P		
Short-term rental	N		
RECREA	TIONAL NONCOMMERCIAL	USES	
Public park, recreation grounds and associated buildings.	P	To be owned and operated by a public entity, and constructed to the standards of that entity.	
	UTILITY USES	•	
Public utility substations.	P	See Title 108, Chapter 10 and standards below.	
Water storage reservoir, when developed by a utility service provider.	P	See Title 108, Chapter 10 and standards below.	
TEMPORARY CONSTRUCTION USES			
Materials processing.	P	See standards below.	
Mass grading.	P	See standards below.	

Uses		Special Provisions
Temporary construction building.	P	The building or use shall be removed upon completion or abandonment of the construction work.

Townhomes Site Development Standards

Standards		Special Provisions
Minimum Lot Area:	NA	Individual townhomes will be subdivided with zero lot lines, i.e. the lot lines will be the outside walls and the centerline party wall of the unit.
Minimum Lot Width:	NA	
Minimum Setbacks:		
Front Yard Setback:	15 Feet	
Side Yard Separation:	8 Feet	Accessory buildings: 1 foot if located at least six feet in rear of main building.
Side Yard Setback for Corner Lot's Side Facing Street:	5 Feet	
Rear Yard Setback:	5 Feet	
Building Height:	Minimum: One Story. Maximum: 35 Feet.	
Lot Coverage:	See special provision.	At least 40 percent will be green space.

Multifamily Site Development Standards

Standards		Special Provisions
Minimum Lot Area:	NA	
Minimum Lot Width:	NA	
Minimum Setbacks:		
Front Yard Setback:	2 Feet	Measured from back of sidewalk.
Side Yard Separation:	8 Feet	Accessory buildings: 1 foot if located at least six feet in rear of main building.
Side Yard Setback for Corner Lot's Side Facing Street:	5 Feet	
Rear Yard Setback:	5 Feet	
Building Height:	Minimum: One Story. Maximum: 40 Feet.	Accessory building max: 25 feet.
Lot Coverage:	See special provision.	At least 40 percent will be green space.

Minimum Standards for Mass Grading and Materials Processing

Mass grading and materials processing are permitted uses requiring a land use permit provided compliance with the

following minimum standards and regulations. Otherwise, both shall require a conditional use permit. Violation of a land use permit issued under these provisions constitutes a violation of this agreement. "The work" as used in the following means mass grading or materials processing.

- Application Submittal Requirements:
 - o Grading and drainage plans, illustrating existing topography and the proposed pre-development rough topography using no greater than two-foot topographic contours.
 - The plan shall show the dirt and mud knock off area and vehicle wash facility, as further described below.
 - o Dust mitigation plan.
 - o Revegetation plan and financial assurance necessary to execute the revegetation plan.
 - A means of ensuring that Highway 158's pathway remains open and passable to the minimum standards of the Americans with Disabilities Act throughout the duration of the work.

Approval Standards

- No excavation, grading, or extraction shall occur below the development's intended rough grade.
- The dust mitigation plan shall be implemented. The dust mitigation shall be in accordance with best practices and, at a minimum, provide for the following:
 - Water truck or other reasonably simple means of ground-surface moistening.
 - Routine watering schedule.
 - A commitment to control airborne dust from the site immediately after gaining knowledge
 of it.
 - Ground coverings of disturbed areas or other reasonable means of keeping dust from becoming airborne.
- O There shall be a dirt and mud knock off area where vehicles will be exiting the site along with a vehicle wash facility. All vehicles must be sprayed down before entering a public ROW.
- O Applicant or operator shall take all precautions necessary to minimize dirt and mud from being tracked onto the public right-of-way. If dirt or mud is tracked onto the public right-of-way, the applicant or operator shall clean off the roadway immediately after gaining knowledge it. If this requires specialty equipment or vehicles, such as a street sweeper, applicant or operator shall have such equipment or vehicles on standby within three miles of the site to help facilitate immediate cleanup.
- O Noxious weeds shall be removed from the site prior to any significant grading work, and the site shall remain free of noxious weeds throughout the work.
- o Hours of operation shall be limited to 8AM to 6PM, Monday through Saturday.
- o A 6-foot berm shall be placed around the perimeter of the processing site.
- O All reasonable means of noise dampening shall be employed to ensure that sound levels from the work do not exceed 70 decibels when measured from within 100 feet of an adjacent dwelling. Between the hours of 11:00AM and 4:00 PM, decibels may be no more than 75 decibels.
- o Haul trucks leaving the site shall be limited to no more than seven per hour.
- O Before any processed material leaves the site, any public rights-of-way to be used for transportation shall be videoed and submitted to the County for storage. All material wear and tear that did not exist at the commencement of the work, as clearly evidenced in the video, and that is not related to other typical traffic from the area, shall be promptly repaired by Master Developer either at the conclusion of the operations, or at any time requested by the County due to excessive damage, and before any financial assurance collected for the work or for the development is released.
- The on-site processing shall be allowed for a period of up to ninety (90) days which shall be automatically extended for another 90 days if Master Developer is not in default of the MDA including these specific requirements.
- O At the completion of the work, all areas of disturbed earth that is not a part of the Project's improvements shall be hydroseeded with a native grassy seed mix covered with straw mats in accordance with best practices.

Public utility substations and water storage facilities are permitted uses requiring a land use permit and design review pursuant to County Vested Laws and provided compliance with the following minimum standards and regulations. Otherwise, both shall require a conditional use permit. Violation of a land use permit issued under these provisions constitutes a violation of this agreement.

- The use shall not reduce the overall level of service of any public street.
- Site design, site construction, and site construction staging shall be such that no impediments are created to vehicular and pedestrian traffic.
- Parking shall be provided onsite and shall be sufficiently sized to eliminate any need for offsite parking.
- All above ground utility infrastructure or components shall be located inside a fully enclosed building unless prohibited by the applicable utility.
- If not located within a fully enclosed building, above ground infrastructure shall be fully screened from view from adjacent properties and comply with the following:
 - o Plants used for screening shall be evergreen plantings of a size, shape, and spacing to provide full screening.
 - O A wall shall be tall enough to provide full screening.
 - O Any other means as long as, based on the discretion of the Planning Division Director, the means provide equal or greater screening and aesthetic qualities than those otherwise applicable.
- Ground cover shall be provided for all outside areas of the site not used for vehicle access or parking, and for areas not visually screened as provided above.
- Chainlink fencing, if used, shall be powder or vinyl coated and be either black or a muted earth-toned color that is observable from the site.

EXHIBIT "F"Fairways Drive Improvements

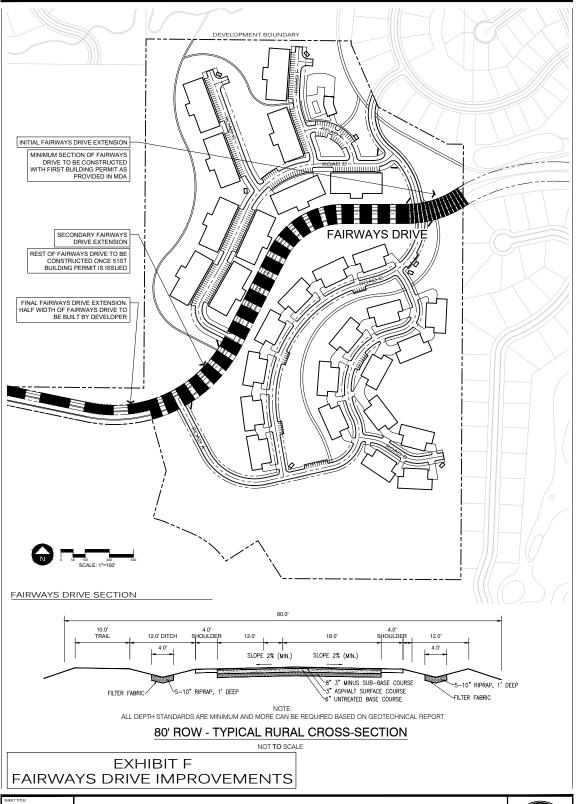




EXHIBIT "G"Zoning Map

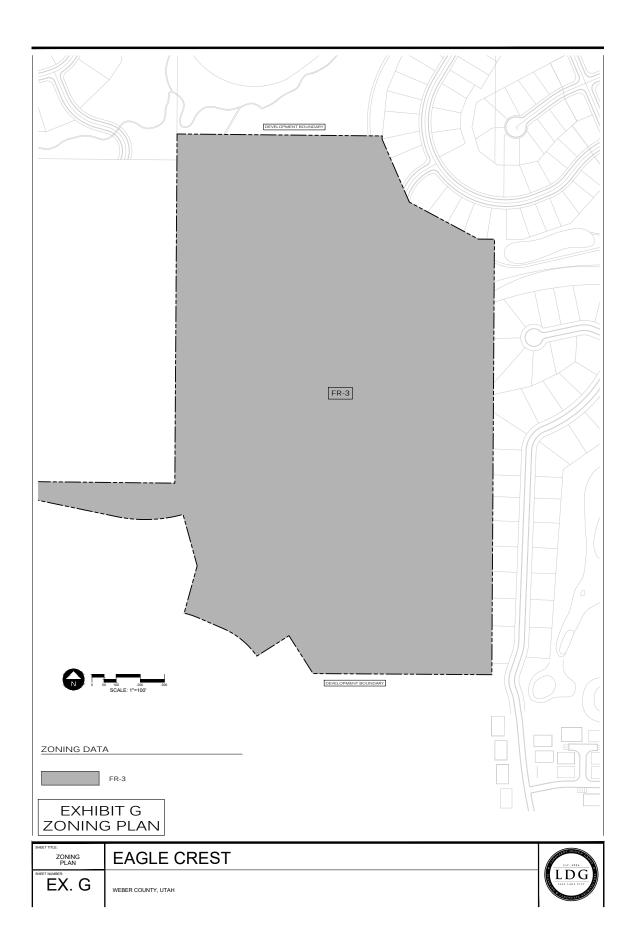


EXHIBIT "H"

County's Vested Laws





Staff Report to the Ogden Valley Planning Commission

Weber County Planning Division

Synopsis

Application Information

Application Request: File #ZDA2025-02, A public hearing and possible action for an application to amend

the development agreement for the previously approved Eagle Crest development, located at approximately 4601 East Fairways Drive. The amendments are intended to help clarify the roles and responsibilities of both the developer and the governing

body.

Agenda Date:April 29, 2025Applicant:Eagle Crest, LLCFile Number:ZDA2025-02

Frontier Project Link: https://frontier.co.weber.ut.us/p/Project/Index/21918

Property Information

Approximate Address: 4601 East Fairways Drive in the unincorporated Wolf Creek area.

Current Zone(s): RE-20, FR-3, and MPDOZ RE-20, FR-3, and MPDOZ

Adjacent Land Use

North: The Bridges Development South: Patio Springs and Eagle Ridge Subs (Res)

East: Eden Escape Sub (Residential) West: Vacant

Staff Information

Report Presenter: Charlie Ewert

cewert@webercountyutah.gov

801-399-8763

Report Reviewer: RG

Applicable Ordinances

§Title 102, Chapter 5 Rezone Procedures.

§Title 104, Chapter 27 Master Planned Development Overlay Zone.

Legislative Decisions

When the Planning Commission is acting as a recommending body to the County Commission, it is acting in a legislative capacity and has wide discretion. Examples of legislative actions are general plan, zoning map, and land use code amendments. Legislative actions require that the Planning Commission give a recommendation to the County Commission. For this circumstance, criteria for recommendations in a legislative matter require a review for compatibility with the general plan and existing ordinances.

Summary and Background

This purpose of this application is to amend an existing development agreement for the Eagle Crest development project. The Eagle Crest project consumes about 66.63 acres and is located west of the established Wolf Creek neighborhoods. The property's current zoning is not being proposed to change.

The proposed amendment will change the existing development agreement from its current format, simplify it, correct errors, and provide clearer roles and responsibilities for both the developer and the county. The process to amend a legislatively adopted development agreement is the same process used for a rezone. While no zoning is being proposed to change with this amendment, there may be references in this report to rezone process requirements.

Staff is recommending approval of the development agreement with specific considerations and recommendations.

Policy Analysis



This application is to amend the development agreement for the Eagle Crest development. The purpose for the amendment is to provide better clarity, reduce inconsistencies, correct errors, and better provide for the roles and responsibilities of both the county and the developer.

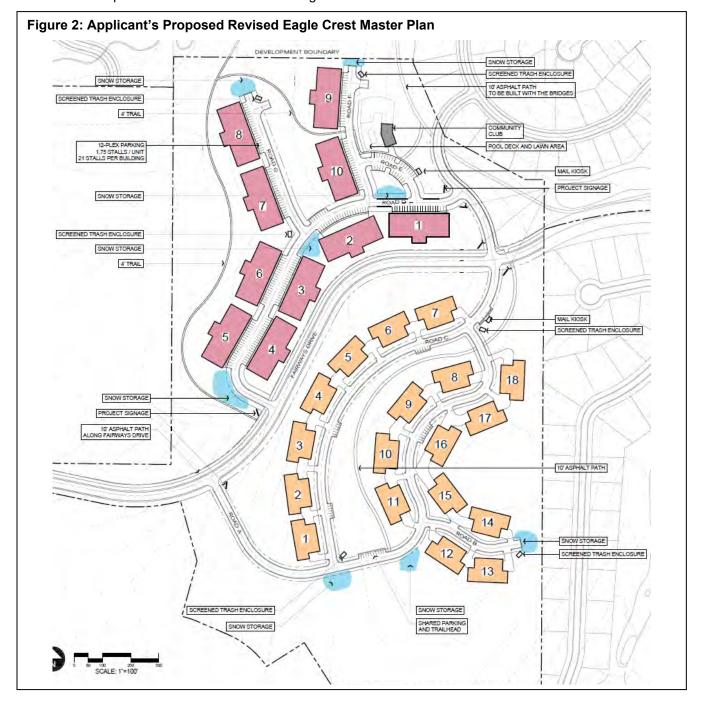
This application is being run in tandem with the applicant to amend the same existing development agreement as it pertains to Cobabe Ranch. Both with be reviewed on the same agenda, and the facts and circumstances of each are very similar. This report addresses unique considerations for Eagle Crest, but a more general analysis of the application can be reviewed in the Cobabe Ranch DA staff report.

This proposed amendment is not intended to materially change the project's previous approval except to enhance the infrastructure being offered. Figure 1 illustrates the Cobabe Ranch master plan currently in the approved agreement. Figure 2 illustrates the applicant's proposed revised version. A things to note:

The requested change does not materially affect the layout, configuration, and types/locations of lots and units.

- The original had less proposed 10 foot wide asphalt multi-use pathway. The proposed version includes:
 - The installation of a multi-use asphalt pathway along Fairway Drive;
 - An asphalt pathway connection to the Bridges Development to the north; and
 - A pathway trailhead parking area on the south side of the Project.

While staff would agree that amending the development agreement for better clarity is in the best interest of the community, staff would also assert that amending it in a way that adds this additional infrastructure makes the amendment request even more worth considering.



Noteworthy

The following are relatively minor changes being proposed by either the applicant or staff, as well as other items to note:

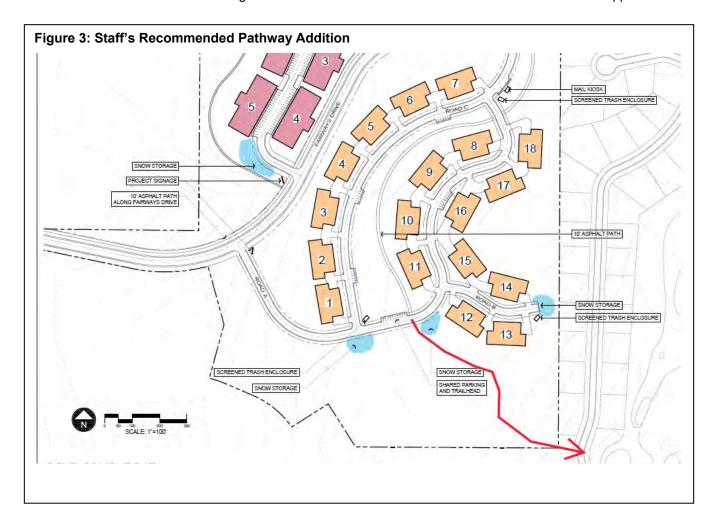
Short term rentals are not allowed.

- The applicant is requesting the right to grade the site and process materials onsite as a permitted use. The details, conditions, and circumstances in which this can occur is provided in the development agreement's Exhibit E. If the applicant desires to go beyond these standards this work will require a conditional use permit.
- The same architectural standards are proposed as were approved in the original development agreement.
- The same street and pathway standards are being proposed.

Like Cobabe, staff thinks the county should seek additional paved pathway length. For this project, the only additional paved pathway staff recommends requesting is an extension from the proposed trailhead southward to the south eastern property boundary. This extension can later help facilitate the pathway's extension through the golf course and the Wolf Creek's intended village area. Figure 3 illustrates the pathway extension.

Staff is recommending approval of the request with the additional pathway and other suggested amendments provided as redlines in the attached proposed Development Agreement.

To help ease the planning commission's review of the attached agreement, and because it is so similar to the Cobabe agreement, staff have only provided redlines that demonstrate only the differences between the two. Any redline or comment in the Cobabe agreement that is not in the attached should still be considered applicable.



Staff Recommendation

After reviewing the proposal within the intended context of the Ogden Valley General Plan, existing zoning, and existing development agreement(s), it is staff's opinion that this development agreement amendment will help advance the vision and goals of the plan. Staff is recommending approval of the development agreement amendment. This recommendation is offered with the following considerations:

1. Staff's comments, suggestion, and edits regarding the DA should be more fully addressed prior to county commission approval.

Staff's recommendation is offered with the following findings:

- 1. After the listed considerations are applied, the proposal helps advance the goals, and objectives of the Ogden Valley General Plan.
- 2. The proposed changes is not detrimental to the overall health, safety, and welfare of the community and provides for better project outcomes than.
- 3. A negotiated development agreement is the most reliable way for both the county and the applicant to realize mutual benefit.

Model Motion

The model motions herein are only intended to help the planning commissioners provide clear and decisive motions for the record. Any specifics provided here are completely optional and voluntary. Some specifics, the inclusion of which may or may not be desired by the motioner, are listed to help the planning commission recall previous points of discussion that may help formulate a clear motion. Their inclusion here, or any omission of other previous points of discussion, are not intended to be interpreted as steering the final decision.

Motion for positive recommendation as-is:

I move we forward a positive recommendation to the County Commission for File #ZDA2025-012, an application to amend the development agreement for the previously approved Eagle Crest development, located at approximately 4601 East Fairways Drive, to clarify the roles and responsibilities of both the developer and the aovernina body.

I do so in support of including the recommended additional considerations and findings in the staff report, and (if applicable) with the following additional findings:

Example findings:

- 1. After the considerations listed in this recommendation are applied through a development agreement, the proposal generally supports and is anticipated by the vision, goals, and objectives of the Ogden Valley General Plan.
- 2. The project is not detrimental to the overall health, safety, and welfare of the community and provides for better project outcomes than the alternative.
- A negotiated development agreement is the most reliable way for both the county and the applicant to realize mutual benefit.
- The changes are supported by the General Plan.
- The proposal serves as an instrument to further implement the vision, goals, and principles of the General
- The changes will enhance the general health and welfare of residents.
- add any other desired findings here

Motion for positive recommendation with changes:

I move we forward a positive recommendation to the County Commission for File #ZDA2025-02, an application to amend the development agreement for the previously approved Eagle Crest development, located at approximately 4601 East Fairways Drive, to clarify the roles and responsibilities of both the developer and the governing body.

I do so in support of including the recommended additional considerations and findings in the staff report, and (if applicable) with the following additional findings, edits, and corrections:

Example of ways to format a motion with changes:

- 1. Example: Add a requirement for roadside beautification, water wise vegetation, and street art/décor to the development agreement for the two collector streets in the development. Include decorative night sky friendly street lighting at reasonable intervals.
- 2. Example: Amend staff's consideration item # []. It should instead read: [desired edits here].
- Etc.

I do so with the following findings:

Example findings:

1. [Example: Amend staff's finding item # []. It should instead read: [desired edits here]].

- rage 0 01 120
- 2. [Example: allowing carte-blanche short-term rentals runs contrary to providing affordable long-term ownership or rental opportunities].
- 3. The proposed changes are supported by the General Plan. [Add specifics explaining how.]
- 4. The proposal serves as an instrument to further implement the vision, goals, and principles of the General Plan.
- 5. The changes will enhance the general health, safety, and welfare of residents.
- 6. Etc.

Motion to recommend denial:

I move we forward a recommendation for denial to the County Commission for File #ZDA2025-02, an application to amend the development agreement for the previously approved Eagle Crest development. I do so with the following findings:

Examples findings for denial:

- Example: The proposal is not adequately supported by the General Plan.
- Example: The proposal is not supported by the general public.
- Example: The proposal runs contrary to the health, safety, and welfare of the general public.
- Example: The area is not yet ready for the proposed changes to be implemented.
- add any other desired findings here

Exhibits

Exhibit A: Proposed Development Agreement and Exhibits.

Exhibit B: Existing Development Agreement.

Exhibit C: (Initial) Application.




TABLE OF CONTENTS

[NOTE: THIS IS NOT QUITE FINALIZED AND WILL BE RE-WORKED AFTER PLANNING COMMISSION HEARING]

RECIT.	ALS	1-	-2
. <u>Inco</u>	rporatio	n of Recitals and Exhibits / Definitions	. 2
1.1.		oration	
1.2.	Defini	tions	. 2
	1.2.1.	Administrative Modifications	. 2
	1.2.2.	Administrator	
	1.2.3.	Applicant	. 2
	1.2.4.	ARC	. 2
	1.2.5.	ARMDA	. 2
	1.2.6.	Buildout	.:
	1.2.7.	CLUDMA	
	1.2.8.	Commission	
	1.2.9.	County	. :
	1.2.10.	County Consultants	. :
	1.2.11.	County's Future Laws	.:
	1.2.12.	County's Vested Laws	.:
		Default	
		Denial/Denied	
	1.2.15.	Design Guidelines	.:
	1.2.16.	Development	.:
		Development Application	
		Development Report	

1.2.19. Dispute	4
1.2.20. Dispute Resolution Process	4
1.2.21. Exceptions from County Standards.	4
1.2.22. Exchange at Wolf Creek	
1.2.22.1.2.23.	Final Plat4
1.2.23.1.2.24.	Home Owners Association(s) (or
"HOA(s)")	4
1.2.24 .1.2.25.	Master Plan 4
1.2.25.1.2.26.	Maximum Residential Dwelling
Units ("Maximum RDU's")	5
1.2.26 <u>.</u> 1.2.27.	Notice 5
1 <u>227</u> 1228	Open Space 5
1.2.28. 1.2.29.	Master Developer 5
1.2.29. 1.2.30.	Outsourcing 5
1.2.30.1.2.31.	Outsourced Work 5
1.2.31.1.2.32.	Parcel 5
1.2.32 .1.2.33	Parks, Trails, and Open Space
	5

		<u>1.2.33.</u> 1.2.34.	Parties 5		
		1.2.34.1.2.35.	Party 5		
		1.2.35 . <u>1.2.36.</u>	Phase 5		
		1.2.36.1.2.37.	Prior Agreement 5		
		<u>1.2.37.1.2.38.</u>	Private Improvements	5	
		1.2.38.1.2.39.	Project 6		
		1.2.39. 1.2.40.	_Property 6		
		1.2.40 .1.2.41	Public Infrastructure	6	
		1.2.41 .1.2.42.	Residential Dwelling		Unit
		("RDU")	6		
		1.2.42 1.2.43.	Subdeveloper 6		
		1.2.43.1.2.44.	Subdivision 6		
		1.2.44_1.2.45.	Subdivision Application	6	
		1.2.45 .1.2.46.	System Improvements	6	
		1.2.46 .1.2.47.	Technical Guidelines	6	
		1.2.48. The Bridges			
		1.2.47.—Zoning			
		1.2.48.1.2.49.	Zoning Map 6		
2.	Effec	t Of ARMDA (Add 2.1 Conditional Use)	6		
	2.1.	Effect on Prior Agreements	6		
3.	Deve	lopment Of The Project	6		
	3.1.	Compliance with this ARMDA	6		
	3.2.	Land Uses within the Project, Configuration	6		
	3.3.	Design Standards and Technical Guidelines	7		
	3.4.	Maximum RDUs	7		
		3.4.1. Configuration of Maximum RDU's	7		
		3.4.2. Market Rate————————————————————————————————————			
		3.4.3. Acknowledgment of Transfer of RDUs	1		
	3.5.	Master Developer's Discretion			
		3.5.1 Concurrency Management of Future Development	1		
		iii			

3.6.	s. Required Process		
	3.6.1.	Approval Required Before Development11	
	3.6.2.	Building Permits11	
	3.6.3.	County and Other Governmental Agency Permits12	
	3.6.4.	Fees	
	3.6.5.	County Cooperation and Approval	
	3.6.6.	Outsourcing of Processing of Development Applications	
		3.8.6.1 County Processing	
		3.8.6.2. Timing	
		3.8.6.3. Election/Cost Estimate	
		3.8.6.4. Compliance with Applicable Codes	
		3.8.6.5. Final Payment	
		3.6.6.6. Acceptance of Outsourced Work	

	3.6.7. Acceptance of Certifications Required for Development Applications	
	3.6.8. Independent Technical Analysis for Development Applications	
	3.69. Intent of One-Time Review	
	3.6.10. County Denial of a Development Application	
	3.6.11. Dispute Resolution	
	3.6.12. County Denials of Development Applications Based on Denial from Non-County Agencies	
	3.6.13. Construction Prior to Completion of Infrastructure	
	3.6.14. Outsourcing of Inspections	
	3.6.14.1 County Processing	
	3.6.14.2. Timing	
	3.16.14.3. Election/Cost Estimate	
3.16.14.4. Compliance with Applicable Codes		
3.16.14.5. Final Payment		
	3.16.14.6. Acceptance of Outsourced Work12	
3.7.	7. Parcel Sales12	
3.8.	8. Accounting for RDUs for Developments by Master Developer	
3.9.	Development Report	
	3.9.1 Ownership	
	3.9.2 Maximum RDUs	
	3.9.3 Units Previously Platted	
	3.9.4 Ongoing Application Units	
	3.9.5 Units Proposed to be Developed	
	3.9.6 Units Transferred or Remaining	
	3.9.7 Parks, Trails, and Open Space	
	3.9.8 Material Effects	
3.10.	Accounting for RDUs and/or other types of Intended Uses for Parcels Sold to Subdevelopers	

 3.11. Phasing

 3.11.1.

 3.11.2

 3.11.3

 3.11.4

 3.12. Nightly Rental Limitations Short Term Rentals Prohibited
 12

 4. Zoning and Vested Rights
 12

 4.1. Vested Rights Granted by Approval of this ARMDA
 12

 4.2. Exceptions
 13

 4.2.1. Master Development Agreement
 13

 4.2.2. State and Federal Compliance
 13

 4.2.3. Codes
 13

 4.2.4. Taxes
 13

 4.2.5. Fees
 13

₩i

4.2.6. Compelling, Countervailing Interest	13
4.3. Reserved Legislative Powers	13
5. Term of Agreement	14
6. Application Under County's Future Laws	14
7. Public Infrastructure	14
7.1. Construction by Master Developer	14
7.1.1. Security for Public Infrastructure	14
7.1.2. Bonding for Landscaping	14
7.2. Dedication of Public Improvements	14
8. <u>Upsizing/Reimbursements To Master Developer</u>	15
8.1. Upsizing	15
8.2. Dispute Resolution	15
9. Parks, Trails, and Open Space	15
9.1. PTOS Plan—15	
10. On-Site Processing of Natural Materials/Mass C	irading
10. On Site Processing of Natural Materials/Mass C 10.19.2. On-Site Processing	rading
-	
10.19.2. On-Site Processing	Mass Grading 15
10.19.2. On-Site Processing	Mass Grading 15 Default 15
10.19.2 On-Site Processing 10.29.3 11.10 11.10.1	Mass Grading 15 Default 15
10.19.2 On-Site Processing 10.29.3 11.10.1 11.2.10.2	Mass Grading 15 Default 15 Notice 16 Contents of the Notice of Default
10.19.2 On-Site Processing 10.29.3 11.10.1 11.2.10.2 11.2.1.10.2.1	Mass Grading 15 Default 15 Notice 16 Contents of the Notice of Default 16 Specific Claim 16
10.19.2 On-Site Processing 10.29.3 11.10 11.1.10.1 11.2.10.2.1 11.2.2.10.2.2	Mass Grading 15 Default 15 Notice 16 Contents of the Notice of Default 16 Specific Claim 16 Applicable Provisions 16
10.19.2 On-Site Processing 10.29.3 11.10.1 11.2.10.2 11.2.1.10.2.1	Mass Grading 15 Default 15 Notice 16 Contents of the Notice of Default 16 Specific Claim 16 Applicable Provisions 16
10.19.2 On-Site Processing 10.29.3 11.10 11.1.10.1 11.2.10.2.1 11.2.2.10.2.2	Mass Grading 15 Default 15 Notice 16 Contents of the Notice of Default 16 Specific Claim 16 Applicable Provisions 16 Materiality 16
10.19.2 On-Site Processing 10.29.3 11.10 11.11.10.1 11.21.10.2.1 11.22.10.2.2 11.23.10.2.3 11.24.10.2.4 11.25.10.2.5	Mass Grading 15 Default 15 Notice 16 Contents of the Notice of Default 16 Specific Claim 16 Applicable Provisions 16 Materiality 16 Optional Cure 16 Dispute Resolution 16
10.19.2 On-Site Processing 10.29.3 11.10 11.11.10.1 11.2.10.2.1 11.2.2.10.2.2 11.2.3.10.2.3 11.2.4.10.2.4	Mass Grading 15 Default 15 Notice 16 Contents of the Notice of Default 16 Specific Claim 16 Applicable Provisions 16 Materiality 16 Optional Cure 16 Dispute Resolution 16
10.19.2 On-Site Processing 10.29.3 11.10 11.11.10.1 11.21.10.2.1 11.22.10.2.2 11.23.10.2.3 11.24.10.2.4 11.25.10.2.5	Mass Grading 15 Default 15 Notice 16 Contents of the Notice of Default 16 Specific Claim 16 Applicable Provisions 16 Materiality 16 Optional Cure 16 Dispute Resolution 16 Remedies 16
10.19.2 On-Site Processing 10.29.3 11.10 11.1.10.1 11.2.10.2 11.2.1.10.2 11.2.2.10.2.2 11.2.3.10.2.3 11.2.4.10.2.4 11.2.5.10.2.5 11.3.10.3	Mass Grading 15 Default 15 Notice 16 Contents of the Notice of Default

11.4 .10.4.	Public Meeting 16
11.5. 10.5.	Emergency Defaults 16
11.6 .10.6	Extended Cure Period 17
11.7. 10.7.	Default of Assignee 17
12-11	Dispute Resolution 17
12.1 .]],],	Meet and Confer regarding
Development Application Denials	
12.2 .11.2	Mediation of Disputes 17
1221 .][2]	· ·
12.2.2 11.2.2	Mediation Process17
12.3 .11.3.	
12.3.1 .11.3.1	
12.3.2.11.3.2	
1233,1133	Arbitration Process 17
124.114.	District Court 18
13 .12	Notices 18
13.1. 12.1.	Effectiveness of Notice 18
13.1.1 ,12.1.1.	Hand Delivery 18
13.1.2 ,12.1.2	Electronic Delivery 18
13.1.3 , <u>12.1.3.</u>	Mailing 19
14.[3	
14.1 .13.1	Allowable Administrative
Applications	
14.1.1 .13.1.1.	Infrastructure 19
14.1.2.13.1.2.	Minor Amendment19
142 [32	
Administrative Modification	

14.3.1.13.3.1	Referral as Amendment 19
14.4.13.4.	Appeal of Administrator's Denial
of Administrative Modification	19
15 .[4	Amendment 19
15.1. [4,1	Who May Submit Modification
Applications	19
15.2]4.2	
	19
15.2.1. 14.2.1.	Identification of Property 20
15.2.2 .14.2.2	Description of Effect 20
15.23 ,1423.	Identification of Non-County
Agencies	20
15.2.4 .14.2.4.	Map 20
15.3 .14.3.	Fee 20
15.4. 14.4.	County Cooperation in Processing
Modification Applications	20
15.5 _. 14.5	
Modification Applications	20
15.5.1. 14.5.1.	Review 20
<u>15.5.2</u> .14.5.2	Recommendation 20
15.6 .14.6.	Commission Review of
Modification Application	
15.7. 14.7.	
Modification Applications	20
15.8 .14.8.	Disputes 20
16. 15.	Estoppel Certificate 20
17 .16.	Attorney's Fees 21
18.17.	Headings 21
19.18	
Venture	<u> </u>
20.19.	Assignability 21
20.1. 19.1	Sale of Lots 21
20.1 19.1 20.2 19.2	

20.5 .19.5.	Partial Assignment 21
20.6 .19.6.	County Objection 21
20.7 . <u>1</u> 9.7.	Dispute Resolution 22
20.8 .19.8.	
2 1. 20.	Binding Effect 22
22221	No Waiver 22
23 , <u>??</u>	Further Documentation 22
24. 23.	Severability 22
25. 24.	Force Majeure 22
26 .25.	Time Is Of The Essence 22
27. 26.	
28 ,27.	Rights Of Access 22
29 ,28	Mutual Drafting 23
30 .29.	Applicable Law 23
3H,30.	<u>Venue</u> 23
32 31.	Entire Agreement 23
33. 32.	Conflicts 23
34. 33.	Recordation and Running With The
<u>Land</u>	23
35,34. Enforcement	
36. 35.	Authority 23
TABLE OF EXHIBITS	24
SIGNATURES	25-26

Жi

18

AMENDED AND RESTATED MASTER DEVELOPMENT AGREEMENT FOR

COBABE RANCH EAGLE CREST MASTER PLANNED COMMUNITY

This AMENDED AND RESTATED MASTER DEVELOPMENT AGREEMENT is made and entered as of the _day of May, 2025, by and between Weber County, a political subdivision of the State of Utah; and the Cobabe RanchEagle Crest, LLC, a Utah limited liability company.

RECITALS

- A. The capitalized terms used in these Recitals are defined in Section 1.2, below.
- B. Master Developer owns and is developing the Property.
- C. The County and Master Developer have entered into the Prior Agreements governing the development of the Property.
- D. Other aspects of the Prior Agreements have been either performed, modified, or rendered irrelevant based on the occurrence of various actions and events.
- E. Master Developer and the County desire that the Property be developed in a unified and consistent fashion pursuant to the Master Plan that is adopted and incorporated into this ARMDA.
 - F. Development of the Property will include the Intended Uses as defined in this ARMDA.
- G. Development of the Project as a master planned community pursuant to this ARMDA is acknowledged by the parties to be consistent with CLUDMA and to operate for the benefit of the County, Master Developer, and the general public.
- H. The County Commission has reviewed this ARMDA and determined that it is consistent with CLUDMA.
- I. The Parties acknowledge that development of the Property pursuant to this ARMDA will result in significant planning and economic benefits to the County and its residents by, among other things, requiring orderly development of the Property as a master planned community and increasing property tax and other revenues to the County based on improvements to be constructed on the Property.
- J. Development of the Property pursuant to this ARMDA will also result in significant benefits to Master Developer, by providing assurances to Master Developer that they will have the ability to develop the Property in accordance with this ARMDA.
 - K. Master Developer and the County have cooperated in the preparation of this ARMDA.
- L. The Parties desire to enter into this ARMDA to specify the rights and responsibilities of Master Developer to develop the Property as expressed in this ARMDA and the rights and responsibilities of the County to allow and regulate such development pursuant to the requirements of this ARMDA.
- M. The Parties understand and intend that this ARMDA is a "development agreement" within the meaning of, and entered into pursuant to the terms of, <u>Utah Code Ann.</u> §§ 17-27a-102 and 528 (2024).
 - N. This ARMDA and all of its associated "legislative", "broad, competing policy-considerations" and "generally applicable" decisions regarding the development of the Project as those terms are discussed in *Baker v Carlson*, 2018 UT 59 was considered by the Planning Commission on May
- N. _____, 2025 pursuant to <u>Utah Code Ann.</u> § 17-27a-528(2)(a)(iii) (2024), in making a recommendation to the County Commission.
 - O. The County believes that this ARMDA and the Zoning of the Property constitute the completion of the

"legislative", "broad, competing policy-considerations" and "generally applicable" decisions by the County Commission regarding the development of the Project as those terms are discussed in *Baker v Carlson*, 2018 UT 59.

- P. The County intends that the implementation of those "legislative", "broad, competing policy-considerations" and "generally applicable" decisions through the provisions and processes of this ARMDA relating to "fixed criteria" are "administrative" in nature.
 - Q. This County's entry into this ARMDA is authorized by the adoption of Ordinance # on May 2025.

NOW, THEREFORE, in consideration of the mutual covenants contained herein, and other good and valuable consideration, the receipt and sufficiency of which is hereby conclusively acknowledged, the County and the Master Developer hereby agree to the following:

TERMS

1. Incorporation of Recitals and Exhibits/ Definitions.

- 1.1. **Incorporation.** The foregoing Recitals and Exhibits A–F are hereby incorporated into this ARMDA.
- 1.2. **Definitions.** As used in this ARMDA, the following terms, phrases, words, and their derivations shall have the meaning given herein where capitalized in this ARMDA. Words not defined herein shall have the same meaning as provided by the County's Vested Laws. When consistent with the context, words used in the present tense include the future, words in the plural number include the singular number, words in the singular number include the plural number, and the use of any gender shall apply to all genders whenever the context requires. The words "shall" and "will" are mandatory and the word "may" is permissive. References to governmental entities (whether persons or entities) refer to those entities or their successors in authority. If specific provisions of law referred to herein are renumbered, then the reference shall be read to refer to the renumbered provision.
 - 1.2.1. Administrative Modifications means those modifications to this ARMDA that can be approved by the Administrator pursuant to Section 14.
 - 1.2.2.Administrator means the person designated by the County as the Administrator of this ARMDA.
 - 1.2.3. Applicant means a person or entity submitting a Development Application.
 - 1.2.4. ARC means the Architectural Review Committee created by the HOA.
 - 1.2.5. ARMDA means this Amended and Restated Master Development Agreement including all of its Exhibits.
 - 1.2.6. *Buildout* means the completion of all of the development on all of the Project in accordance with the approved plans.
 - 1.2.7. *CLUDMA* means the County Land Use, Development, and Management Act, <u>Utah Code Ann.</u> §§ 17-27a-101, *et seq.* (2024).
 - 1.2.8. *Commission* means the elected County Commission of the County.

Commented [CE1]: Are these statements needed?

Courtlan: and benefit/detriment to including them?

- 1.2.9. *County* means Weber County, a political subdivision of the State of Utah.
- 1.2.10. County Consultants means those outside consultants employed by the County in various specialized disciplines such as traffic, hydrology, or drainage, for reviewing certain aspects of the development of the Project.
- 1.2.11. County's Future Laws means the ordinances, policies, standards, procedures, and processing fee schedules of the County which may be in effect as of a particular time in the future when a Development Application is submitted for a part of the Project, and which may or may not be applicable to the Development Application depending upon the provisions of this ARMDA.
- 1.2.12. *County's Vested Laws* means the ordinances, policies, standards, and procedures of the County regarding land use and development in effect as of the date of the execution of this ARMDA regarding land use, specifically, Titles ______, ____ and ___ a digital copy of which is attached as Exhibit "G".
- 1.2.13. **Default** means a material breach of this ARMDA.
- 1.2.14. Denial/Denied means a formal written denial issued by the final decision-making body of the County for a particular type of Development Application but does not include review comments or "redlines" by County staff.
- 1.2.15. **Design Guidelines** means the general standards for design of lots and RDUs as specified in Exhibit E.
- 1.2.16. **Development** means the development of any improvement, whether public or private, on the Project pursuant to an approved Development Application, including, but not limited to, any Public Infrastructure, Private Improvement, Subdivision, or any of the Intended Uses.
- 1.2.17. Development Application means an application to the County for development of a portion of the Project including a Subdivision or any other permit, certificate or other authorization from the County required for development of the Project.
- 1.2.18. Development Report means a report containing the information specified in Section 3.8 submitted to the County by Master Developer for a Development by Master Developer or for the sale of any Parcel to a Subdeveloper or the submittal of a Development Application by a Subdeveloper pursuant to an assignment from Master Developer.
- 1.2.19. **Dispute** means any disagreement between the Parties regarding the administration or implementation of the ARMDA, including but not limited to Denial or a Default.
- 1.2.20. *Dispute Resolution Process* means the processes for resolving any Dispute as specified in Section 14.
- 1.2.21. *Exceptions from County Standards* means the Design Guidelines (Exhibit E) and the Technical Guidelines (Exhibit E) which contain certain modifications to or from the County's current engineering and site design requirements.
- 1.2.22. Exchange at Wolf Creek means a development contemplated by a party related to Master Developer that is part of the subject of a "Development Agreement" dated as of August 15, 2023 recorded as Entry # 3297522 in the books and records of the Weber County Recorder.
- 1.2.22.1.2.23. Final Plat means the recordable map or other graphical representation of land

- prepared in accordance with <u>Utah Code Ann.</u> § 17-27a-603 (2024), or any successor provision, and approved by the County, effectuating a Subdivision of any portion of the Project.
- <u>1.2.23.1.2.24.</u> *Home Owner Association(s) (or "HOA(s)")* means one or more associations formed pursuant to Utah law to perform the functions of an association of property <u>Master Developerowners.</u>
- <u>+2.24.1.2.25.</u> *Master Plan* means the general layout of the types and areas of development of the Project as illustrated on Exhibit "B".
- 1.2.25.1.2.26. Maximum Residential Dwelling Units ("Maximum RDUs") means the development on the Property of Fourone hundred twenty six (426 pinety-two (192) Residential Dwelling Units.
- 1.2.26.1.2.27. *Notice* means any notice to or from any party to this ARMDA that is either required or permitted to be given to another party.
- 1.2.27.1.2.28. *Open Space* means that definition as found in the County's Vested Laws as may be modified by the Master Plan.
- 1.2.28.1.2.29. Master Developer means the Cobabe Ranch Eagle Crest, LLC, which owns Thethe Property.
- 1.2.29.1.2.30. *Outsourcing* means the process of the County contracting with County Consultants or paying overtime to County employees to provide technical support in the review and approval of the various aspects of a Development Application as is more fully set out in this ARMDA. Outsourcing shall be at the sole discretion of the County.
- 1.2.30.1.2.31. Outsourced Work means any work performed pursuant to Outsourcing.
- 12.31-1.1. Parcel means a portion of the Property that is created by the Master Developer to be sold to a Subdeveloper that is not an individually developable lot and that has not been created pursuant to the County's Subdivision platting requirements.
- 1.2.32. Parks, Trails, and Open Space ("PTOS") Plan means the plan for developing the parks, trails, and open space in the Project as specified in the PTOS Plan, Exhibit "C".
- 1.2.33. *Parties* means the Master Developer, and the County.
- 1.2.34. *Party* means either the Master Developer, or the County individually.
- 1.2.35. **Phase** means the development of a portion of the Project at a point in a logical sequence as determined by Master Developer.
- 1.1.1.1.2.36. Prior Agreements means any and all prior development agreements or conditional use permits pertaining to the general development layout of the Property, including
- 1.2.36.1.2.37. **Private Improvements** means those elements of infrastructure needed for the completion of a Development which are not planned to be dedicated to the County.
- 1.2.37.1.2.38. **Project** means the total development to be constructed on the Property pursuant to this ARMDA with the associated public and private facilities, Intended Uses, Maximum RDUs, and all of the other aspects approved as part of this ARMDA.
- 1.2.38.1.2.39. **Property** means the approximately one hundred seventy sixninety-two and sixty fourtwenty hundredths (176.6492.20) acres as illustrated on Exhibit "B" and

Commented [CE2]: 101 RDUs

Would it be beneficial to explain here that 33 are SFDs and 68 are Townhomes

legally described in Exhibit "A".

- 1.2.39.1.2.40. Public Infrastructure means those elements of infrastructure that are planned to be dedicated to the County or other respective public entity as a condition of the approval of a Development Application including, but not limited to, the roads, drainage plan, and utilities.
- 1.2.40.1.2.41. Residential Dwelling Unit ("RDU") means a single unit intended to be occupied for residential living purpose.
- +2.4+1.2.42. Subdeveloper means a person or an entity not "related" (as defined by Internal Revenue Service regulations) to Master Developer which purchases a Parcel for development.
- <u>1.2.42.1.2.43.</u> *Subdivision* means the division of any portion of the Project into developable lots pursuant to CLUDMA.
- 1.2.43.1.2.44. Subdivision Application means the application to create a Subdivision.
- 1.2.44.1.2.45. System Improvements means those components of the Public Infrastructure that are defined as such under the Utah Impact Fees Act.
- 1.1.2.1.2.46. Technical Guidelines means a detailed listing of those engineering and other technical requirements for the development of the Public Infrastructure and the Private Improvements that may be different from those otherwise applicable under the County's Vested Laws as specified in Exhibit "D".
- 1.2.47. The Bridges means a development contemplated by a party related to Master

 Developer that is the subject of an Amended and Restated Master Development

 Agreement dated as of , 2025 recorded as Entry # in the books and records

 of the Weber County Recorder.
- 1.2.45.—Zoning means the zoning of the Property as FR-3 as modified by the ARMDA. shown on the Zoning Map.
- 1.2.48. **Zoning Map** means the map of the Zoning of the Property as shown on Exhibit F as those zoning are modified by this ARMDA.

1.2.46

- 2. <u>Effect of ARMDA</u>. Except as specified herein, this ARMDA shall be the sole development agreement between the parties related to the Project and the Property. The County and Master Developer shall record a Notice with the County Recorder of that novation in the chain of title of the Property.
- 2.1. Effect on Prior Agreements. The Prior Agreements are hereby novated and superseded and shall be of no effect regarding the Property.

3. Development of the Project.

- 3.1. **Compliance with this ARMDA.** Development of the Project shall be in accordance with the County's Vested Laws, the County's Future Laws (only to the extent that these are applicable as otherwise specified in this ARMDA), and this ARMDA.
- 3.2. Land Uses within the Project, Configuration. The Master Plan reflects the general location and configuration of the Intended Uses and Open Space within the Project. The Master Plan provides the development requirements of the various aspects of the Project. Requirements not set forth in the Master Plan are controlled

Commented [CE3]: Commented [BB1]: Note from applicant:

This ARMDA for Eagle Crest will be "speaking" as of a date AFTER The Bridges ARMDA is adopted so I am writing this as if The Bridges ARMDA has already been done

by the ARMDA, including the other exhibits thereto.

- 3.3. **Design Standards and Technical Guidelines.** The Project shall be engineered and designed pursuant to the County's Vested Laws except as those may be modified by the <u>Technical Standards or Design Standards Guidelines or the Technical Guidelines-attached as Exhibits X-D and YE, respectively.</u> If there is any conflict between the Design Guidelines or the Technical Guidelines with the County's Vested Laws, the Design Guidelines and/or the Technical Guidelines shall control.
- 3.4. **Maximum RDUs.** At Buildout of the Project, Master Developer shall be entitled to have developed the Maximum RDUs as specified in and pursuant to this ARMDA subject to the restrictions on RDUs of Master Developer's Property. Buildings ancillary to a primary residential use, churches, schools, municipal or other institutional/governmental and other similar non-residential uses shall not be counted as a Residential Dwelling Unit for purposes of the Maximum RDUs. The development of other Intended Uses as provided in this ARMDA shall not reduce the number of Maximum RDUs.
 - 3.4.1. Configuration of Maximum RDU's. The general configuration of the Maximum RDU's is identified in the Master Plan. The Master Plan-
 - 3.4.1. reflects the general location and configuration of PTOS, and residential uses within the Project.
 - 3.4.2. *Market Rate*. All of the RDUs in the Project are market rate units and there is no "affordability" requirements for any of the RDUs.
 - 3.4.3. Acknowledgment of Transfer of RDUs. The parties acknowledge that eighty (80) of the Maximum RDUs for the Project have been transferred into the Project from the Exchange at Wolf Creek and can no longer be used at the Exchange at Wolf Creek. No new units are being created by this ARMDA. The transfer of those eighty (80) RDUs is also partially compensated for by an entity related to Master Developer agreeing to construct Fairways Drive as a part of The Bridges.
- 3.5. **Master Developers' Discretion**. Nothing in this ARMDA shall obligate the Master Developer to construct the Project or any particular Phase therein or portion thereof, and the Master Developer shall have the discretion to determine whether to construct a particular Development or Phase based on such Master Developer's business judgment.
 - 3.5.1. Concurrency Management of Future Development. Any phasing shall ensure appropriate access, fire protection, utilities, and other infrastructure for future phases and Master Developer shall seek the County's input on such issues prior to submitting a Development Application for such phasing. Once construction has begun on a specific Development or Phase, the relevant Master Developer or Subdeveloper(s) shall have the obligation to complete the public and private road, storm drain, water, and other improvements that are a condition of the approved Development Application for such Development.

3.6. Required Process.

- 3.6.1. Approval Required Before Development. A Development Application shall be submitted for any Development. Except as otherwise provided herein, no improvements shall be constructed within the Project without Master Developer or a Subdeveloper first obtaining approval of the Development Application for such Development from the County. Upon approval by the County of any Development Application, the Development related to such approval may be improved in accordance with the approved Development Application, subject to the terms, conditions, and provisions of the Development Application.
- 3.6.2. Building Permits. No building permit shall be issued by the County for construction of any

Commented [CE4]: Not sure what exactly this is referring to. Is it referring to this agreement?

Development unless Master Developer or a Subdeveloper has substantially completed the required infrastructure to comply with County requirements for phasing of infrastructure and completion of off-site improvements required by the relevant Development Application. Building permits shall be issued once any work required by the Development Application has gone under warranty. Except as provided in the County's Vested Laws, no buildings, improvements, or other structures shall be constructed within the Project without Master Developer and/or a Subdeveloper first obtaining an appropriate building permit(s), and/or grading and excavation permits, as applicable. Master Developer and/or a Subdeveloper may apply for and obtain a grading permit following approval of a preliminary Subdivision plat if Master Developer and/or a Subdeveloper has submitted and received approval of a site grading plan from the County Engineer and all required fees are paid.

- 3.6.3. County and Other Governmental Agency Permits. Before commencement of construction or Development of any buildings, structures or other work or improvements upon any portion of the Project, Master Developer or a Subdeveloper shall, at its expense, secure, or cause to be secured, any and all permits which may be required by the County or any other governmental entity having jurisdiction over the work. The County shall reasonably cooperate with Master Developer or a Subdeveloper in seeking to secure such permits from other governmental entities.
- 3.6.4. Fees. Master Developer or a Subdeveloper shall pay to the County the standard fees applicable to any submittal of a Development Application under the County's fee schedule in effect at the time of the application.
- 3.6.5. County Cooperation and Approval. The County shall cooperate reasonably and in good faith in promptly processing and reviewing all Development Applications in accordance with the procedures identified in this ARMDA. Development Applications shall be approved by the County if such Development Applications comply with the applicable portions of the County's Vested Laws, the County's Future Laws (if applicable, and this ARMDA.
- 3.6.6. Outsourcing of Processing of Development Applications.
 - 3.6.6.1. County Processing. The provisions of Section 3.5.6 and 3.5.11 shall not apply to any Development Application being processed by the County, either directly or as an outsource from another jurisdiction, under the authority of the County Commission using the County's Vested Laws.
 - 3.6.6.2. <u>Timing.</u> Within fifteen (15) business days after receipt of a Development Application and upon the request of Master Developer, the County and Master Developer will confer to determine whether the County desires to Outsource the review of any aspect of the Development Application to ensure that it is processed on a timely basis.
 - 3.6.6.3. Election/Cost Estimate. If the County or Master Developer determines in either of their its discretion that Outsourcing is appropriate to meet review timeliness requirements of State Code, then the County shall promptly estimate the reasonably anticipated differential cost of Outsourcing in the manner selected by the County in good faith consultation with the Master Developer or Subdeveloper (either gyertime to County employees or the hiring of a County Consultant). If the Master Developer or a Subdeveloper notifies the County that it desires to proceed with the Outsourcing based on the County's estimate of costs, then the Master Developer or Subdeveloper shall deposit in advance with the County the

- estimated differential cost and the County shall then promptly proceed with having the work Outsourced.
- 3.6.6.4. Compliance with Applicable Codes. Any Outsourced work shall be performed pursuant to applicable standards including, but not limited to, the County's Vested Laws, Federal law, State Code, and any adopted uniform standards such as AASHTO, the IBC and the IFC.
- 3.6.6.5. Final Payment. Upon completion of the Outsourcing Work and the provision by the County of an invoice (with such reasonable supporting documentation as may be requested by Master Developer or Subdeveloper) for the actual differential cost (whether by way of paying a County Consultant or paying overtime to County employees) of Outsourcing, Master Developer or the Subdeveloper shall, within ten (10) business days pay or receive credit (as the case may be) for any difference between the estimated differential cost deposited for the Outsourcing and the actual cost differential. Any dispute regarding his section shall be resolved pursuant to the Dispute Resolution Processes.
- 3.6.6.6. Acceptance of Outsourced Work. The County shall accept the results of any Outsourced Work under this section unless the County determines that the Outsourced Work has not been performed pursuant to County standards or is materially incorrect. If the County does not give Master Developer Notice within ten (10) business days of receiving the Outsourced Work that the County disputes the acceptability of the Outsourced Work, then the County shall be deemed to have accepted the Outsourced Work. Any disputes relating to the Outsourced Work shall be subject to the Dispute Resolution Process.
- 3.6.7. Acceptance of Certifications Required for Development Applications. Any Development Application requiring the signature, endorsement, or certification and/or stamping by a person holding a license or professional certification required by the State of Utah in a particular discipline shall be so signed, endorsed, certified or stamped signifying that the contents of the Development Application comply with the applicable regulatory standards of the County.
- 3.6.8. Independent Technical Analyses for Development Applications. If the County needs technical expertise beyond the County's internal resources to determine impacts of a Development Application such as for structures, bridges, water tanks, and other similar matters which are not required by the County's Vested Laws to be certified by such experts as part of a Development Application, the County may engage such experts as County Consultants, with the actual and reasonable costs, being the responsibility of Applicant.
- 3.6.9. Intent of One-Time Review. The County should endeavor to make all of its redlines, comments or suggestions at the time of the first review of the Development Application unless any changes to the Development Application raise new issues that need to be addressed.
- 3.6.10. *County Denial of a Development Application.* If the County denies a Development Application the County shall provide with the denial a Notice advising the Applicant of the reasons for denial including specifying the reasons the County believes that the Development Application is not consistent with this ARMDA, the Master Plan, and/or any applicable County's Vested Laws (or, if applicable, the County's Future Laws).

- 3.6.11. *Dispute Resolution.* The County's denial of any Development Application shall be subject to the Dispute Resolution Processes.
- 3.6.12. County Denials of Development Applications Based on Denials from Non-County Agencies. If the County's denial of a Development Application is based on the denial of the Development Application by a Non-County Agency, Master Developer shall appeal any such denial through the appropriate procedures for such a decision and not through the processes specified herein.

3.6.13. Outsourcing of Inspections.

- 3.6.13.1. <u>County Processing.</u> The provisions of Section 3.5.14 shall not apply to any inspections being performed by the County, either directly or as an outsource from another jurisdiction, under the authority of the County Commission using the County's Vested Laws.
- 3.6.13.2. Timing. Within fifteen (15) business days after receipt of a request from Master Developer to Outsource the inspections of the construction of any Development, the County and Master Developer will confer to determine whether the County desires to Outsource the inspections to ensure that they are processed on a timely basis
- 3.6.13.3. <u>Election/Cost Estimate.</u> If the County or Master Developer determines in either of their discretion that Outsourcing is appropriate, then the County shall promptly estimate the reasonably anticipated differential cost of Outsourcing in the manner selected by the County in good faith consultation with the Master Developer or Subdeveloper (either overtime to County employees or the hiring of a County Consultant). If the Master Developer or a Subdeveloper notifies the County that it desires to proceed with the Outsourcing based on the County's estimate of costs, then the Master Developer or Subdeveloper shall deposit in advance with the County the estimated differential cost and the County shall then promptly precede with having the work Outsourced.
- 3.6.13.4. Compliance with Applicable Codes. Any Outsourced work shall be performed pursuant to applicable standards including, but not limited to, the County's Vested Laws, Federal law, State Code, and any adopted uniform standards such as AASHTO, the IBC and the IFC.
- 3.6.13.5. Final Payment. Upon completion of the Outsourcing services and the provision by the County of an invoice (with such reasonable supporting documentation as may be requested by Master Developer or Subdeveloper) for the actual differential cost (whether by way of paying a County Consultant or paying overtime to County employees) of Outsourcing, Master Developer or the Subdeveloper shall, within ten (10) business days pay or receive credit (as the case may be) for any difference between the estimated differential cost deposited for the Outsourcing and the actual cost differential. Any dispute regarding his section shall be resolved pursuant to the Dispute Resolution Processes.
- 3.6.13.6. Acceptance of Outsourced Work. The County shall accept the results of any outsourced decision under this section without any further review by the County.
- 3.7. **Parcel Sales.** The County acknowledges that the precise location and details of the public improvements, lot layout and design, and any other similar item regarding the development of a particular Parcel may not be known at the time of the creation of or sale of a Parcel. Master Developer may obtain approval of a

Parcel in any manner allowed by law. If, pursuant to <u>Utah Code Ann.</u> § 17-27a-103 (2024), there are no individually developable lots in the Parcel, the creation of the Parcel would not be subject to subdivision requirement in the County's Vested Laws including the requirement to complete or provide security for any Public Infrastructure at the time of the creation of the Parcel. The responsibility for completing and providing security for completion of any Public Infrastructure in the Parcel shall be that of the Master Developer or a Subdeveloper upon a subsequent Subdivision of the Parcel that creates individually developable lots. An instrument shall be recorded specifying the material details of any Parcel sale such as the number of acres, number of units and any other material information regarding what rights and/or obligations are being sold. The recorded instrument shall be signed by Master Developer and the buyer. The County shall also sign acknowledging that it has notice of the sale and that the recorded instrument complies with this subsection.

- 3.8. Accounting for RDUs for Developments by Master Developer. At the recordation of a final plat or other approved and recorded instrument for any Development developed by Master-
- Developer that includes RDUs, Master Developer shall provide the County a Development Report showing any RDUs used with the Development and the RDUs remaining with Master Developer and for the entire remaining Project.
- 3.9. **Development Report.** With any Development Application, Master Developer shall file a Development Report showing:
 - 3.9.1. *Ownership* of the property subject to the Development Application;
 - 3.9.2. Maximum RDUs. The total number of RDUs allowed in the CobabeEagle Crest development, including areas not affected by this Agreement;
 - 3.9.3. *Units Previously Platted.* The number of RDUs previously platted within any part of the Cobabe Eagle Crest development, including areas not affected by this Agreement, and their percentage of the Maximum RDUs;
 - 3.9.4. *Ongoing Application Units*. The number of RDUs that are part of a submitted but not yet platted subdivision application, and their percentage of the Maximum RDUs;
 - 3.9.5. Units Proposed to be Developed. The number of RDUs intended to be platted by the proposed Development, and their percentage of the Maximum RDUs;
 - 3.9.6. *Units Transferred or Remaining.* The number of RDUs remaining with Master Developer and their percentage of the Maximum RDUs;
 - 3.9.7. Parks, Trails, and Open Space. The amount, type, location, and timing of any Parks, Trails, and Open Space, including the percentage of acreage for Parks and Open Space, or linear feet of trails separating paved trail quantities from soft trail quantities, together with all of their respective percentage of totals proposed in the PTOS; and
 - 3.9.8. Material Effects. Any material effects of the sale on the Master Plan.
- 3.10. Accounting for Used or Transferred RDUs. Master Developer is responsible for the accounting of, disposition of, or use of all RDUs within the Project. County shall have no obligation or authority to oversee, regulate, or mediate Master Developer's sale or other transfer of RDUs to any other party owning land within the Project, provided that their use is in compliance with this ARMDA and County Laws.
- 3.11. **Phasing.** The County acknowledges that Master Developer may develop the Project in Phases. No sequential phasing is implied by any numbering in the Master Plan. The Parties acknowledge that the most efficient and economic development of the Project depends on numerous factors, such as market conditions and demand, infrastructure planning, competition, the public interest, and other similar factors.
 - 3.11.1. The Development Application for each Phase shall establish that the needs of

Commented [CE5]: Don't see any soft trails proposed?

future phases for Public Infrastructure are properly accounted for.

- 3.11.2. The Development Application for any Phase shall comply with the Master Plan and provide for future Phases' access and infrastructure connectivity and compatibility, including the temporarily dead-end street provisions in County Vested Laws.
- 3.11.3. As part of this Project, Master Developer has the right and obligation to construct and complete that portion of Fairways drive that runs through the Project and is immediately adjacent to it, together with a street-adjacent 10-foot paved pathway. Installation shall occur in coordination and cooperation with County and its efforts to complete offsite improvements for Fairways Drive/4100 North to the west of the Project. Master Developer's portion of Fairways Drive shall be completed by the time County's portion is complete.
- 3.11.4. The Development Application for each Phase shall comply with the PTOS provisions of Section 10.
- 3.11.5. Except as specified herein, the development of the Project in Phases shall be in the sole discretion of Master Developer.
- 3.12. **Short Term Rentals Prohibited.** None of the RDUs in the Project shall be used for short term rentals.

4. Zoning and Vested Rights.

- 4.1. Vested Rights Granted by Approval of this ARMDA. To the maximum extent permissible under the laws of Utah and the United States and at equity, the County and Master Developer intend that this ARMDA grants to Master Developer all rights to develop the Project in fulfillment of this ARMDA except as specifically provided herein. The Parties intend that the rights granted to Master Developer under this ARMDA are contractual and also those rights that exist under statute, common law and at equity. The Parties specifically intend that this ARMDA grants to Master Developer "vested rights" as that term is construed in Utah's common law and pursuant to Utah Code Ann. § 17-27a-508 (2024).
- 4.2. **Exceptions.** The restrictions on the applicability of the County's Future Laws to the Project as specified in Section 1.2.9 are subject to only the following exceptions:
 - 4.2.1. *Master Developer Agreement*. County's Future Laws that Master Developer agrees in writing to the application thereof to the Project;
 - 4.2.2. State and Federal Compliance. County's Future Laws which are generally applicable to all properties in the County, and which are required to comply with State and Federal laws and regulations affecting the Project;
 - 4.2.3. Codes. County's Future Laws that are updates or amendments to existing building, plumbing, mechanical, electrical, dangerous buildings, drainage, or similar construction or safety related codes, such as the International Building Code, the APWA Specifications, AAHSTO Standards, the Manual on Uniform Traffic Control Devices or similar standards that are generated by a nationally or statewide recognized construction/safety organization, or by the State or Federal governments and are required to meet legitimate concerns related to public health, safety or welfare;
 - 4.2.4. Taxes. Taxes, or modifications thereto, so long as such taxes are lawfully imposed and charged uniformly by the County to all properties, applications, persons, and entities similarly situated;
 - 4.2.5. Fees. Changes to the amounts of fees (but not changes to the times provided in the

County's Vested Laws for the imposition or collection of such fees) for the processing of Development Applications that are generally applicable to all development within the County (or a portion of the County as specified in the lawfully adopted fee schedule) and which are adopted pursuant to State law;

- 4.2.6. Compelling, Countervailing Interest. Laws, rules or regulations that the County's land use authority finds, on the record, are necessary to avoid jeopardizing a compelling, countervailing public interest pursuant to <u>Utah Code Ann.</u> § 17-27a-508(1)(a)(ii) (2024).
- 4.3. Reserved Legislative Powers. The Parties acknowledge that under the laws of the State of Utah (including Utah Code Ann. § 17-27a-528 (2023)) and the United States, the County's authority to limit its police power by contract has certain restrictions. As such, the limitations, reservations, and exceptions set forth herein are intended to reserve for the County those police powers that cannot be so limited. Notwithstanding the retained power of the County to enact such legislation under the County's police powers, such legislation shall only be applied to modify the vested rights of the Master Developer under the terms of this ARMDA based upon the policies, facts, and circumstances meeting the compelling, countervailing public interest exception to the vested rights doctrine in the State of Utah. Any such proposed legislative changes affecting the vested rights of the Master Developer under this ARMDA shall be of general application to all development activity in the County and, unless the County declares an emergency, Master Developer shall be entitled to prior written notice and an opportunity to be heard with respect to any proposed change and its applicability to the Project under the compelling, countervailing public interest exception to the vested rights doctrine.
- 5. **Term of Agreement.** The initial term of this ARMDA shall be until December 31, 2034. If as of that date, Master Developer is in compliance of this ARMDA and has not been declared to be in default as provided in Section 13, or if a default has been declared but has been cured or is in the process of being cured as provided therein, then this ARMDA shall be automatically extended until December 31, 2039, and, thereafter, for two (2) additional period of five (5) years provided the forgoing condition is true. This ARMDA shall also terminate automatically at Buildout.
- 6. Application Under County's Future Laws. Without waiving any rights granted by this ARMDA, Master Developer may at any time, and from time-to-time, choose to submit a Development Application for some or all of the Project under the County's Future Laws in effect at the time of the Development Application so long as Master Developer is not in current breach of this Agreement. Any Development Application filed for consideration under the County's Future Laws shall be governed by all portions of the County's Future Laws related to the Development Application. The election by Master Developer at any time to submit a Development Application under the County's Future Laws shall not be construed to prevent Master Developer from applying for other Development Applications on the County's Vested Laws. Subdevelopers may not submit a Development Application under the County's Future Laws without the consent of the Master Developer.

7. Public Infrastructure.

- 7.1. **Construction by Master Developer.** Master Developer shall have the right and the obligation to construct or cause to be constructed and installed, all Public Infrastructure reasonably and lawfully required as a condition of approval of the Development Application.
 - 7.1.1. Security for Public Infrastructure. If, and to the extent required by the County's Vested Laws, unless otherwise provided by CLUDMA, security for any Public Infrastructure is required by the County it shall be provided in a form acceptable to the County (which may include security based on real property) as specified in the County's Vested Laws. Partial releases of any such required security shall be made as work progresses based on CLUDMA and the County Vested Laws.
 - 7.1.2. Bonding for Landscaping. Security for the completion of those items of landscaping that are weather or water dependent shall be provided as required by the County's Vested

Laws in conformance with CLUDMA.

7.2. **Dedication of Public Improvements.** All of the infrastructure and improvements dedicated to the County pursuant hereto shall be constructed to the County's standard specifications unless otherwise agreed in this ARMDA or otherwise and shall be subject to County requirements for the payment of property taxes, inspections, and approval before acceptance by the County. The County shall accept such dedication after payment of all taxes and fees and inspection and correction of any deficiency or failure to meet County standards.

8. Upsizing/Reimbursements to Master Developer.

- 8.1. "Upsizing". The County shall not require Master Developer to "upsize" any future Public Infrastructure (i.e., to construct the infrastructure to a size larger than required to service the Project) unless financial arrangements that are mutually acceptable to Master Developer and County are made to compensate Master Developer for the incremental or additive costs of such upsizing. For example, if an upsize to a water pipe size increases Master Developer's costs by 10% but adds 50% more capacity, the County shall only be responsible to compensate Master Developer for the 10% cost increase. Acceptable financial arrangements for upsizing of improvements include reimbursement agreements, payback agreements, pioneering agreements, and impact fee credits and reimbursements.
- 8.2. **Dispute Resolution**. Any dispute regarding this section shall be resolved pursuant to the Dispute Resolution Processes.

9. Parks, Trails, and Open Space.

9.1. **PTOS Plan.** All aspects of the parks, trails and open space for the Project shall be as specified in the PTOS Plan, Exhibit "C" and as follows. The percentage of RDUs proposed from the Maximum RDUs in any Development Application shall be the same percentage or no more than 15% less than the percentage of Open Space acreage from the overall proposed Open Space acreage, and the percentage of linear feet of trail from the overall proposed linear feet of trail, as provided in the PTOS Plan. For the Open Space acreage, the nearest Open Space acreage reasonably available shall be provided. For the trails, linear feet shall be added to the 10-foot wide paved trail when a proposed RDU or lot is located within 660 feet of the planned location of the 10-foot wide paved trail; otherwise linear feet shall be added to any trail as determined by Developer.

2.10. On-Site Processing of Natural Materials/Mass Grading.

Developer shall have the right as a permitted use to use the natural materials located on the Property such as sand, gravel, and rock, and may process such natural materials into construction materials such as aggregate, topsoil or concrete for use in the construction of infrastructure, homes or other buildings or improvements located in the Project and for use on other locations outside the Project owned or controlled by parties related to Master Developer within a three (3) mile radius of the Project. Master Developer shall obtain a land use permit from the County prior to extracting or processing the natural materials on the Property. If the proposed excavation for the use of the natural materials as contemplated in this section is consistent with standards specified in the Design Guidelines, then it shall be approved by the Administrator irrespective of whether the proposed excavation is in conjunction with a Subdivision or just the excavation by itself. The County shall issue a land use permit if the standards of this section are satisfied. Any dispute regarding this section shall be resolved pursuant to the Dispute Resolution Processes.

9.3.10.2. Mass Grading. Subject to the objective standards in the Design Guidelines, Master Developer shall also have the right as a permitted use to mass grade the site of the Project and grade the roads within the Project. The mass grading and road grading shall be in the approximate locations of the development

and road areas of the Project as generally illustrated on the Master Plan, Exhibit "B".

10.11. **Default.**

- 10.1.11.1. Notice. If Master Developer or a Subdeveloper or the County fails to perform their respective obligations hereunder or to comply with the terms hereof, the party believing that a Default has occurred shall provide Notice to the other party. If the County believes that the Default has been committed by a Subdeveloper then the County shall also provide a courtesy copy of the Notice to Master Developer.
 - 10.2.11.2. Contents of the Notice of Default. The Notice of Default shall:
 - 10.2.1.11.2.1. Specific Claim. Specify the claimed event of Default;
 - 10.22.11.2.2. Applicable Provisions. Identify with particularity the provisions of any applicable law, rule, regulation, or provision of this ARMDA that is claimed to be in Default;
 - 10.2.3.11.2.3. Materiality. Identify why the Default is claimed to be material; and
 - 10.2.4.11.2.4. *Optional Cure.* If the County chooses, in its discretion, it may propose a method and time for curing the Default which shall be of no less than thirty (30) days duration.
 - 10.2.5.11.2.5. Dispute Resolution. Upon the issuance of a Notice of Default or, if the optional curing period is provided, upon failure to timely cure a claimed Default, the Parties shall engage in the Dispute Resolution Processes.
- 103.11.3. **Remedies.** If the Parties are not able to resolve the Default by the Dispute Resolution Processes, then the Parties may have the following remedies:
 - 10.3.1.11.3.1. Law and Equity. All rights and remedies available in law and equity including, but not limited to, injunctive relief and/or specific performance.
 - 10.3.2.11.3.2. Security. The right to draw on any security posted or provided in connection with the Project and relating to remedying of the particular Default.
 - 10.3.2.11.3.3. Future Approvals. The right to withhold all further applications, reviews, approvals, licenses, building permits and/or other permits for development of the Project. in the case of a default by Master Developer, or in the case of a default by a Subdeveloper, development of those Parcels owned by the Subdeveloper until the Default has been cured. No approvals, licenses, building permits, or other permits may be withheld from any Subdeveloper for a Default of Master Developer.
- <u>104.11.4.</u> **Public Meeting.** Before any remedy in Section 13.3 may be imposed by the County, the party allegedly in Default shall be afforded the right to attend a public meeting before the County Commission and address the claimed Default.
- Emergency Defaults. Anything in this ARMDA notwithstanding, if the County Commission finds on the record that a default materially impairs a compelling, countervailing interest of the County and that any delays in imposing such a default would also impair a compelling, countervailing interest of the County, then the County may impose the remedies of Section 13.3 without the requirements of Sections 13.4. The County shall give Notice to the Developer and/or any applicable Subdeveloper of any public meeting at which an emergency default is to be considered and the Developer and/or any applicable Subdeveloper shall be allowed to address the County Commission at that meeting regarding the claimed emergency Default.
- #0.6.11.6. Extended Cure Period. If any Default cannot be reasonably cured within thirty (30) days, then such cure period shall be extended so long as the defaulting Party is pursuing a cure with reasonable diligence. The burden of proof of reasonable diligence shall be on the defaulting Party.

- 10.7.11.7. **Default of Assignee.** A default of any obligations assumed by an assignee shall not be deemed a default of Master Developer.
- 44_12. **Dispute Resolution.** Unless otherwise provided in the ARMDA, any Dispute shall be resolved as follows.
- HIII 2.1. Meet and Confer regarding Development Application Denials. The County and Applicant shall meet within fifteen (15) business days of any Dispute to resolve the issues specified in the Dispute.
 - **H.2.12.2. Mediation of Disputes.**
 - ++2.+,12.2.1. *Issues Subject to Mediation.* Disputes that are not subject to arbitration provided in Section 14.3 shall be mediated.
 - <u>++22-12.2.2.</u> *Mediation Process.* If the County and Applicant are unable to resolve a Dispute that is subject to mediation, the parties shall attempt within ten
 - (10) business days to appoint a mutually acceptable mediator with knowledge of the legal or factual issue of the Dispute. If the Parties are unable to agree on a single acceptable mediator, they shall each within ten (10) business days, appoint their own representative. These two representatives shall, between them, choose the single mediator. Applicant shall pay the fees of the chosen mediator. The chosen mediator shall within fifteen (15) business days, review the positions of the parties regarding the Dispute and promptly attempt to mediate the Dispute between the parties. If the parties are unable to reach agreement, the mediator shall notify the parties in writing of the resolution that the mediator deems appropriate. The mediator's opinion shall not be binding on the parties.

41.3.12.3. Arbitration of Disputes.

- +1.3.1-12.3.1. Issues Subject to Arbitration. Issues regarding a Dispute that are subject to resolution by scientific or technical experts such as traffic impacts, water quality impacts, pollution impacts, etc. are subject to arbitration.
- <u>+1.3.2.12.3.2.</u> *Mediation Required Before Arbitration.* Prior to any arbitration the parties shall first attempt mediation as specified in Section 14.2.
- through mediation, the parties shall attempt within ten (10) business days to appoint a mutually acceptable expert in the professional discipline(s) of the Dispute. If the parties are unable to agree on a single acceptable arbitrator, they shall each, within ten (10) business days, appoint their own individual appropriate expert. These two experts shall, between them, choose the single arbitrator. Applicant shall pay the fees of the chosen arbitrator. The chosen arbitrator shall within fifteen (15) business days, review the positions of the parties regarding the arbitration issue and render a decision. The arbitrator shall ask the prevailing party to draft a proposed order for consideration and objection by the other side. Upon adoption by the arbitrator, and consideration of such objections, the arbitrator's decision shall be final and binding upon both parties. If the arbitrator determines as a part of the decision that the County's position was not only incorrect but was also maintained unreasonably and not in good faith, then the arbitrator may order the County to pay the arbitrator's fees.
- 11.4.12.4. **District Court.** If the Dispute is not subject to arbitration then, after exhausting the Meet and Confer and Mediation processes above the Parties may seek relief in the Second District Court.

42-13. <u>Notices.</u> All notices required or permitted under this Amended Development Agreement shall, in addition to other means of transmission, be given in writing by certified mail and regular mail to the following address:

To Master Developer: COBABE RANCHEAGLE CREST, LLC

Attn: Mr. John Lewis

3718 North Wolf Creek Drive Eden, Utah 84310 jlewis@evoutah.com

With a Copy to: Bruce R. Baird, Esq. Bruce R. Baird PLLC

2150 South 1300 East, Fifth Floor Salt Lake County, UT 84106

bbaird@difficultdirt.com

To County: Weber County

Attn: Commission Chair 2380 Washington Blvd

Ogden, UT 84401

With a Copy to: Weber County

Attn: Deputy County Attorney 2380 Washington Blvd

Ogden, UT 84401 Chris Crockett

<u>12.1.13.1.</u> **Effectiveness of Notice.** Except as otherwise provided in this ARMDA, each Notice shall be effective and shall be deemed delivered on the earlier of:

12.1.1.13.1.1. Hand Delivery. The day it is delivered personally or by courier service.

<u>12.1.2.13.1.2.</u> Electronic Delivery. Its actual receipt if delivered electronically by email provided that a copy of the email is printed out in physical form and mailed or personally delivered as set forth herein on the same day and the sending party has an electronic receipt of the delivery of the Notice. If the copy is not sent on the same day, then notice shall be deemed effective the date that the mailing or personal delivery occurs.

12.1.3.13.1.3. *Mailing*. On the day the Notice is postmarked for mailing, postage prepaid, by First Class or Certified United States Mail and actually deposited in or delivered to the United States Mail. Any party may change its address for Notice under this ARMDA by giving written Notice to the other party in accordance with the provisions of this Section.

43.14. Administrative Modifications.

<u>13.1.14.1.</u> **Allowable Administrative Applications:** The following modifications to the applicability of this ARMDA may be considered and approved by the Administrator.

#3.1.1.14.1.1. *Infrastructure*. Modification of the location and/or sizing of the infrastructure for the Project that does not materially change the functionality of the infrastructure.

13.1.2.14.1.2. Minor Amendment. Any other modification deemed to be a minor routine and

uncontested modification by the Administrator. An allowable minor modification shall NOT include changes in uses, minimum size of lots, or Maximum RDUs.

- <u>13.2.14.2.</u> **Application to Administrator.** Applications for Administrative Modifications shall be filed with the Administrator.
- 433.14.3. Administrator's Review of Administrative Modification. The Administrator shall consider and decide upon the Administrative Modification within a reasonable time not to exceed forty- five (45) days from the date of submission of a complete application for an Administrative Modification. If the Administrator approves the Administrative Modification, the Administrator shall record notice of such approval against the applicable portion of the Property in the official County records.
 - 13.3.1.14.3.1. *Referral as Amendment.* The Administrator may determine that any proposed Administrative Modification should be processed as an Amendment pursuant to Section 17.
 - 14.4. Appeal of Administrator's Denial of Administrative Modification. If the-
- Administrator denies any proposed Administrative Modification, the Applicant may process the proposed Administrative Modification as a Modification Application.
- <u>14.15.</u> Amendment. Except for Administrative Modifications, any application for future amendments to this ARMDA shall be considered as Modification Applications subject to the following processes.
- - <u>14.2.15.2.</u> **Modification Application Contents.** Modification Applications shall:
 - 142.1.15.2.1. *Identification of Property*. Identify the property or properties affected by the Modification Application.
 - <u>1422-15.2.2.</u> *Description of Effect.* Describe the effect of the Modification Application on the affected portions of the Project.
 - <u>14.2.3.15.2.3.</u> *Identification of Non-County Agencies.* Identify any Non-County agencies potentially having jurisdiction over the Modification Application.
 - 14.2.4.15.2.4. *Map.* Provide a map of any affected property and all property within three hundred feet (300') showing the present or Intended Uses of all such properties.
- <u>143-15.3.</u> **Fee.** Modification Applications shall be accompanied by a fee as adopted by the County and as amended from time to time.
- <u>14.4-15.4.</u> County Cooperation in Processing Modification Applications. The County shall cooperate reasonably in promptly and fairly processing Modification Applications.
 - 14.5.15.5. Planning Commission Review of Modification Applications.
 - 14.5.1.15.5.1. *Review.* All aspects of a Modification Application required by law to be reviewed by the Planning Commission shall be considered by the Planning Commission as soon as reasonably possible in accordance with the County's Vested Laws in light of the nature and/or complexity of the Modification Application and based on the ongoing workload of the applicable reviewers.
 - 14.5.2.15.5.2. Recommendation. The Planning Commission's vote on the Modification

Application shall be only a recommendation and shall not have any binding or evidentiary effect on the consideration of the Modification Application by the Commission

- <u>14.6.15.6.</u> **Commission Review of Modification Application.** After the Planning Commission, if required by law, has made or been deemed to have made its recommendation for the Modification Application, the Commission shall consider the Modification Application.
- the Modification Application, the Commission objects to the Modification Application, the Commission objects to the Modification Application, the Commission shall provide a written determination advising the Applicant of the reasons for denial, including specifying the reasons the County believes that the Modification Application is not consistent with the intent of this ARMDA and/or the County's Vested Laws (or, only to the extent permissible under this ARMDA, the County's Future Laws).
- <u>14.8.]5.8.</u> **Disputes.** Any dispute regarding this section shall be resolved pursuant to the Dispute Resolution Processes.
- 45-16. **Estoppel Certificate.** Upon twenty (20) days prior written request by Master Developer or a Subdeveloper, the County will execute an estoppel certificate to any third party certifying that Master Developer or a Subdeveloper, as the case may be, at that time is not in default of the terms of this Agreement.
- 46.17. Attorney's Fees. In addition to any other relief, the prevailing Party in any action, whether at law, in equity or by arbitration, to enforce any provision of this ARMDA shall be entitled to its costs of action including a reasonable attorneys' fee. This shall not apply to mediation in accordance with Section 14.2.
- 47-18. **Headings.** The captions used in this ARMDA are for convenience only and are not intended to be substantive provisions or evidence of intent.
- 18.19. No Third-Party Rights/No Joint Venture. This ARMDA does not create a joint venture relationship, partnership or agency relationship between the County, and Master Developer. Further, the Parties do not intend this ARMDA to create any third-party beneficiary rights. The Parties acknowledge that this ARMDA refers to a private development and that the County has no interest in, responsibility for or duty to any third parties concerning any improvements to the Property unless the County has accepted the dedication of such improvements at which time all rights and responsibilities, except for warranty bond requirements under County's Vested Laws and as allowed by State law, for the dedicated public improvement shall be the County's.
- 19.20. Assignability. The rights and responsibilities of Master Developer under this ARMDA may be assigned in whole or in part by Master Developer with the consent of the County as provided herein.
- 49.1.20.1. Sale of Lots. Master Developer's selling or conveying lots in any approved Subdivision or Parcels to builders, users, or Subdevelopers, shall not be deemed to be an "assignment" subject to the above-referenced approval by the County unless specifically designated as such an assignment by Master Developer.
- Related Entity. Master Developer's transfer of all or any part of the Property to any entity "related" to any Master Developer (as defined by regulations of the Internal Revenue Service), Master Developer's entry into a joint venture for the development of the Project or Master Developer's pledging of part or all of the Project as security for financing shall also not be deemed to be an "assignment" subject to the above-referenced approval by the County unless specifically designated as such an assignment by Master Developer. Master Developer shall give the County Notice of any event specified in this sub-section within ten (10) days after the event has occurred. Such Notice shall include providing the County with all necessary contact information for the newly responsible party.
- 193.20.3. Notice. Master Developer shall give Notice to the County of any proposed assignment and provide such information regarding the proposed assignee that the County may reasonably request in making the evaluation permitted under this Section. Such Notice shall include providing the County with all necessary contact

information for the proposed assignee.

- 19.4.20.4. **Time for Objection.** Unless the County objects in writing within ten (10) business days of notice, the County shall be deemed to have approved of and consented to the assignment.
- 2.1.20.5. Partial Assignment. If any proposed assignment is for less than all of Master Developer's rights and responsibilities, then the assignee shall be responsible for the performance of each of the obligations contained in this ARMDA to which the assignee succeeds. Upon any such approved partial assignment, Master Developer shall be released from any future obligations as to those obligations which are assigned but shall remain responsible for the performance of any obligations that were not assigned.
- reasonably satisfied of the assignee's financial ability to perform the obligations of Master Developer proposed to be assigned or there is an existing breach of a development obligation owed to the County by the proposed assignee or related entity that has not either been cured or in the process of being cured in a manner acceptable to the County. The County may also deny any proposed assignment if the proposed assignee has a documented record of failing to perform on any other development projects in the County or elsewhere.
- <u>19.6.20.7.</u> **Dispute Resolution.** Any dispute regarding this section shall be resolved pursuant to the Dispute Resolution Processes.
- <u>19.7-20.8.</u> Assignees Bound by ARMDA. Any assignee shall consent in writing to be bound by the assigned terms and conditions of this ARMDA as a condition precedent to the effectiveness of the assignment.
- <u>20.21.</u> <u>Binding Effect.</u> If Master Developer sells or conveys Parcels of lands to Subdevelopers or related parties, the lands so sold and conveyed shall bear the same rights, privileges, Intended Uses, configurations as are applicable to such Parcel and be subject to the same limitations and rights of the County as when owned by Master Developer and as set forth in this ARMDA without any required approval, review, or consent by the County except as otherwise provided herein. Except as otherwise stated in this ARMDA, such Subdevelopers and related parties shall be subject to the same obligations as Master Developer would be if the sale or conveyance had not occurred.
- 2+.22. **No Waiver.** No waiver of any of the terms of this Agreement shall be valid unless in writing and expressly designated as such. Any forbearance or delay on the part of either party in enforcing any of its rights as set forth in this Agreement shall not be construed as a waiver of such right for such occurrence or any other occurrence. Any waiver by either party of any breach of any kind or character whatsoever by the other shall not be construed as a continuing waiver of, or consent to any subsequent breach of this Agreement.
- 22.23. **Further Documentation.** This ARMDA is entered into by the Parties with the recognition and anticipation that subsequent agreements implementing and carrying out the provisions of this ARMDA may be necessary. The Parties shall negotiate in good faith with respect to all such future agreements.
- 23.24. Severability. If any provision of this ARMDA is held by a court of competent jurisdiction to be invalid for any reason, the Parties consider and intend that this ARMDA shall be deemed amended to the extent necessary to make it consistent with such decision and the balance of this ARMDA shall remain in full force and affect.
- 24.25. Force Majeure. Any prevention, delay or stoppage of the performance of any obligation under this Agreement which is due to strikes, labor disputes, inability to obtain labor, materials, equipment or reasonable substitutes therefor; acts of nature, governmental restrictions, regulations or controls, judicial orders, enemy or hostile government actions, wars, civil commotions, fires or other casualties or other causes beyond the reasonable control of the Party obligated to perform hereunder shall excuse performance of the obligation by that Party for a period equal to the duration of that prevention, delay or stoppage.

- <u>25.26.</u> <u>Time is of the Essence</u>. Time is of the essence to this ARMDA, and every right or responsibility shall be performed within the times specified.
- <u>26.27.</u> Appointment of Representatives. To further the commitment of the parties to cooperate in the implementation of this ARMDA, the County and Master Developer each shall designate and appoint a representative to act as a liaison between the County and its various departments and Master Developer. The initial representative for the County shall be the Planning Division Director. The initial representative for Master Developer shall be Lewis Homes, Inc. The Parties may change their designated representatives by Notice. The representatives shall be available at all reasonable times to discuss and review the performance of the Parties to this ARMDA and the development of the Project.
- 27.28. **Rights of Access.** The County Engineer and other representatives of the County shall have a reasonable right of access to the Property, and all areas of development or construction done pursuant to this ARMDA during development and construction, to inspect or observe the work on the improvements and to make such inspections and tests as are allowed or required under the County regulations.
- 28-29. **Mutual Drafting.** Each party has participated in negotiating and drafting this ARMDA and therefore no provision of this ARMDA shall be construed for or against either party based on which party drafted any particular portion of this ARMDA.
- <u>49,30.</u> Applicable Law. This ARMDA is entered into in Weber County in the State of Utah and shall be construed in accordance with the laws of the State of Utah irrespective of Utah's choice of law rules.
- <u>30.31.</u> **Venue.** Any action to enforce this ARMDA shall be brought only in the Second District Court for the State of Utah, Utah County.
- 3+32. Entire Agreement. This ARMDA, and all Exhibits thereto, is the entire agreement between the Parties and may not be amended or modified except either as provided herein or by a subsequent written amendment signed by all Parties.
- **22.33. Conflicts.** The County's Vested Laws shall apply to each Development Application except as the County's Vested Laws are expressly modified by this ARMDA (including any written provision in all exhibits thereto). For any conflict between Exhibits B FE and this ARMDA, this ARMDA shall prevail. For any conflict between Exhibits B FE and each other, the most restrictive for Master Developer shall apply. The Parties agree that the graphic depiction of the Project provided in Exhibits B FE are conceptual in nature designed to illustrate the general layout and configuration of the Project's streets, clusters of lots, trails, open spaces, and other amenities to which Master Developer shall be entitled. By nature of being conceptual, these exhibits may not show all specifics necessary for the Project to comply with all County's Vested Laws, which shall not be interpreted to be an exception to County's Vested Laws.
- 33.34. Recordation and Running with the Land. This ARMDA shall be recorded in the chain of title for the Property. This ARMDA shall be deemed to run with the land.
- 34.35. **Enforcement.** The Parties agree that a violation of this agreement constitutes a violation of the County's Vested Laws and the County shall have all enforcement remedies therein at its disposal; and that a violation of the County's Vested Laws constitutes a violation of this agreement and the County shall have all enforcement remedies herein at its disposal.
- 35.36. Authority. The Parties to this ARMDA each warrant that they have all of the necessary authority to execute this ARMDA. Specifically, on behalf of the County, the signature of the Commission Chair of the County is affixed to this ARMDA lawfully binding the County pursuant to Ordinance No.

_____ adopted by the County Commission on May ___, 2025.

	IN WITNESS WHEREOF, the duly authorized representatives as of	parties hereto have executed this Agreement by and the day and year first herein above written.	through their respective,	
23		33		

TABLE OF EXHIBITS

Exhibit "A" Legal Description of Thethe Property

Exhibit "B" Master Plan
Exhibit "C" PTOS Plan

Exhibit "D" Technical Guidelines
Exhibit "E" Design Guidelines
Exhibit "F" County Vested Laws

[signatures on following pages]

35

COUNTY	
Weber COUNTY	
	_ _
, Commission Chair	
ATTEST	
, County Clerk	'Auditor
Office of the County Attorney	
Approved as to form and legality	
COUNT	Y ACKNOWLEDGMENT
STATE OF UTAH)	
:ss	
COUNTY OF WEBER)	
is the Chairman of the County Cor	25, personally appeared before me Sharon Bolos duly sworn, did say that shehe nmission of Weber County, a political subdivision of the State of Utah and that authorized by the County pursuant to an Ordinance adopted at a lawful meeting
	NOTARY PUBLIC
	36

MASTER DEVELOPER
CODADE DANGWA CAN ODEGE AND
COBABE RANCH EAGLE CREST, LLC A Utah limited liability company
, Manager
WIGHTEN DEVINE ON A CONTROL OF THE C
MASTER DEVELOPER ACKNOWLEDGMENT
STATE OF UTAH)
:ss COUNTY OF WEBER)
COUNT OF WEBER
On the day of May, 2025, personally appeared before me duly sworn, did say that he is the Manager of Cohabe Ranch Eagle Crest, LLC, a Utah limited liability company and that the foregoing
Manager of Cobabe Ranch Eagle Crest, LLC, a Utah limited liability company and that the foregoing instrument was duly authorized by the company at a lawful meeting held by authority of its operating agreement and signed in behalf of said company.
NOTARY PUBLIC
37

EXHIBIT A

LEGAL DESCRIPTION OF PROPERTY

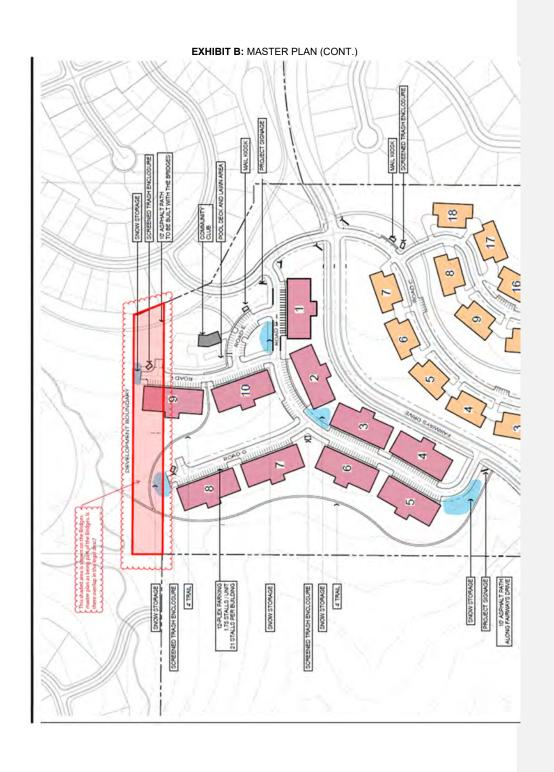
Boundary Description (220150090)

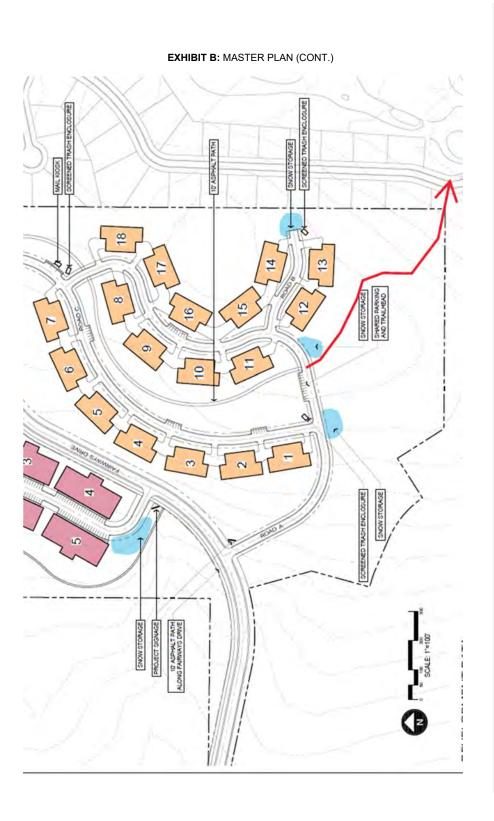
١

A PART OF THE NORTHEAST QUARTER OF SECTION 27, TOWNSHIP 7 NORTH, RANGE 1 EAST, OF THE SALT LAKE BASE AND MERIDIAN. BEGINNING AT NORTHEAST CORNER OF SAID QUARTER SECTION; RUNNING THENCE ALONG THE EAST LINE OF SAID QUARTER SECTION SOUTH 0°20'34" WEST 2117.87 FEET TO THE NORTHERN BOUNDARY LINE OF PATIO SPRINGS UNIT 1: THENCE ALONG SAID NORTHERN BOUNDARY LINE NORTH 89°38'30" WEST 739.99 FEET TO THE NORTHERLY BOUNDARY OF EAGLE RIDGE CLUSTER SUBDIVISION PHASE 4; THENCE ALONG SAID NORTHERLY BOUNDARY OF EAGLE RIDGE CLUSTER SUBDIVISION PHASE 4 FOLLOWING TWO (2) COURSES; (1) NORTH 32*26'24" WEST 185.79 FEET; (2) SOUTH 57*35'00" WEST 157.71 FEET TO THE NORTHERLY BOUNDARY OF EAGLE RIDGE CLUSTER SUBDIVISION PHASE 5; THENCE ALONG SAID NORTHERLY BOUNDARY OF EAGLE RIDGE CLUSTER SUBDIVISION PHASE 5 FOLLOWING FOUR (4) COURSES; (1) ALONG THE ARC OF A 329.99 FOOT RADIUS CURVE TO THE LEFT 184.03 FEET, HAVING A CENTRAL ANGLE OF 31"57'06" WITH CHORD BEARING NORTH 50°46'25" WEST 181.65 FEET; (2) NORTH 66°44'58" WEST 112.60 FEET; (3) ALONG THE ARC OF A 329.99 FOOT RADIUS CURVE TO THE LEFT 59.57 FEET, HAVING A CENTRAL ANGLE OF 10°20'36" WITH A CHORD BEARING NORTH 71°55'16" WEST 59.49 FEET; (4) NORTH 15°23'05" EAST 203.17 FEET; THENCE NORTH 15°21'56" WEST 220.64 FEET; THENCE ALONG THE ARC OF A 590.00 FOOT RADIUS CURVE TO THE RIGHT 279.01 FEET, HAVING A CENTRAL ANGLE OF 27*05'42" WITH A CHORD BEARING SOUTH 88°10'56" WEST 276.42 FEET: THENCE NORTH 78°16'13" WEST 366.24 FEET; THENCE ALONG THE ARC OF A 2500.00 FOOT RADIUS CURVE TO THE LEFT 488.75 FEET, HAVING A CENTRAL ANGLE OF 11°12'05" WITH A CHORD BEARING NORTH 83°52'16" WEST 487.97 FEET; THENCE NORTH 89°28'18" WEST 231.24 FEET; THENCE NORTH 0°23'31" EAST 23.88 FEET; THENCE SOUTH 89°22'31" EAST 1317.16 FEET: THENCE NORTH 0°22'10" EAST 1337.50 FEET TO THE NORTH LINE OF SAID QUARTER SECTION: THENCE ALONG SAID NORTH LINE SOUTH 89°27'39" EAST 1316.19 FEET TO THE POINT OF BEGINNING. CONTAINING 63.69 ACRES MORE OR LESS. LESS AND EXCEPTING THAT PORTION OF THE NORTHEAST QUARTER OF SECTION 21, TOWNSHIP7 NORTH, RANGE 1 EAST, SALT LAKE BASE & MERIDIAN, LOCATED IN THE COUNTY OF WEBER, STATE OF UTAH, DESCRIBED AS FOLLOWS: COMMENCING AT THE NORTHEAST CORNER OF SAID SECTION 21, THENCE SOUTH 00°20'47" WEST 2067.06 FEET ALONG THE EASTERLY LINE OF SAID SECTION 21, THENCE SOUTH 90"00"00" WEST 640.98 FEET TO THE TRUE POINT OF BEGINNING, THENCE SOUTH 54°32'05" WEST 44.00FEET, THENCE NORTH 35°27'55" WEST 64.00 FEET, THENCE NORTH 54°32'05" EAST 44.00 FEET, THENCE SOUTH 35°27'55" EAST 64.00FEET TO THE POINT OF BEGINNING. CONTAINING 66.63 ACRES MORE OR LESS.

EXHIBIT B: MASTER PLAN SNOW STORAGE SCREENED TRACH ENCLOSURE 4 TRAL MALKOOK PROJECT SIGNAGE SNOW STORAGE SNOW STORAGE & TRAL SNOW STORAGE PROJECT SIGNAGE SCREENED TRACH ENCLOSURE DEVELOPMENT DATA DEVELOPMENT BOUNDARY AREA 56.25 ACRES PROPOSED UNITS 101 UNITS 12-PLEX TOWNHOMES 120 UNITS 72 UNITS NOTE: SITE DESIGN, AMENITIES ROAD ALIGNMENTS AND LOT LINES ARE ALL CONCEPTUAL AND SUBJECT TO CHANGE BASED ON FINAL ENGINEERING AND CONSTRUCTION **EXHIBIT B** MASTER PLAN **EAGLE CREST** MASTER PLAN EX. B

WEBER COUNTY, UTAH





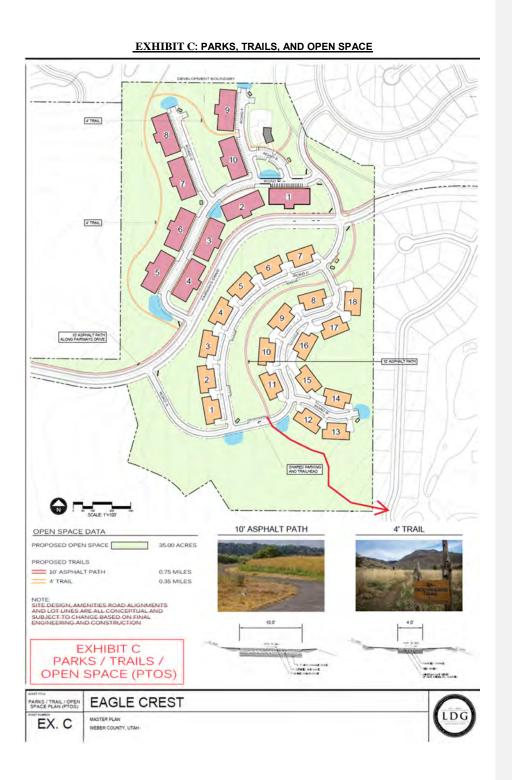



EXHIBIT D: TECHNICAL STANDARDS



NOTE:
ALL DEPTH STANDARDS ARE MINIMUM AND MORE CAN BE REQUIRED BASED ON GEOTECHNICAL REPORT

50' ROW - TYPICAL PRIVATE ROADWAY

NOT TO SCALE

ROAD PROFILES

NOT TO SCALE

EXHIBIT E

DESIGN GUIDELINES AND INTENDED USES

Intended Uses Table

The following table displays the uses permitted, conditionally permitted, or not permitted in the Project. The letter "P" indicates a permitted use. The letter "C" indicates a use that requires a conditional use permit, as governed by Title 108, Chapter 4. The letter "N" indicates a use that is prohibited. Any use not listed is prohibited. A use listed is a main use, unless listed in the "accessory uses" part of the table. Codes listed in the Special Provisions column reference County's Vested Laws. The "Townhomes" column applies to land uses within the area depicted on the Master Plan for Townhomes, and the "Single-Family Dwellings" column applies to the land uses within the area depicted on the Master for Single-Family Dwellings.

Uses	Special Provisions					
ACCESSORY USES						
Accessory building, accessory						
and incidental to the use of a main	Р					
building.						
Accessory dwelling unit.	N	See Title 108, Chapter 19.				
Accessory use, accessory and incidental to the main use.	Р					
Home occupation, accessory to a	Р	See Title 108, Chapter 13.				
residential use.		See Tille 100, Chapter 13.				
Household pets, accessory to a	Р					
residential use.	· ·					
Parking lot, accessory to a main	Р					
use allowed in the zone.	·					
Private park, playground or		May include clubhouse, pool,				
recreation area, accessory to	Р	and related uses. No privately				
residential uses in the Project.		owned commercial park or amusement business.				
	RESIDENTIAL USES	amusement business.				
Only allowed north of Fairways						
Condominium.	Р	Drive.				
Townhome.	Р	Only allowed South of Fairways				
Townhome.	P	Drive.				
		See Title 108, Chapter 11.				
Short-term rental.	<u>PN</u>	Minimum of three overnight				
		stays per rental.				
RECREATIONAL NONCOMMERCIAL USES						
Public park, recreation grounds		To be owned and operated by a				
and associated buildings.	Р	public entity, and constructed to				
the standards of the						
UTILITY USES Public utility substations.						
Water storage reservoir, when	С					
developed by a utility service	N	See Title 108, Chapter 10.				
provider.	14	occ rue 100, Onapiei 10.				
TEMPORARY CONSTRUCTION USES						
Materials processing.	P	See standards below.				
Mass grading.	Р	See standards below.				

Uses		Special Provisions
Temporary construction building.	Р	The building or use shall be removed upon completion or abandonment of the construction work. Duration of use shall not exceed 24 months.

Site Development Standards

Standar	Special Provisions	
Lot Area:	Per Master Plan Layout	•
Lot Width:	Per Master Plan Layout	
Setbacks:		
Front Yard Setback:	15 Feet	
Side Yard Setback:	8 Feet	Accessory buildings: 1 foot if located at least six feet in rear of main building.
Side Yard Setback for Corner Lot's Side Facing Street:	15 Feet	
Rear Yard Setback:	20 Feet	Accessory buildings: 1 foot, except 10 feet when on a corner Lot and adjacent to the adjoining Lot's front-yard.
Minimum Distance Between Main Buildings	15 Feet	
Building Height:	Minimum: One Story. Maximum: 35 Feet.	Accessory building max: 25 feet.
Lot Coverage:	60 Percent	The remaining 40 percent shall be left in green space.

Minimum Standards for Mass Grading and Materials Processing

Mass grading and materials processing is a permitted use requiring a land use permit provided compliance with the following minimum standards and regulations. Otherwise, both shall require a conditional use permit. Violation of a land use permit issued under these provisions constitutes a violation of this agreement. "The work" as used in the following means mass grading or materials processing.

- Application Submittal Requirements:
 - Grading and drainage plans, illustrating existing topography and the proposed pre-development rough topography using no greater than two-foot topographic contours.
 - The plan shall show the dirt and mud knock off area and vehicle wash facility, as further described below.
 - o Dust mitigation plan.
 - Revegetation plan and financial assurance necessary to execute the revegetation plan.
 - A means of ensuring that Highway 158's pathway remains open and passable to the minimum standards of the Americans with Disabilities Act throughout the duration of the work.

Approval Standards

- No excavation, grading, or extraction shall occur below the development's intended rough grade.
- No sales to any party of excavated materials shall occur.
- o The dust mitigation plan shall be implemented. The dust mitigation shall be in accordance with best practices and, at a minimum, provide for the following:
 - Water truck or other reasonably simple means of ground-surface moistening.
 - Routine watering schedule.
 - A commitment to control airborne dust from the site immediately after gaining knowledge
 of it.
 - Ground coverings of disturbed areas or other reasonable means of keeping dust from becoming airborne.
- There shall be a dirt and mud knock off area where vehicles will be exiting the site along with a
 vehicle wash facility. All vehicles must be sprayed down before entering a public ROW.
- O Applicant or operator shall take all precautions necessary to minimize dirt and mud from being tracked onto the public right-of-way. If dirt or mud is tracked onto the public right-of-way, the applicant or operator shall clean off the roadway immediately after gaining knowledge it. If this requires specialty equipment or vehicles, such as a street sweeper, applicant or operator shall have such equipment or vehicles on standby within three miles of the site to help facilitate immediate cleanup.
- Noxious weeds shall be removed from the site prior to any significant grading work, and the site shall remain free of noxious weeds throughout the work.
- Hours of operation shall be limited to 8AM to 6PM, Monday through Saturday.
- o A 6-foot berm shall be placed around the perimeter of the processing site.
- o Haul trucks leaving the site shall be limited to no more than seven per hour.
- Before any on-site processing begins, any public rights-of-way to be used for transportation of the processed material shall be videoed and submitted to the County for storage. All material wear and tear that did not exist at the commencement of the work, as clearly evidenced in the video, and that is not related to other typical traffic from the area, shall be promptly repaired by Master Developer either at the conclusion of the operations, or at any time requested by the County due to excessive damage, and before any financial assurance collected for the work or for the development is released.
- The on-site processing shall be allowed for a period of up to ninety (90) days which shall be automatically extended for another 90 days if Master Developer is not in default of the ARMDA including these specific requirements.
- At the completion of the work, all areas of disturbed earth that is not a part of the Project's improvements shall be hydroseeded with a native grassy seed mix covered with straw mats in accordance with best practices.

Building and Other Site Architectural and Design Standards

Buildings.

Buildings in the Project shall use the materials and colors represented in the following example images. While each building's actual layout and configuration may be different, each shall employ the architectural styling elements presented in the following example images.











EAGLE CREST ARCHITECTURAL CONCEPT

EXHIBIT F: ZONING MAP

Note: In addition to the base zoning shown on the map below, the entire property is also in the Master Planned Development Overlay Zone (MPDOZ)

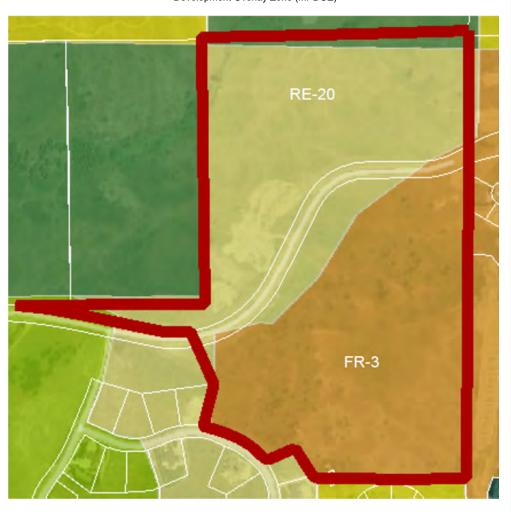


EXHIBIT G: COUNTY VESTED LAWS	
(Starts on following page)	

When recorded, return to:
Wolf Creek Resort Holdings, LLC
3718 N Wolf Creek Drive
Eden, UT 84310

For recorder's use only

DEVELOPMENT AGREEMENT

Between

WEBER COUNTY, UTAH

And

Wolf Creek Resort Holdings, LLC
WCU, LLC
Wolf Creek Exchange, LLC
Eagle Crest, LLC
Cobabe Ranch, LLC
Elkhorn, LLC
Wolfgange E. Korndoerfer Trust

Table of Contents

		<u>Page</u>
1.	Effective Date / Initial Term & Extension Terms / Termination	. 2
2.	Definitions and Interpretation	. 3
3.	Rezoning and Density Transfer	4
4.	Projects	. 5
5.	Project Areas	5
6.	Project Developers	. 6
7.	Project Descriptions	6
8.	Development Standards	9
9.	Vesting	9
10.	Default and Remedies	11
11.	Independent Application of Agreement to Each Project	12
12.	Amendments	12
13.	Termination of Agreement	13
14.	Notices	13
15.	General Provisions	14

List of Exhibits

Exhibit A: Zoning Map

Exhibit B: Density Transfer Map

Exhibit C: The Exchange Site Plan

Exhibit D: The Exchange Architectural Depictions

Exhibit E: Commercial Valley Resort Recreation Zone (CVR-1) Ordinance

Exhibit F: Eagle Crest Site Plan

Exhibit G: Eagle Crest Architectural Depictions

Exhibit H: Forest Residential Zone (FR-3) Ordinance

Exhibit I: Cobabe Ranch Townhomes Site Plan

Exhibit J: Cobabe Ranch Townhomes Architectural Depictions

Exhibit K: Cobabe Ranch Single-Family Homes Site Plan

Exhibit L: Cobabe Ranch Single-Family Homes Architectural Depictions

Exhibit M: Residential Estate Zones (RE-15/RE-20) ordinance

Exhibit N: Burdened Parcels

DEVELOPMENT AGREEMENT

THIS DEVELOPMENT AGREEMENT ("Agreement") is made and entered into as of the day
of, 2023, by and between Weber County, a political subdivision of the State of Utah (the
"County") and Wolf Creek Resort Holdings, LLC, a Utah limited liability company ("WCH"), WCU, LLC, a
Utah limited liability company (" <u>WCU</u> "), Wolf Creek Exchange, LLC, a Utah limited liability company
(" <u>WCE</u> "), Eagle Crest, LLC, a Utah limited liability company (" <u>EC</u> "), Cobabe Ranch, LLC a Utah limited
liability company (" <u>CR"</u>), Elkhorn, LLC (" <u>Elkhorn</u> "), and the Wolfgange E. Korndoerfer Trust (" <u>WKT</u> ").
WCH, WCU, WCE, EC, CR, Elkhorn and WKT are collectively referred to in this Agreement as the
"Developer Parties." The County and the Developer Parties are individually referred to as a "Party" and
collectively referred to as the "Parties."

RECITALS

- A. The Developer Parties desire and intend to implement a master concept development plan ("<u>Plan</u>") for certain parcels of land ("<u>Parcels</u>") located in the unincorporated area of Weber County known as Eden.
- B. The Developer Parties' implementation of the Plan will require (A) rezoning of certain Parcels ("Zone Changes"), and (B) transfer and reallocation of the maximum number (*i.e.* density) of residential dwelling units ("Units") that may be constructed on the Parcels ("Density Transfer").
- C. As more particularly set forth in this Agreement, the Zone Changes will cause certain Parcels zoned as Forest Residential Zone FR-3, Residential Estates Zone RE-20, Residential Estates Zone RE-15, Commercial Valley Resort Recreation Zone CVR-1, Agricultural Valley AV-3, and Forest Zone F-5 (the "Prior Zones") to be subject to a Master Planned Development Overlay Zone ("MPDOZ") and/or Open Space Zone O-1 (the "New Overlay Zones").
- D. The County and Wolf Creek Properties, L.C., a Utah limited liability company (the "<u>Original Developer</u>") entered into that certain Zoning Development Agreement dated October 11, 2002, which was recorded in the Weber County Recorder's Office on October 22, 2002, in Book 2276 beginning at Page 990, as Entry No. 1883524 (the "<u>Original Development Agreement</u>").
- E. The purpose of the Original Development Agreement was to, among other matters, allocate the available density of Units for development of the Wolf Creek Resort (the "Resort") based upon zoning classifications and available acreage within each zone.
- F. The Original Development Agreement was amended by that certain Agreement Amending and Clarifying the Weber County Zoning Development Agreement for the Wolf Creek Resort dated March 22, 2016, which was recorded in the Weber County Recorder's Office on March 23, 2016, as Entry No. 2784398 (the "Amending and Clarifying Agreement").
- G. The purpose of the Amending and Clarifying Agreement was to, among other matters, amend and clarify certain provisions of the Original Development Agreement in order to assign available density entitlements for undeveloped areas of the Resort.
- H. The Parties have agreed to enter into this Agreement in order to memorialize certain Zone Changes and Density Transfers as needed to properly implement the Plan.

NOW, THEREFORE, in consideration of the mutual covenants contained herein, and other good and valuable consideration, the receipt and sufficiency of which is hereby acknowledged, the Parties hereby agree to the following:

AGREEMENT

1 Effective Date / Initial Term & Extension Terms / Termination.

- **1.1 Effective Date.** This "<u>Effective Date</u>" of this Agreement shall be the date this Agreement has been recorded in the Weber County Recorder's Office against each of the Burdened Parcels, as required under Section 15.15, below.
- **1.2 Initial Term.** The "<u>Initial Term</u>" of this Agreement shall commence on the Effective Date and continue until December 31, 2038, unless terminated earlier as set forth in this Agreement. The Initial Term and each Extension Term (as defined under <u>Section 1.3</u>, below) shall be individually and collectively referred to as the "<u>Term</u>" of this Agreement.
- **1.3 Extension Terms.** The Term of this Agreement shall automatically extend for successive five (5) year periods (each such five-year period is referred to herein as an "Extension Term") immediately upon the end of the Initial Term, and each and every Extension Term thereafter.
- **1.4 County Election Not to Renew.** No later than one (1) year prior to the expiration of the Initial Term, or any given Extension Term, The County may deliver to the Project Developer(s) of any given Project(s) written notification that the County has elected not to renew this Agreement with regard to such Project(s).
- **1.5 Termination (Individual Projects).** This Agreement shall terminate with regard to any particular Project if either of the following occurs:
 - (a) the Project Developer(s) of such Project default under any provision of this Agreement and such default is not remedied per <u>Section 10</u> of this Agreement; or
 - (b) the County and the Project Developer(s) of such Project mutually agree to terminate this Agreement pursuant to a written notice of termination that is recorded solely against the Project Areas upon which such terminated Project is located.

The termination of this Agreement with regard to any particular Project, or with regard more than one but less than all of the Projects, shall not terminate this Agreement with regard to any other Projects.

Aside from the County's right to elect not to renew this Agreement, as set forth under <u>Section 13</u>, below, this Agreement may be terminated, in its entirety and with regard to all of the Projects, only by a written termination that has been (A) signed by all of the Parties to this Agreement, including the County and each Developer Party, and (B) recorded against all of the Burdened Parcels.

- **1.6 Expiration or Termination.** The expiration or termination of this Agreement with regard to any particular Project shall result in the reversion of the Project Area(s) upon which such Project is located, or was intended to be located, back to the rights, standards, and regulations of the underlying zones, including the reversal of any Zone Changes and Density Transfer associated with such Project Areas. At that time, any established nonconforming right may continue as provided by law, but no new right may be established unless it complies with the underlying zone.
- **1.7 Term of Agreement Related to Ongoing Performance Responsibilities.** The Term of this Agreement as it relates to the Project Developers' ongoing operations, performance, or maintenance responsibilities regarding their particular Project shall not terminate or expire unless authorized in writing by County.

2. Definitions and Interpretation.

For purposes of this Agreement, the following terms, phrases, words, and their derivations shall have the meaning given herein where capitalized. Words not defined herein shall have their ordinary and common meaning. When not inconsistent with the context, words used in the present tense include the future, words in the plural number include the singular number, words in the singular number include the plural number, and the use of any gender shall be applicable to all genders whenever the sense requires. The words "shall" and "will" are mandatory and the word "may" is permissive. References to governmental entities (whether persons or entities) refer to those entities or their successors in authority. If specific provisions of law referred to herein are renumbered, then the reference shall be read to refer to the renumbered provision.

- **2.1 Agreement.** "Agreement" means this Development Agreement between the County and Developer Parties, as approved by the Board of County Commissioners, and executed by the undersigned.
- **2.2** County. "County" means Weber County, Utah.
- 2.3 Developer Parties. "Developer Parties" collectively means Wolf Creek Resort Holdings, LLC, a Utah limited liability company ("WCH"), WCU, LLC, a Utah limited liability company ("WCU"), Wolf Creek Exchange, LLC, a Utah limited liability company ("WCE"), Eagle Crest, LLC, a Utah limited liability company ("EC"), Cobabe Ranch, LLC a Utah limited liability company ("CR"), Elkhorn, LLC ("Elkhorn"), and the Wolfgange E. Korndoerfer Trust ("WKT"), or any of their successors or assigns.
- **2.4 Development Standards.** "Development Standards" means the requirements for each Project set forth under <u>Section 8</u> of this Agreement.
- **2.5 Effective Date.** "Effective Date" has the meaning set forth under <u>Subsection 1.1</u> of this Agreement.
- 2.6 Force Majeure Event. "Force Majeure Event" means any event beyond the reasonable control of the affected Party that prevents or delays the performance by such Party of any obligation arising under this Agreement, including, for example, but without limitation, the following occurrences or events: condemnation; expropriation; plague; drought; landslide; tornado; flood; lightning; earthquake; fire; explosion; epidemic; quarantine; war (declared or undeclared), terrorism or other armed conflict; material physical damage to any Project caused by third parties; riot or similar civil disturbance or commotion; other acts of God; blockade; insurrection, riot or revolution; sabotage or vandalism; embargoes; and, actions of a governmental or judicial authority.
- **2.7** Parties. "Parties" collectively means and refers to the County and the Developer Parties.
- **2.8 Project(s).** "Project(s)" refers to each or all of the Projects described under <u>Section 4</u> of this Agreement, including The Exchange, Eagle Crest, and Cobabe Ranch.
- **2.9 Project Area(s).** "Project Area(s)" mean the area(s) upon which any particular Project is or will be developed. Such areas are identified as AREA "A" through AREA "I" on the Zoning Map attached to and made part of this Agreement as *Exhibit "A"*.
- 2.10 Project Developer(s). "Project Developer(s)" means and refers to the Developer Party (or Developer Parties) responsible for the development of any particular Project that is governed by this Agreement. The Project Developer(s) of any such Project solely include(s) the Developer Party (or Developer Parties) that own(s) the Project Area(s) upon which such Project will be developed. Section 6, below, identifies the Project Developer(s) of each Project as of the Effective Date of this Agreement.
- **2.11 Routine and Uncontested.** "Routine and Uncontested" means simple and germane to any particular Project, or the Project Area(s) on which such Project is located, having very little chance of effect on the character of the Project Area, and not anticipated to generate concern from the public.

3. Rezoning and Density Transfer.

Zone Changes. Each of the Zone Changes are identified on the map attached to and made part of this Agreement as *Exhibit "A"* (the "Zoning Map"). Page 1 of the Zoning Map shows the existing zones. Each new zone or overlay zone, as applicable, is identified on the labels for each of the Project Areas, as shown on Page 2 of the Zoning Map. The following table ("Zone Change Table") further details each Zone Change, including the Project Areas, the Weber County Parcel number(s), the total acres in the Weber County Parcel(s) that comprise the Project Area(s), the Weber County Parcel owner, the existing zone(s), and the new zone or overlay zone, as applicable.

Zone Change Table					
Z			Zone Ch	e Change	
Project Area(s)	Weber County Parcel Number(s)	Total Acres	Parcel Owner	Existing Zone	New Zone or Overlay Zone
A, B & C	22-015-0110	61.12	Eagle Crest, LLC	RE-20 & FR-3	MPDOZ
D	22-016-0079	1.87	Wolf Creek Exchange, LLC	RE-15	MPDOZ
E	22-016-0108 22-016-0085 22-016-0098	15.975	WCU, LLC	CVR-1	MPDOZ
F	22-148-0014	4.77	Wolfgang E. Korndoerfer Trust	RE-15	O-1
G	22-020-0028	3.51	Elkhorn, LLC	RE-15	MPDOZ
H & I	22-020-0040	82.147	Cobabe Ranch, LLC	F-5	MPDOZ
ı	22-021-0048 22-021-0006 22-021-0111	90.542	Wolf Creek Resort Holdings, LLC	AV-3	AV-3

- **Transferable Units.** Section 2 of the Amending and Clarifying Agreement includes a table ("<u>Density Allocation Table</u>") that summarizes, among other matters, the total number of Units assigned to certain "Development Parcels" / "Zoning Parcel Nos" as shown under the Density Allocation Table.
 - 3.2.1 The County has determined and agreed that the Units assigned to the Development Parcels owned by WCU, as shown on the Density Allocation Table in the Amending and Clarifying Agreement (i.e. Development Parcel/Zoning Parcel No. 3 zoned as FR-3 (73 Units); Development Parcel/Zoning Parcel No. 4 zoned as FR-1 (1 Unit); and that portion of Development Parcel/Zoning Parcel No. 12 zoned as CVR-1 (162 Units) (collectively, the "Transferable Units")) may be set aside for transfer and reallocation to other areas of the Resort. The County has further determined and agreed that the Transferable Units also include 5 Units² owned by WCU that are associated with Project Area D, as identified in the Zone Change Table, above. Accordingly, the County agrees that WCU currently holds a total of 241 Transferable Units.

¹ The terms "Development Parcel(s)" and "Zoning Parcel(s)" as used in the Amending and Clarifying Agreement, and the term "Parcel(s)" as used in this Agreement, are not synonymous.

² These 5 Units are from that portion of Development Parcel/Zoning Parcel No. 12 zoned as CV-2, as shown on the Density Allocation Table in the Amending and Clarifying Agreement.

- **3.3 Density Transfer Map.** The map attached to and made part of this Agreement as *Exhibit "B"* (the "Density Transfer Map") illustrates WCU's transfer of the Transferable Units. The general locations of 73 Units from Development Parcel/Zoning Parcel No. 3, 1 Unit from Development Parcel/Zoning Parcel No. 4, 162 Units from Development Parcel/Zoning Parcel No. 12-1, and the 5 Units from Parcel 12-2 are identified by the corresponding numerical labels on the Density Transfer Map displaying each of those Unit quantities.³
- **Transferred Units.** WCU has elected to transfer a portion of the Transferable Units to certain Project Areas that are owned, and will be developed, by other Developer Parties. Accordingly, the County agrees WCU may immediately transfer a portion of the Transferable Units as follows:
 - 3.4.1 144 Transferable Units (as identified by the corresponding numerical label on the Density Transfer Map) shall be transferred to the mixed-use residential/commercial development known as The Exchange, located in Project Areas D & E.
 - 3.4.2 Transferable Units (as identified by the corresponding numerical label on the Density Transfer Map) shall be transferred to the residential subdivision known as Eagle Crest, located in Project Areas A, B & C. Eagle Crest previously had an allowed density of 90 Units, and hereafter has an allowed density of 112 Units.
 - 3.4.3 55 Transferable Units (as identified by the corresponding numerical label on the Density Transfer Maps) shall be transferred to a portion of the residential subdivision known Cobabe Ranch specifically Project Area H. Cobabe Ranch previously had an allowed density of 46 Units, and hereafter has an allowed density of 101 Units.
- **3.5 Remaining Units.** The County agrees that, following WCU's transfer of the 221 Transferable Units, as described above, WCU will continue to hold the remaining 20 Transferable Units, which WCU may elect to transfer at some future point in time, as permitted by applicable County codes.

4. Projects.

The purpose of the Zone Changes and Density Transfer is to accommodate and allow for development of the following three (3) Projects:

The Exchange – mixed-use residential/commercial

Eagle Crest – residential townhomes and condominiums

Cobabe Ranch – residential townhomes and single-family homes

5. Project Areas.

Each Project will be developed on the following Project Areas, as identified on the Zoning Map:

The Exchange – Project Areas D & E (totaling 17.84 acres)
Eagle Crest – Project Areas A, B & C (totaling 61.12 acres)
Cobabe Ranch – Project Areas G, H & I (totaling 176.67 acres)

³ Each Development Parcel/Zoning Parcel No., as shown on the Density Allocation Table under Section 2 of the Amending and Clarifying Agreement, is identified as a "PARCEL" on the Density Transfer Map attached to this Agreement as *Exhibit "B"*. The identification of each "PARCEL" on the Density Transfer Map, and the term "Parcel" as used in this Agreement, are not synonymous.

Project Developers.

Each Project will be developed solely by the Developer Party or Developer Parties that own(s) the Project Areas upon which such Project will be developed (the "Project Developer(s)").

As of the Effective Date, the Project Developers are as follows:

<u>Project Developer(s)</u>

The Exchange Wolf Creek Exchange, LLC

WCU, LLC

Eagle Crest, LLC

Cobabe Ranch Elkhorn, LLC

Cobabe Ranch, LLC

Wolf Creek Resort Holdings, LLC

7. Project Descriptions.

7.1 <u>The Exchange</u>. The Exchange Project will include 144 condominium Units, along with a hotel, retail and food services.

- 7.1.1 <u>Site Plan</u>. The Exchange site plan is attached to and made part of this Agreement as *Exhibit "C"*.
- 7.1.2 <u>Architectural Depictions</u>. The Exchange architectural depictions are attached to and made part of this Agreement as *Exhibit "D"*.
- 7.1.3 Allowed Uses:

As permitted under the Commercial Valley Resort Recreation Zone (CVR-1) ordinance as of the Effective Date of this Agreement, which is attached to and made part of this Agreement as *Exhibit "E"*.

7.1.4 Site development standards:

As permitted in the regulations of the Commercial Valley Resort Recreation Zone (CVR-1) as of the Effective Date of this Agreement.

- **7.2** Eagle Crest. Eagle Crest Project will include 72 townhome Units and 120 condominium Units. An additional 80 Units will eventually be transferred to Project Areas A, B and C in order to bring the Eagle Crest Project to a total of 192 total Units.
 - 7.2.1 <u>Site Plan</u>. The Eagle Crest site plan is attached to and made part of this Agreement as *Exhibit "F"*.
 - 7.2.2 <u>Architectural Depictions</u>. The Eagle Crest architectural depictions are attached to and made part of this Agreement as *Exhibit "G"*.
 - 7.2.3 Square Footage Requirements. With community wastewater facility, multifamily requires 7,500 SF of net developable area (slopes under 30%, suitable soils with no surface or ground water) and 2,000 SF for each unit in excess of two (10 plex requires 23,500 SF)
 - 7.2.4 Allowed Uses:

As permitted in Forest Residential Zone (FR-3), except short term rentals are prohibited.

7.2.5 Site development standards:

Unless otherwise permitted by this Agreement, the site development standards of Eagle Crest will be as permitted under the Forest Residential Zone (FR-3) ordinance as of the Effective Date of this Agreement, which is attached to and made part of this Agreement as *Exhibit "H"*.

7.2.6 Lot Requirements:

For townhomes, the lot size requirements of the FR-3 zone will apply

7.2.7 Building / Unit Requirements:

- No maximum percentage of lot coverage or dwelling units
- Building height minimum one story and max 35' (accessory building 25')
- Maximum building footprint no more 40% of the lot area

7.2.8 Setback Requirements:

- 15' minimum front yard setback
- · Side and rear setbacks:

8' with total width of two side yards not less than 18' 20' side facing street on a corner lot

• 20' minimum rear setback

7.2.9 Open Space Requirements:

• Minimum open space is 40% (common area)

7.2.10 Design Variations:

Parking:

Two (2) parking spots per Unit Stalls 180 SF but at 8'x22.5' (not 10'x18')

Curbs:

Requested rolled curb and gutter vs high back

Setbacks:

Front standard 25' and requested 15' Rear standard 30' and requested 20'

7.3 Cobabe Ranch. The Cobabe Ranch Project will include 68 townhomes, 18 single-family homes located on individual 3-acre lots (AV-3), and 15 single-family homes located on individual 2-acre lots (101 total Units). The 18 single-family homes located on 3-acre lots will be located on that portion of the Cobabe Ranch Project that remains Zone AV-3 (Project Area H). The 15 single-family homes located on 2-acre lots, along with the townhomes, will be located on that portion of the Cobabe Project identified as Zone F-5 (Project Area I).

7.3.1 Cobabe Ranch - Townhomes

- 7.3.1.1 <u>Site Plan</u>. The Cobabe Ranch Townhomes site plan is attached to and made part of this Agreement as *Exhibit "I"*.
- 7.3.1.2 <u>Architectural Depictions</u>. The Cobabe Ranch Townhomes architectural depictions are attached to and made part of this Agreement as *Exhibit "J"*.
- 7.3.1.3 <u>Square Footage Requirements</u>. With community wastewater facility, multifamily requires 7,500 SF of net developable area (slopes under 30%, suitable soils with no surface or ground water) and 2,000 SF for each unit in excess of two (10 plex requires 23,500 SF)

7.3.1.4 Allowed Uses:

- As permitted under the Forest Residential Zone (FR-3) ordinance as of the Effective Date of this Agreement, which is attached to and made part of this Agreement as Exhibit "H".
- · Short term rentals are restricted to three (3) night minimums

7.3.1.5 Lot Requirements:

• For townhomes, the lot size requirements of the FR-3 zone will apply

7.3.1.6 Building / Unit Requirements:

- No maximum percentage of lot coverage or dwelling units
- Building height minimum one story and max 35' (accessory building 25')
- Maximum building footprint no more 40% of the lot area

7.3.1.7 Setback Requirements:

- 15' minimum front yard setback
- · Side and rear setbacks:

8' with total width of two side yards not less than 18' 20' side facing street on a corner lot

20' minimum rear setback

7.3.1.8 Open Space Requirements:

Minimum open space is 40% (common area)

7.3.1.9 Design Variations:

Parking:

Two (2) parking spots per townhomes Stalls 180 SF but at 8'x22'x5' (not 10'x18')

· Curbs:

Requested rolled curb and gutter vs high back

· Setbacks:

Front standard 25' and requested 15' Rear standard 30' and requested 20'

7.3.2 Cobabe Ranch - Single-Family Homes

- 7.3.2.1 <u>Site Plan</u>. The Cobabe Ranch Single-Family Homes site plan is attached to and made part of this Agreement as *Exhibit "K"*.
- 7.3.2.2 <u>Architectural Depictions</u>. The Cobabe Ranch Single-Family Homes architectural depictions are attached to and made part of this Agreement as *Exhibit "L"*.]

7.3.2.3 Allowed Uses:

- As permitted under the Residential Estate Zones (RE-15/RE-20) ordinance as of the Effective Date of this Agreement, which is attached to and made part of this Agreement as Exhibit "M".
- · Short term rentals are restricted to three (3) night minimums

7.3.2.4 Lot Requirements:

- 15K / 20K minimum lot area
- 60' minimum lot width

7.3.2.5 <u>Building / Unit Requirements:</u>

- 60% maximum lot coverage by buildings
- · Building height maximum 35'

7.3.2.6 Setback Requirements:

- 10' minimum side setback with total width of 2 side years not less than 24'
- Side facing street on corner lot 20'
- 10' minimum side setback facing street on corner lot, except 50' from the centerline of the street on an arterial or collector street
- · 30' rear setback

7.3.2.7 Open Space Requirements:

None

7.3.2.8 Design Variations:

None

7.3.3 Cobabe Ranch - Northeast Access Road / Gate

As shown on the Cobabe Ranch Townhomes site plan (*Exhibit "I"*) and the Cobabe Ranch Single-Family Homes site plan (*Exhibit "K"*), the Cobabe Ranch Project will include a road, located between Single-Family Home Lot 28 and Single-Family Home Lots 29/30, that provides access to and from the northeast section of the Cobabe Ranch Project (the "<u>Northeast Access Road</u>"). The Northeast Access Road will connect the Cobabe Ranch Project to the adjacent residential subdivision known as "Trappers Ridge at Wolf Creek" (the "<u>Trappers Ridge Community</u>"). More specifically, the Northeast Access Road will connect to the road identified as "FUTURE TELLURIDE ROAD" ("<u>Telluride Road</u>") on that certain plat map entitled "Trappers Ridge at Wolf Creek P.R.U.D., Phase 7A," which was recorded in the Weber County Recorder's Office on July 14, 2020 in Book 88 at Page 20 as Entry No. 3068600.

The Northeast Access Road will include an emergency access "crash gate" located at or near the boundary between the Cobabe Ranch Project and the Trappers Ridge Community (the "<u>Crash Gate</u>"). The cost of the Crash Gate, including materials and installation, will be solely paid by the Developer Parties of the Cobabe Ranch Project. The specifications of the Crash Gate shall meet any requirements set forth by the Weber County Fire District, or any other governmental agency or authority. The County shall, at all times, have sole and absolute discretion and authority to remove the Crash Gate in order to cause unrestricted access between the Cobabe Ranch Project and the Trappers Ridge Community, including public use of the Northeast Access Road / Telluride Road. The cost of repairing and/or replacing the Crash Gate will be paid by the homeowners association that governs the Single-Family Home Lots that comprise the Cobabe Ranch Project.

7.3.4 County Services

Unless or until any Project Area(s) is/are incorporated or annexed into a municipality or district, the County agrees to provide to the Project located on such Project Area(s) all County services it provides to other properties and residents within similar areas of unincorporated Ogden Valley including, but not limited to, law enforcement, fire services and other emergency services. Such services shall be provided to the Project at substantially the same levels of services, on the same terms, and at the same rates as provided to other residents and properties in similar areas of unincorporated Ogden Valley.

8. Development Standards.

- **8.1 Use of Project Areas.** Uses allowed in each Project Area shall be limited to those set forth under Section 7, above.
- **8.2 Fire Protection.** If deemed necessary by the local fire authority, each building shall be fire-sprinkled such that each Unit has at least one sprinkler head, or as may be otherwise required by the fire code or the local fire authority. If a fire hydrant is not already within an acceptable proximity from the site, as determined by the local fire authority, the Project Developer(s) shall install a water trunk line no less than eight (8) inches in diameter, or as otherwise specified by the local fire authority or County Engineer, from the nearest hydrant to the site, and shall install a hydrant onsite or in the adjoining public right-of-way, as may be deemed appropriate by the local fire authority.
- **8.3 Noxious Weeds.** The Project Developer(s) shall be responsible for regular monitoring and removal of noxious weeds on the Project Areas on which their Project is located.
- **8.4 Floodplain Development.** The Project Developer(s) agree(s) to maintain compliance with any floodplain development requirements that apply to their Project or Project Area.
- **8.5 Construction Staging.** The Project Developer(s) agree(s) there will be no construction staging beyond the site of their Project, except what is reasonable and necessary for the construction of access to the site and/or fulfill the requirements of any applicable laws, rules or regulations.

- **8.6 Sanitary Sewer and Culinary Water.** The Project Developer(s) agree(s) to satisfy the requirements of the Wolf Creek Water and Sewer Improvement District, if any, regarding sanitary sewer and culinary water provisions for the Project Areas on which their Project is located.
- **8.7 Permits.** The Project Developer(s) agree(s) to obtain all necessary federal, state, and local permits required prior to any work on any portion of their Project or Project Area that requires such permits, including, but not limited to, building permits, storm water pollution prevention permits, right-of-way encroachment permits, and Army Corps of Engineers permits.
- **8.8** In addition to the development standards set forth under this <u>Section 8</u>, the development of each Project shall comply with any applicable federal, state and County ordinances, laws, rules, and regulations.

9. Vesting.

- 9.1 The Parties acknowledge, understand and agree that, to the maximum extent permitted under applicable County, State or Federal laws, this Agreement (A) effectuates and grants the Zone Changes, (B) effectuates and grants the Density Transfer, and (C) grants each Developer Party the right to use and develop the Project Area(s) owned by such Developer Party, along with the right to develop and construct the Project to be located upon such Project Area(s), as collectively set forth in this Agreement, without modification or interference by the County, except as allowed or required by this Agreement or any applicable laws (collectively, the "Entitlements"). The Parties intend that the rights granted to the Developer Parties under this Agreement are contractual, and that the Developer Parties shall also have those rights that exist under statute, common law and at equity. The Parties specifically intend that the Entitlements are "vested rights" as that term is construed under Utah's common law and pursuant to Utah Code Ann. §17-27a-508.
- 9.2 Neither the County nor any department or agency of the County shall impose upon any Project or Project Area (whether by initiative, or other means) any ordinance, resolution, rule, regulation, standard, directive, condition or other measure (each a "New Law") that reduces or impacts the Entitlements or any other development rights provided by this Agreement. Without limiting the generality of the foregoing, any New Law shall be deemed to conflict with this Agreement and /or the Entitlements if it would accomplish any of the following results in a manner that is inconsistent with or more restrictive than any applicable law, either by specific reference to any Project or as part of a general enactment that applies to or affects any Project or Project Area:
 - (i) change any land uses or permitted uses of any Project or Project Area;
 - (ii) limit or control the rate, timing, phasing or sequencing of the approval, development or construction of all or any part of any Project or Project Area in any manner so long as all applicable requirements of this Agreement and the applicable zoning ordinances are satisfied; or
 - (iii) apply to any Project or Project Area any New Law otherwise allowed by this Agreement that is not uniformly applied on a County-wide basis to all substantially similar types of development projects and project sites with similar zoning designations.

Notwithstanding the foregoing, if any Developer Party considers any New Law to be beneficial to such Developer Party's Project of Project Area, this <u>Section 9</u> does not require the Developer Party to comply with the superseded ordinance, but rather in such cases, the Developer Party may, with County approval, which approval may not be unreasonably withheld, conditioned, or delayed, elect to request that the New Law apply to such Project or Project Area.

- 9.3 The Parties understand and agree that each Project and Project Area will be required to comply with any New Laws that do not limit or interfere with any Developer Party's vested rights, including any Entitlements or any other development rights granted pursuant to the terms of this Agreement. The following is a non-exhaustive list, for illustrative purposes, of examples of the type of New Laws that may be enacted by the County that would apply to and be enforced against any Project or Project Area:
 - **9.3.1** Compliance with State and Federal Laws. Any New Laws that are generally applicable to all properties in the County and which are required to comply with State and Federal laws and regulations affecting any Project or Project Area.
 - 9.3.2 Safety Code Updates. Any New Laws that are updates or amendments to existing building, plumbing, mechanical, electrical, dangerous buildings, drainage, or similar construction or safety related codes, such as the International Building Code, the APWA Specifications, AAHSTO Standards, the Manual of Uniform Traffic Control Devices or similar standards that are generated by a nationally or statewide recognized construction/safety organization, or by the State or Federal governments and are required to meet legitimate concerns related to public health, safety or welfare;
 - **9.3.3 Taxes.** Taxes, or modifications thereto, so long as such taxes are lawfully imposed and charged uniformly by the County to all properties, applications, persons and entities similarly situated;
 - 9.3.4 Fees. Changes to the amounts of fees for the processing of development applications that are generally applicable to all developments within the County (or a portion of the County as specified in the lawfully adopted fee schedule) and which are adopted pursuant to State law; and
 - **9.3.5 Impact Fees.** Impact Fees or modifications thereto which are lawfully adopted, imposed and collected.
- 9.4 Each Developer Party acknowledges, understands and agrees that the County is restricted in its authority to limit its police power by contract and that the limitations, reservations, and exceptions set forth herein are intended to reserve to the County all of its police power that cannot be so limited. Notwithstanding the retained power of the County to enact such legislation of the police powers, such legislation shall not modify any Developer Party's vested rights, including any Entitlements or any other development rights, as set forth herein unless facts and circumstances are present which meet the exceptions to the vested rights doctrine as set forth in Sections 17-27a-508 and 17-27a-509.5 of the County Land Use, Development, and Management Act, as adopted on the Effective Date, Western Land Equities, Inc. v. County of Logan, 617 P.2d 388 (Utah 1980), its progeny, or any other exception to the doctrine of vested rights recognized under State or Federal laws
- **9.5** The Parties acknowledge, understand and agree that any use lawfully established under this Agreement replaces and supersedes any previously approved development agreements that may pertain to or be recorded against any Project or Project Area.

10. Default and Remedies.

10.1 Default / Cure. No Party shall be in default under this Agreement unless such Party fails to perform as required under this Agreement for a period of sixty (60) days after such Party has received written notice of default ("Notice of Default") from any other Party. The Notice of Default shall specify the nature of the alleged default and the manner in which the default may be satisfactorily cured. If the nature of the default is such that it cannot be reasonably cured within such 60-day period, then commencement of the cure within such 60-day time period and diligent prosecution to completion of the cure shall be deemed a cure of the default.

10.2 County Enforcement / Remedies. The failure of any Project Developer(s) to comply with this Agreement constitutes a violation of the Weber County Land Use Code, and is subject to the enforcement provisions and remedies thereof. In addition, the County may withhold any permits from the Project and/or Project Areas that are developed and/or owned by such Project Developer(s) that have failed to comply with this Agreement. The County acknowledges and agrees that, any such failure of any Project Developer(s) to comply with this Agreement shall be deemed a default as described under Section 10.1, above. Accordingly, prior to applying any Weber County Land Use Code enforcement and/or remedies, the County must first deliver to such Project Developer(s) a Notice of Default and must give such Project Developer(s) a reasonable opportunity to cure such default, as set forth under Section 10.1.

10.3 Dispute Resolution Process.

- 10.3.1 Conference. In the event of any dispute relating to this Agreement, any Party, upon the request of any other Party, shall meet within seven (7) calendar days to confer and seek to resolve the dispute ("Conference"). The Conference shall be attended by the following parties: (a) the County shall send department director(s) and County employees and contractors with information relating to the dispute, and (b) any Developer Party involved in the dispute shall send representative and any consultant(s) with technical information or expertise related to the dispute. The Parties shall, in good faith, endeavor to resolve their disputes through the Conference.
- 10.3.2 Mediation. If above-described Conference process does not resolve the dispute within the required 7-day Conference period, the Parties shall in good faith submit the matter to mediation. The Parties shall send the same types of representatives to mediation as specified for the "Conference" process. Additionally, the Parties shall have representatives present at the mediation with full authority to make a settlement within the range of terms being discussed, should settlement be deemed prudent. The mediation shall take place no later than forty-five (45) days after the Parties have submitted the dispute to mediation. If the dispute cannot be resolved through the mediation process within such 45-day period, the Parties may pursue their legal remedies in accordance with applicable, federal, state and local law.

11. Independent Application of Agreement to Each Project.

The Parties acknowledge, understand and agree that this Agreement shall be separately and independently applied to, and enforced against, each Project, including the Project Areas upon which the Project is located and the Project Developer(s) of such Project.

- 11.1 Project Developer(s). The Project Developer(s) of any particular Project shall be solely responsible for any and all matters related to such Project, including, without limitation, compliance with those provisions of the Weber County Land Use Code, and provisions of this Agreement, applicable to such Project. Conversely, no Project Developer shall have any rights, duties, obligations or liabilities whatsoever regarding any Project that is not developed by such Project Developer, and any Project Area that is not owned by such Project Developer.
- 11.2 Default/Cure. Any default under any provision of this Agreement by the Project Developer(s) of any particular Project shall not cause any other Project Developer(s) or their Projects to be in default under this Agreement. In the event of any default by any Project Developer(s), the County shall deliver a Notice of Default solely to the defaulting Project Developer(s), and those Project Developer(s) shall be solely responsible for curing such default. Likewise, in the event of any default related to any particular Project, the County shall deliver a Notice of Default solely to the Project Developer(s) that own the Project Area on which the Project in default is located, and those Project Developer(s) shall be solely responsible for curing such default.

11.3 Termination. If this Agreement is terminated with regard to any particular Project, including due to any uncured default or mutual agreement between the County and the Project Developer(s) of such Project, this Agreement shall continue in full force and effect with regard to the other Projects. Any written notice of the termination of this Agreement with regard to any particular Project shall be solely recorded against the Project Areas on which the terminated Project is located.

12. Amendments.

This Agreement may be amended by a written amendment that has been signed by one or more Parties (an "Amendment") as follows:

If the subject matter of the Amendment solely relates matters that are specific to a particular Project, or to more than one but less than all of the Projects, the Amendment may be solely signed by the Project Developer(s) that own the Project Area(s) on which such Project(s) is/are located.

Any other Amendments to this Agreement must be signed by all of the Parties, including each and every Developer Party.

The following sections specify what Project changes can be undertaken without the need for any Amendment of this Agreement, and what changes require any Amendment to this Agreement.

- **12.1 Project Facility Repair, Maintenance and Replacement.** The Project Developer(s) of any particular Project shall be permitted to repair, maintain and replace such Project and its components consistent with the terms of this Agreement without amending the Agreement.
- **12.2** Authorized Changes, Enlargements, or Alterations. As set forth below, County staff may, in their administrative capacities, review and approve certain minor changes, enlargements or adjustments ("Changes") to any particular Project. The Changes described under Subsection 12.2.1, below, are considered minor, provided that no such Changes shall directly or indirectly result in significantly greater impacts than those contemplated in the approval of this Agreement.
 - 12.2.1 Changes Necessary to Comply with Other Laws. Any resulting changes as a consequence of obtaining or complying with a federal, state, or local permit or approval; provided such changes are Routine and Uncontested and the application thereof does not materially affect the County's original intent, findings, or conditions on any particular Project in a manner that would have likely resulted in a different decision on this Agreement, as determined by Weber County's Planning Director.

13. Termination of Agreement.

This Agreement may be terminated, in its entirety and with regard to all of the Projects, only by a written termination that has been (A) signed by all of the Parties to this Agreement, including the County and each Developer Party, and (B) recorded against all of the Burdened Parcels.

As set forth under <u>Section 1.5</u>, above, the termination of this Agreement with regard to any individual Project, or with regard to more than one but less than all of the Projects, shall not terminate this Agreement with regard to any other Projects.

14. Notices.

14.1 Written Notice. Any notice, demand, or other communication ("<u>Notice</u>") given under this Agreement shall be in writing and given personally or by registered or certified mail (return receipt requested). A courtesy copy of the Notice may be sent by email.

14.2 Addresses. Notices shall be given to the Parties at their addresses set forth as follows:

If to the County:

Weber County Commission 2380 Washington Blvd., Ste #360 Ogden, UT 84401

With copies to:

Weber County Attorney 2380 Washington Blvd., Ste. #230 Ogden, UT 84401

Weber County Planning Director 2380 Washington Blvd., Ste. #240 Ogden, UT 84401

If to the Developer Parties:

Wolf Creek Resort Holdings, LLC, WCU, LLC, Wolf Creek Exchange, LLC, Eagle Crest, LLC or Cobabe Ranch, LLC:

3718 N. Wolf Creek Drive Eden, UT 84310

> Elkhorn, LLC P.O. Box 480 Eden, UT 84310

Wolfgange E. Korndoerfer Trust

4317 Highway 38 Franksville, WI 53126-9436

14.3 Notice Effect. Notice by hand delivery shall be effective upon receipt. If deposited in the mail, notice shall be deemed delivered forty-eight (48) hours after deposited. Any party at any time by Notice to the other party may designate a different address or person to which such notice or communication shall be given.

15. General Provisions.

- **15.1 Assignability.** The rights and responsibilities of any Developer Party under this Agreement may be assigned in whole or in part by any Developer Party with the consent of the County as provided herein.
 - 15.1.1 Sales not an Assignment. Any Developer Party's sale or conveyance of a lot in any approved subdivision or parcels or any other real estate interest within the Project or Project Area, to builders, users, or sub-developers, shall not be deemed to be an "assignment" subject to the County's approval unless specifically designated as such an assignment by the Developer Party. Despite any such sale or conveyance, the Developer Party maintains all rights, responsibilities, and obligations of this Agreement relative to development on the sold or conveyed property until this Agreement is terminated, expired, or in any other way nonapplicable.

- 15.1.2 Related Party Transfer. Any Developer Party's transfer of all or any part of any Project Area to any entity that is "related" to such Developer Party (as defined by regulations of the Internal Revenue Service), any Developer Party's entry into a joint venture for development of the Project or Project Area, or any Developer Part's pledging of part or all of the Project or Project Area as security for financing shall also not be deemed to be an "assignment" subject to the County's approval unless specifically designated as such an assignment by the Developer Party. Developer Party shall give the County notice of any event specified in this <u>Subsection 15.1.2</u> no later than ten (10) days after the event has occurred. Such notice shall include providing the County with all necessary contact information for the newly responsible party.
- **15.1.3 Notice.** Developer Party shall give notice to the County of any proposed assignment and provide such information regarding the proposed assignee that the County may reasonably request in making any evaluations permitted under this <u>Section 15.1</u>. Such Notice shall include providing the County with all necessary contact information for the proposed assignee.
- **15.1.4 Deemed Approved.** Unless the County objects in writing within thirty (30) business days the County shall be deemed to have approved of and consented to the assignment.
- **15.1.5 Partial Assignment.** If any proposed assignment is for less than all of any Developer Party's rights and responsibilities, the assignee shall be responsible for the performance of each of the obligations contained in this Agreement to which the assignee succeeds. Upon any such approved partial assignment, the Developer Party shall be released from any future obligations as to those obligations which are assigned but shall remain responsible for the performance of any obligations that were not assigned.
- **15.1.6 Ground for Denying Assignment.** The County may only withhold its consent for the reasons listed herein.
 - (i) If the County is not reasonably satisfied of the assignee's ability to perform the obligations of Developer Party proposed to be assigned;
 - (ii) If the County has reasonable concern that the assignment will separate the Project or Project Area in any manner that creates unreasonable additional demand for any type of governmental service, including additional demand for coordination amongst assignees or other administrative review services not otherwise anticipated at the time of the execution of this Agreement; or
 - (iii) If the County has reasonable concern that the assignment will separate the Project or Project Area in any manner that negates the purpose of planning the Project area as one complete planned development.
- **15.1.7 Assignee Bound by this Agreement.** Any assignee shall consent in writing to be bound by the assigned terms and conditions of this Agreement as a condition precedent to the effectiveness of the assignment
- 15.2 Annexation. Each Developer Party, on behalf of itself and its successors, and any future owners of the Project Area(s) owned by such Developer Party, covenants and agrees not to protest an annexation petition initiated under Utah Code § 10-2-403, or otherwise object to any effort to annex the Project Area(s) owned by such Developer Party into any municipality adjacent to such Project Area(s) under Utah Code § 10-2-418 provided that: (a) such annexation will not in any way diminish the Developer Party's right and ability to develop its Project(s) and/or Project Area(s) as provided in this Agreement; and (b) the annexing municipality agrees to adopt the terms and provisions of this Agreement, including Exhibits, by ordinance. The Parties to this Agreement acknowledge and agree that any Project Area(s) must be annexed, if at all, in its/their entirety (i.e. no piecemeal or partial annexations of any Project Area(s) will be permitted). Each Developer Party reserves the right to protest or otherwise object to any attempt to pursue the partial annexation of any Project Area(s), or any attempt to annex such Project Area(s) without the conditions of clauses (a) and (b), above, being satisfied. Further,

notwithstanding annexation of the Project Area(s) into any municipality, the Parties further acknowledge and agree that the County's ordinances, policies, standards, procedures, and any processing fee schedules of the County related to zoning, subdivisions, development, public improvements and other similar or related matters that are in effect as of the Effective Date (collectively, the "County's Vested Laws"), together with this Agreement and its Exhibits, will control the development of any Project(s) and/or Project Area(s) unless the Developer Party (or Developer Parties) of such Project(s) and/or Project Area(s) specifically agree(s) to the application of the laws of the annexing municipality with respect to such Project(s) and/or Project Area(s). In the event any Project Area(s) is/are annexed into any municipality, all references to the County under the County's Vested Laws and this Agreement will be deemed references to the applicable municipality.

- **15.3 Binding Effect.** This Agreement shall be binding upon each of the Parties and their respective heirs, successors (by merger, consolidation or otherwise) assigns, devisees, administrators, representatives, and all other persons or entities that may acquire ownership of any Project(s) or Project Area(s), whether by sale, operation of law, devise, or in any other manner whatsoever
- **15.4 No Waiver.** The failure of any Party to exercise any right hereunder shall not be deemed a waiver of any such right and shall not affect the right of such Party to exercise at some future date any such right or any other right it may have.
- **15.5 Severability.** If any provision of this Agreement is held by a court of competent jurisdiction to be invalid for any reason, the Parties consider and intend that this Agreement shall be deemed amended to the extent necessary to make it consistent with such decision and the balance of this Agreement shall remain in full force and affect.
- 15.6 Duty to Act Reasonably and in Good Faith. Unless otherwise expressly provided herein, each Party shall act reasonably in giving consent, approval, or taking any other action under this Agreement. The Parties agree that each of them shall at all times act in good faith in order to carry out the terms of this Agreement and each Party covenants that it will not at any time voluntarily engage in any actions which frustrate the purpose and intent of the Parties to develop any particular Project(s) in conformity with the terms and conditions specified in this Agreement.
- 15.7 Communication and Coordination. The Parties understand and agree that the process described in this Agreement depends upon timely and open communication and cooperation between the Parties. The Parties agree to use best efforts to communicate regarding issues, changes, or problems that arise in the performance of the rights, duties and obligations hereunder as early as possible in the process, and not wait for explicit due dates or deadlines. Each party agrees to work cooperatively and in good faith toward resolution of any such issues.
- **15.8 Force Majeure Event.** A Force Majeure Event shall be promptly addressed by the Project Developer(s) that are claiming the existence of such Force Majeure Event. County agrees to offer a reasonable period for the Project Developer(s) to cure the effect of the event given the extent of the effect on their Project and the ability of the Project Developer(s) to redress the effect.
- **15.9 Entire Agreement.** This Agreement, together with all Exhibits or any other attachments hereto, constitutes the entire Agreement between the Parties with respect to the subject matter of this Agreement. This Agreement supersedes all prior agreements between them, whether written or oral.
- **15.10 Recitals Incorporated.** The Recitals set forth at the beginning of this Agreement are deemed incorporated herein, and the Parties represent they are true, accurate and correct.

- **15.11 Counterparts.** This Agreement may be executed in several counterparts and all so executed shall constitute one agreement binding on all the Parties. Further, any executed copies of this Agreement delivered by facsimile or by e-mail shall be deemed originally signed copies of this Agreement.
- **15.12 Governing Law.** This Agreement is entered into under the laws of the State of Utah, and the Parties hereto intend that Utah law shall apply to the interpretation hereof.
- **15.13 Venue.** Any judicial action to enforce this Agreement shall be brought only in the Second Judicial District Court for the State of Utah, Weber County.
- **15.14 Mutual Drafting.** Each Party has participated in negotiating and drafting this Agreement and therefore no provision of this Agreement shall be construed for or against any Party based on which Party drafted any particular portion of this Agreement.
- **15.15 Recordation / Burdened Parcels.** This Agreement shall be recorded in the Weber County Recorder's Office, shall run with the land, shall burden each of the Parcels described under the legal descriptions attached to and made part of this Agreement as *Exhibit "N"* (the "<u>Burdened Parcels</u>"), and shall be binding upon each of the Developer Parties that own each of the Burdened Parcels, and their successors and assigns, and all persons who hereafter acquire any interest in any portion of the Burdened Parcels.
- 15.16 Authority. The Parties to this Agreement each warrant that they have all of the necessary authority to execute this Agreement. Specifically, on behalf of the County, the signature of the Chair of the Board of County Commissioners for the County is affixed to this Agreement lawfully binding the County. This Agreement is approved as to form and is further certified as having been lawfully adopted by the County by the signature of the County Attorney.

IN WITNESS, WHEREOF, the parties hereto have executed this Agreement by and through their respective, duly authorized representatives.

" <u>County</u> "	
Weber County, a political subdivision of the State of Utah	
Name: By: Gage Froerer, Chair Board of County Commissioners	
Date:	
Approved as to form and legality:	Attest:
Courtlan Erickson, Deputy County Attorney	Ricky Hatch, CPA, Clerk/Auditor

[DEVELOPER PARTIES' SIGNATURES ARE ON THE FOLLOWING PAGE]

Eagle Crest, LLC, a Utah limited liability company
Name: By: Its: Date:
Cobabe Ranch, LLC, a Utah limited liability company
Name: By: Its: Date:
Elkhorn, LLC, a Utah limited liability company
Name: By: Its:
Date:

(Wolf Creek Resorts Holdings, LLC)

STATE OF UTAH)	
COUNTY OF)ss.)	
On this	_ day of	in the ye	ear 2023, before me
Notary Publ	ic Name	, a notary public, personall	y appeared
Name of Do	cument Signer	, in his/her capacity as	of
	ce to be the pe she/they) exec	 a Utah limited liability company, rson(s) whose name(s) (is/are) subuted the same. 	
Notary Seal		(Signature of Notary)	
		My Commission Expires:	

(Eagle Crest, LLC)

STATE OF UTAH)	
COUNTY OF	SS.
On this day of	in the year 2023, before me
Notary Public Name	, a notary public, personally appeared
Name of Document Signer	, in his/her capacity as of
_	ty company, proved on the basis of satisfactory evidence to be subscribed to this instrument, and acknowledged (he/she/they)
Witness my hand and official seal	
Notary Seal	
	(Signature of Notary)
	My Commission Expires:

(WCU, LLC)

STATE OF UTAH)
COUNTY OF)ss.)
On this day of	in the year 2023, before me
Notary Public Name	, a notary public, personally appeared
Name of Document Signer	, in his/her capacity as of
	mpany, proved on the basis of satisfactory evidence to be the bscribed to this instrument, and acknowledged (he/she/they)
Notary Seal	
	(Signature of Notary)
	My Commission Expires:

(Cobabe Ranch, LLC)

STATE OF UTAH)	
COUNTY OF)ss.)	
On this day of	in the year 2	2023, before me
Notary Public Name	, a notary public, personally ap	peared
Name of Document Signer	, in his/her capacity as	of
	liability company, proved on the bas /are) subscribed to this instrument, a	•
Witness my hand and official seal		
Notary Seal	(Signature of Notary)	
	My Commission Expires:	

(Wolf Creek Exchange, LLC)

STATE OF UTAH)		
COUNTY OF)ss.)		
On this day of		in the year 2023, be	efore me
Notary Public Name	, a no	tary public, personally appeared	I
Name of Document Signer	, i	n his/her capacity as	of
Wolf Creek Exchange, LLC, a Ut evidence to be the person(s) who acknowledged (he/she/they) exe	ose name(s) (i	s/are) subscribed to this instrum	•
Witness my hand and official sea	al		
Notary Seal			
	(Sig	nature of Notary)	
	My	Commission Expires:	

(Elkhorn, LLC)

STATE OF UTAH)		
)ss COUNTY OF)	5.	
 - ,	in the year 2023, before me , a notary public, personally appeared	
Notary Public Name Name of Document Signer	, in his/her capacity as	_ of
	npany, proved on the basis of satisfactory evider cribed to this instrument, and acknowledged (he/	
Witness my hand and official seal		
Notary Seal	(Signature of Notary)	
	My Commission Expires:	

(Wolfgange E. Korndoerfer Trust)

STATE OF UTAH)	
COUNTY OF)ss.)	
On this day of	in the year 2023, before me	
Notary Public Name	, a notary public, personally appeared	
Name of Document Signer	, in his/her capacity as	_ of
	ved on the basis of satisfactory evidence to be the to this instrument, and acknowledged (he/she/they)	
Witness my hand and official seal		
Notary Seal		
	(Signature of Notary)	
	My Commission Expires:	

Exhibit "A"

Zoning Map [Page 1 of 2]

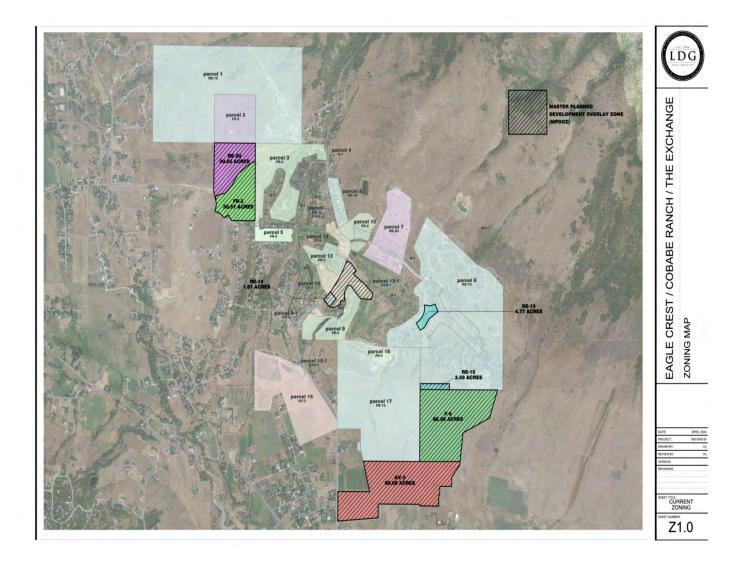
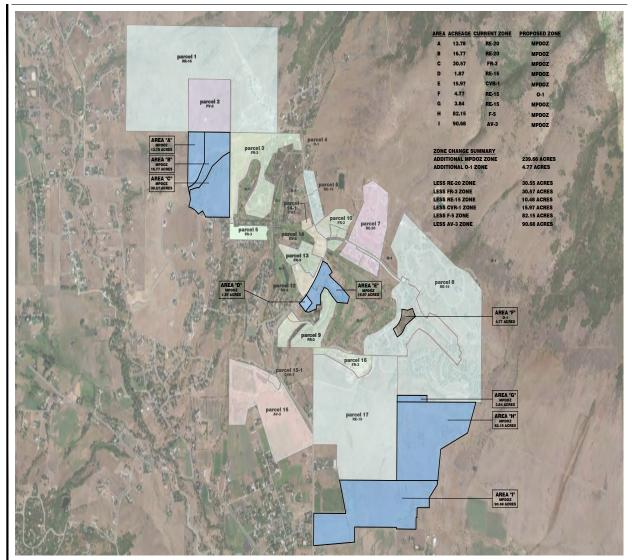


Exhibit "A"

Zoning Map [Page 2 of 2]





EAGLE CREST / COBABE RANCH / THE EXCHANGE ZONING MAP



Exhibit "B" Density Transfer Map

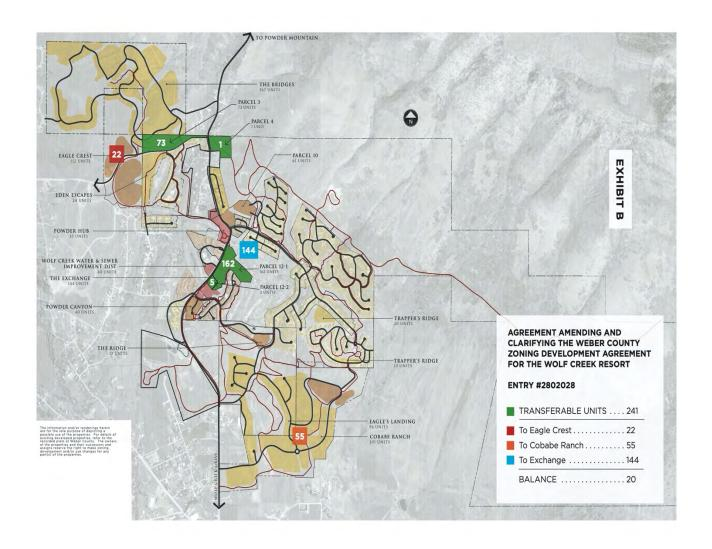
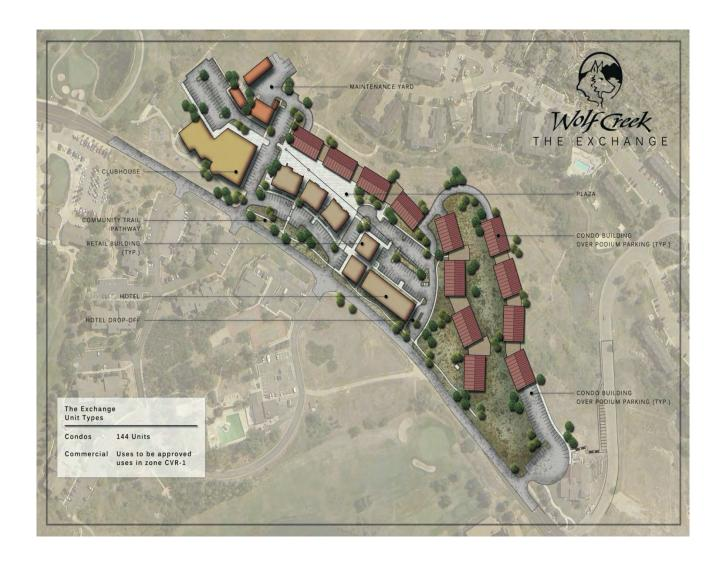


Exhibit "C" The Exchange Site Plan



<u>Exhibit "D"</u> The Exchange Architectural Depictions









THE EXCHANGE AT WOLF CREEK CONCEPT

<u>Exhibit "E"</u> Commercial Valley Resort Recreation Zone (CVR-1) Ordinance

[see attached copy of CVR-1 Ordinance consisting of five (5) pages]

Chapter 104-11 Commercial Valley Resort Recreation Zone CVR-1

Sec 104-11-1 Intent And Purpose

Sec 104-11-2 Submittal Requirements

Sec 104-11-3 Permitted Uses

Sec 104-11-4 Conditional Uses

Sec 104-11-5 Additional Design Requirements

Sec 104-11-6 Minimum Overall Project Development Area, Width, And Yard Regulations

Sec 104-11-7 Signs

Sec 104-11-1 Intent And Purpose

- (a) The purpose of this zone is to provide locations in the Ogden Valley and at major recreation resort areas, where service facilities and goods normally required by the public in the pursuit of general recreation activities can be obtained.
- (b) In this role, even though the area is primarily commercial in nature, it should be compatible with the general surrounding natural environment. To this end, the general sitting and architectural design of buildings and structures, the layout of parking areas and landscaping shall be subject to review and recommendations by the public agencies, design review and approval by the planning commission to ensure that the natural environment is preserved to the greatest possible extent.

(Ord. of 1956, § 9C-1; Ord. No. 2006-24)

Sec 104-11-2 Submittal Requirements

Detailed plans shall be filed with the planning division staff for review. Site plan submittals shall include all requirements set forth in this chapter, including fully dimensioned architectural elevations, in color, of all proposed structures.

(Ord. of 1956, § 9C-2; Ord. No. 2006-24)

Sec 104-11-3 Permitted Uses

The following uses are permitted in the Commercial Valley Resort Recreation Zone CVR-1:

- (a) Accessory building incidental to the use of a main building; main building designed or used to accommodate the main use to which the premises are devoted; and accessory uses customarily incidental to a main use.
- (b) Art gallery.
- (c) Bank.
- (d) Bookstore/newsstand.
- (e) Beauty shop/barbershop.
- (f) Day spa/fitness center.

- (g) Deli/small grocery store.
- (h) Florist shop.
- (i) Gift shop, boutique.
- (j) Music and video store.
- (k) Restaurants, excluding those with drive-up windows.
- (I) Restaurant: fast food, excluding those with drive-up windows.
- (m) Short-term rental, pursuant to Title 108, Chapter 11.
- (n) Sporting goods store.
- (o) Sports clothing store.
- (p) Public and private swimming pools.
- (q) Vendor, short term.

(Ord. of 1956, § 9C-3; Ord. No. 2006-24; Ord. No. 2015-7, Exh. A, 5-5-2015)

HISTORY

Amended by Ord. 2023-01 on 1/10/2023

Sec 104-11-4 Conditional Uses

The following uses shall be allowed only when authorized by a Conditional Use Permit obtained as provided in title 108, chapter 4 of this Land Use Code:

- (a) Beer parlor, sale of draft beer.
- (b) Bed and breakfast inn.
- (c) Bed and breakfast hotel.
- (d) Recreation lodge.
- (e) Dry cleaning pickup station.
- (f) Dwelling unit, when a part of a recreation resort development.
- (g) Recreation resort complex.
- (h) Horse rentals (up to ten horses per acre, if stabled), horse feed store and haystack yard.
- (i) Indoor facilities for rental to clubs, private groups, parties and organizational groups for recreation activities, including dancing.
- (j) Liquor store.
- (k) Medical/dental office.
- (I) Outfitters base camp.

- (m) Pet grooming and supply store.
- (n) Public utility substations.
- (o) Real estate office.
- (p) Ski equipment, snowmobile, boat, and bicycle rentals.
- (q) Outdoor skating rink (ice or roller).
- (r) Skateboarding course.
- (s) Snowmobile and Nordic ski trails.
- (t) Equestrian trails.
- (u) Public parks.
- (v) Golf courses, including miniature golf as part of a recreation resort.
- (w) Conference/education center.
- (x) Condominium rental apartment, including lockout rooms.
- (y) Gazebo, pavilion.
- (z) Time share condominiums including lockout rooms.
- (aa) Travel agency.
- (ab) Dwelling unit as part of a commercial building for proprietor or employee who also serves as a night watchman provided that an additional 3,000 square feet of landscaped area is provided for the residential use.
- (ac) Residential property rental and management agency for recreation resort complexes.
- (ad) Off road vehicle and recreation equipment sales and service, and rental.
- (ae) Service stations.
- (af) Ski resort and ski schools.
- (ag) Hotel/motel, including lockout rooms.
- (ah) Restaurants, including those with drive-up windows.
- (ai) Accessory uses to the above listed.
- (aj) Brewpub.
- (ak) Reception/banquet facilities.

(Ord. of 1956, § 9C-4; Ord. No. 2001-16; Ord. No. 2006-20; Ord. No. 2006-24; Ord. No. 2013-31, § 2, 12-10-2013; Ord. No. 2015-7, Exh. A, 5-5-2015; Ord. No. 2015-19, § 1, 12-1-2015)

HISTORY

Amended by Ord. 2021-6 on 3/23/2021

Sec 104-11-5 Additional Design Requirements

To meet the intent of this chapter the following design standards are required:

- (a) All projects shall consist of a minimum of ten percent commercial area.
- (b) Multiple or mixed uses shall be allowed in a single building. For example, a building housing condominium rental apartments may also include restaurants, gift shops and sports clothing stores.
- (c) In approving site plans, the land use authority shall find that proposed buildings and uses are sized in proportion to the recreational amenities for which they will provide goods and services. For example, a golf or ski resort may have a small grocery and sporting goods store, but neither should be sized to be an attraction independent of the provided recreational amenity. In other words, the recreational amenity remains the attraction.

(Ord. of 1956, § 9C-5; Ord. No. 2006-24)

HISTORY

Amended by Ord. 2023-01 on 1/10/2023

Sec 104-11-6 Minimum Overall Project Development Area, Width, And Yard Regulations

(a) *Area.* The following minimum overall project development area is required for the uses specified, but never less than two and one-half acres:

USE AREA

Condominium rental apartment or other overnight lodging use:

7,500 square feet of overall net developable area, as defined in Section 101-1-7, per building, plus 2,000 square feet of overall net developable area for each dwelling unit in excess of two dwelling units per building.

Dwelling unit, if approved as part of a MPD overlay zone:

7,500 square feet of overall net developable area, as defined in Section 101-1-7, per building, plus 2,000 square feet of overall net developable area for each dwelling unit in excess of two dwelling units per building.

Lockout sleeping room:

500 square feet of overall net developable area.

Other uses:

None.

- (b) *Width.* 150-foot minimum overall project development width is required, as measured at the yard setback and the street frontage.
- (c) **Yard setback**. The minimum yard setbacks from the overall project development boundary are as follows:

YARD SETBACK

Front: 30 feet

Planning Commission Staff Report -- Eagle Crest DA Amendment Page 94 of 120 7/27/23, 15:41 Exhibit B: Existing Cobabe Development Agreement Page 38 of 61

20 feet minimum, except as otherwise required by this or Side:

any other county ordinance.

20 feet minimum, except as otherwise required by this or Rear: any other county ordinance.

(d) Building height. The maximum height for a building shall be 50 feet.

(Ord. of 1956, § 9C-6; Ord. No. 2006-24)

HISTORY

Print Preview

Amended by Ord. 2021-6 on 3/23/2021 Amended by Ord. 2023-01 on 1/10/2023

Sec 104-11-7 Signs

Signs shall be as permitted in title 110, chapter 2, Ogden Valley signs.

(Ord. of 1956, § 9C-7; Ord. No. 2006-24)

Exhibit "F" Eagle Crest Site Plan



<u>Exhibit "G"</u> Eagle Crest Architectural Depictions











EAGLE CREST ARCHITECTURAL CONCEPT

Exhibit "H" Forest Residential Zone (FR-3) Ordinance

[see attached copy of FR-3 Ordinance consisting of five (5) pages]

Chapter 104-17 Forest Residential Zone FR-3

Sec 104-17-1 Purpose And Intent

Sec 104-17-2 Permitted Uses

Sec 104-17-3 Conditional Uses

Sec 104-17-4 Permitted Signs And Regulations

Sec 104-17-5 Site Development Standards

Sec 104-17-1 Purpose And Intent

The purpose in establishing the Forest Residential, FR-3 zone is to provide for medium density residential uses of apartment clusters or condo-tels adjacent to and in conjunction with major recreational resorts, recreation areas and facilities in the mountain areas of Weber County on the basis that such medium density multiple-family housing is an integral and normal part of a recreational resort complex catering to the needs of both tourists and permanent home ownership. This zone is intended to be used in mountain locations in areas associated with major recreational resorts.

(Ord. of 1956, § 15-1; Ord. No. 9-81)

Sec 104-17-2 Permitted Uses

The following uses are permitted in the Forest Residential Zone FR-3:

- (a) Accessory building incidental to the use of a main building; main building designed or used to accommodate the main use to which the premises are devoted; and accessory uses customarily incidental to a main use.
- (b) Accessory dwelling unit, in compliance with Chapter 108-19.
- (c) Cluster subdivision in accordance with title 108, chapter 3.
- (d) Dwelling unit as part of a Homeowner Association's common facility building, such as a clubhouse, for use by an on-site employed manager or night watchman with the density not greater than one manager or night watchman dwelling for every one hundred residential units within a project or combination of projects.
- (e) Home occupations.
- (f) Household pets.
- (g) Short-term rental, pursuant to Title 108, Chapter 11.
- (h) Single-family, two-family, three-family and four-family dwellings.
- (i) Temporary building or use incidental to construction work. Such building or use to be removed upon completion or abandonment of the construction work.
- (j) Residential facilities for persons with a disability meeting the requirements of section 108-7-13.

(Ord. of 1956, § 15-2; Ord. No. 96-35; Ord. No. 99-29; Ord. No. 2009-14; Ord. No. 2010-20; Ord. No.

2012-3, 2-21-2012; Ord. No. 2015-7, Exh. A, 5-5-2015)

HISTORY

Amended by Ord. 2020-27 on 12/22/2020 Amended by Ord. 2023-01 on 1/10/2023

Sec 104-17-3 Conditional Uses

The following uses shall be permitted only when authorized by a conditional use permit obtained as provided in Title 108, Chapter 4 of this Land Use Code:

- (a) Boardinghouse, lodginghouse, bed and breakfast inn, subject to requirements of section 104-17-5(j).
- (b) Condominium rental apartment (condo-tel).
- (c) Educational/institutional identification sign.
- (d) Group dwelling.
- (e) Lockout sleeping room, maximum of two per dwelling unit.
- (f) Multiple-family dwelling.
- (g) Private park, playground and/or recreation area, but not including privately owned commercial amusement business.
- (h) Public buildings, public park, recreation grounds and associated buildings.
- (i) Public utility substations.
- (j) Time share building.
- (k) Recreation lodge.
- (I) Conference/education center.

(Ord. of 1956, § 15-3; Ord. No. 6-89; Ord. No. 9-81; Ord. No. 20-94; Ord. No. 30-94; Ord. No. 96-42; Ord. No. 99-29; Ord. No. 2010-20)

HISTORY

Amended by Ord. <u>2021-6</u> on 3/23/2021 Amended by Ord. <u>2023-01</u> on 1/10/2023

Sec 104-17-4 Permitted Signs And Regulations

Permitted signs and regulations shall comply with title 110, chapter 2, Valley signs, if located within the Ogden Valley area.

(Ord. of 1956, § 15-4; Ord. No. 99-29)

Sec 104-17-5 Site Development Standards

(a) Minimum lot area. Two different minimum area regulations are recognized based upon the

use of either individual wastewater disposal systems of a community or a group wastewater disposal systems of a community or a group wastewater disposal facility approved by the state division of health as follows:

- (1) Developments using individual wastewater disposal systems:
 - a. For a one-building dwelling, 20,000 square feet of net developable area for a one- family dwelling or the first dwelling unit in a multiple-family dwelling plus 8,000 square feet of net developable area for each additional dwelling unit.
 - b. For group dwellings, 20,000 square feet of net developable area for the first dwelling unit in each building plus 8,000 square feet of net developable area for each additional dwelling unit.
 - c. For other main buildings, 20,000 square feet of net developable area.
 - d. For each rental sleeping room including lockout sleeping room 500 square feet of net developable area in addition to the area required for the dwelling unit containing the sleeping room.
 - e. Notwithstanding the above requirements, the maximum residential density shall not exceed four dwelling units or eight rental quest sleeping rooms per net developable acre of land and provided further that these area and density regulations shall be modified to meet any more stringent area requirements of the county and/or state division of health relating to individual wastewater disposal systems.
- (2) Developments using a community or group wastewater disposal facility meeting the requirements of the state division of health code of wastewater disposal regulations:
 - a. One building dwelling: 6,000 square feet of net developable area:
 - 1. Single-family.
 - 2. Two-family: 7,500 square feet or net developable area for a two-family dwelling.
 - Multiple-family: 7,500 square feet of net developable area plus 2,000 square feet of net developable area for each dwelling unit in excess of two.
 - b. Group dwellings: 7,500 square feet of net developable area for each dwelling plus 2,000 square feet of net developable area for each dwelling unit in excess of two in each building.
 - c. Other main buildings: 7,500 square feet of net developable area. Each rental sleeping room including lockout sleeping: 500 square feet of net developable area in including lockout sleeping addition to the area required for the room dwelling unit containing the sleeping room.
 - d. Notwithstanding the above requirements, the maximum residential density shall not exceed 20 dwelling units or 40 rental guest sleeping rooms per net

- developable acre of land or part thereof.
- e. Net developable area or acre. The term "net developable area" or "net developable acre" is defined as a quantity of ground within a parcel or parcels of land with slopes of less than 30 percent and with soils of sufficient depth and suitable types to ensure against development being a detriment to surface water and groundwater quality.
- (b) Minimum lot width. Minimum lot width: 60 feet.
- (c) Minimum yard setbacks.
 - (1) Front: 25 feet.
 - (2) Side.
 - a. Main building: eight feet with total width of two required side yards of not less than 18 feet plus one foot each side for each one foot main building if over 35 feet high.
 - b. Accessory building: eight feet, except one foot if located at least six feet from rear of main building.
 - c. Side facing street on corner lot: 20 feet.
 - (3) Rear.
 - a. Main building: 30 feet.
 - b. Accessory building: one foot except eight feet where accessory building rears on side yard of adjacent corner lot.
- (d) Main building height.
 - (1) Minimum: one story.
 - (2) Maximum: 35 feet.
- (e) Accessory building height 25 feet, unless meeting requirements of section 108-7-16, Large accessory buildings.
- (f) Lot coverage. No building or group of buildings with their accessory buildings shall cover more than 40 percent of the lot area.
- (g) Open space. At least 40 percent of the lot shall be left in open green space.
- (h) Special regulations. In no case shall the ratio of the total floor area in the building to the total area exceed one to one.
- (i) *Group dwellings and special provisions.* Group dwellings shall be considered as one building for the purpose of front, side and rear yard requirements, the entire group as a unit requiring one front, one rear and two side yards as specified for dwellings and no two separate

dwelling structures shall be closer than 30 feet.

- (j) Bed and breakfast inn special requirements. Bed and breakfast inns shall meet the following requirements:
 - (1) One parking space is required per each rental guest room in addition to two spaces for the owner or host family.
 - (2) Owner or host family shall occupy the building.
 - (3) Meals shall only be served to overnight guests.
 - (4) Signs are limited to one identification sign or nameplate per each inn.
 - (5) Business license shall be obtained.

(Ord. of 1956, § 15-5; Ord. No. 9-81; Ord. No. 16-89; Ord. No. 99-29; Ord. No. 2002-8; Ord. No. 2009-14; Ord. No. 2018-6, Exh. A, 5-8-2018)

Exhibit "I"
Cobabe Ranch Townhomes Site Plan



<u>Exhibit "J"</u> Cobabe Ranch Townhomes Architectural Depictions









COBABE RANCH TOWNHOMES

<u>Exhibit "K"</u> Cobabe Ranch Single-Family Homes Site Plan



<u>Exhibit "L"</u> Cobabe Ranch Single-Family Architectural Depictions









COBABE RANCH ARCHITECTURAL CONCEPT

Exhibit "M" Residential Estate Zones (RE-15/RE-20) Ordinance

[see attached copy of RE-15/RE-20 Ordinance consisting of five (5) pages]

Chapter 104-3 Residential Estates Zones RE-15 And RE-20

Sec 104-3-1 Purpose And Intent

Sec 104-3-2 Permitted Uses

Sec 104-3-3 Permitted Uses Requiring 40,000 Square Feet Minimum Lot Area

Sec 104-3-4 Permitted Uses Requiring Five Acres Minimum Lot Area

Sec 104-3-5 Conditional Uses

Sec 104-3-6 Conditional Uses Requiring Five Acres Minimum Lot Area

Sec 104-3-7 Site Development Standards For RE-15 And RE-20 Zones

Sec 104-3-8 Sign Regulations

Sec 104-3-1 Purpose And Intent

The major purpose of the RE-15 and RE-20 Zones is to provide and protect residential development at a low density in a semi-agricultural or rural environment. It is also to provide for certain rural amenities on larger minimum lots, in conjunction with the primary residential nature of the zone.

(Ord. of 1956, § 3-1; Ord. No. 7-76; Ord. No. 28-82; Ord. No. 2009-15; Ord. No 2011-2, § 3-1, 1-18-2011)

Sec 104-3-2 Permitted Uses

The following uses are permitted in Residential Estates Zones RE-15 and RE-20:

- (a) Accessory building incidental to the use of a main building; main building designed or used to accommodate the main use to which the premises are devoted; and accessory uses customarily incidental to a main use;
- (b) Accessory dwelling unit, in compliance with Chapter 108-19.
- (c) Agriculture and agricultural experiment station;
- (d) Animals and fowl kept for family food production as an incidental and accessory use to the residential use of the lot;
- (e) Church, synagogue or similar building used for regular religious worship;
- (f) Cluster subdivision, in accordance with title 108, chapter 3 of this Land Use Code;
- (g) Corral, stable or building for keeping of animals or fowl, provided such building shall be located not less than 100 feet from a public street, and not less than 25 feet from any side or rear lot line;
- (h) Golf course, except miniature golf;
- (i) Greenhouse and nursery limited to sale of material produced on premises and with no retail shop operation;
- (j) Home occupations;
- (k) Household pets;

- (I) Parking lot accessory to use permitted in this zone;
- (m) Private stables; horses for private use only, and provided that not more than one horse may be kept for each one-half acre of land used for horses within any lot and no horses shall be kept on any lot of less than one-half acre in area;
- (n) Public building; public park, recreation grounds and associated buildings, public schools; private educational institutions having a curriculum similar to that ordinarily given in public schools;
- (o) Single-family dwelling; and
- (p) Temporary building or use incidental to construction work. Such building shall be removed upon the completion or abandonment of the construction work.

(Ord. of 1956, § 3-2; Ord. No. 7-76; Ord. No. 28-82; Ord. No. 14-92; Ord. No. 9-93; Ord. No. 96-35; Ord. No. 2009-15; Ord. No. 2010-20; Ord. No 2011-2, § 3-2, 1-18-2011; Ord. No. 2015-7, Exh. A, 5-5-2015)

HISTORY

Amended by Ord. 2020-27 on 12/22/2020

Sec 104-3-3 Permitted Uses Requiring 40,000 Square Feet Minimum Lot Area

The following uses are permitted in the Residential Estates Zones RE-15 and RE-20: Chinchilla raising.

(Ord. of 1956, § 3-3; Ord. No. 7-76; Ord. No. 2009-15; Ord. No. 2011-2, § 3-3, 1-18-2011)

Sec 104-3-4 Permitted Uses Requiring Five Acres Minimum Lot Area

The following uses are permitted in the Residential Estates Zones RE-15 and RE-20:

- (a) Farms devoted to the hatching, raising (including fattening as incident to raising) of chickens, turkeys or other fowl, rabbit, fish, frogs or beaver hatched or raised on the premises;
- (b) Raising and grazing of horses, cattle, sheep or goats, including the supplementary feeding of such animals, provided that such raising or grazing is not a part of, nor conducted in conjunction with any livestock feed yard, livestock sales yard, slaughterhouse, animal by products business or commercial riding academy.

(Ord. of 1956, § 3-4; Ord. No. 7-76; Ord. No. 2009-15; Ord. No. 2011-2, § 3-4, 1-18-2011)

Sec 104-3-5 Conditional Uses

The following uses shall be permitted only when authorized by a conditional use permit as provided in title 108, chapter 4 of this Land Use Code:

(a) Child day care or nursery.

- (b) Educational/institutional identification sign.
- (c) Private park, playground or recreation grounds and buildings not open to the general public and to which no admission is made but not including privately owned commercial amusement business.
- (d) Public utility substation.
- (e) Residential facilities for handicapped persons meeting the requirements of section 108-7-13 of this Land Use Code.
- (f) Residential facility for elderly persons meeting the requirements of section 108-7-15 of this Land Use Code.
- (g) Water storage reservoir developed by a public agency and meeting requirements of title 108, chapter 10 of this Land Use Code.
- (h) Small wind energy system.

(Ord. of 1956, § 3-5; Ord. No. 3-72; Ord. No. 7-76; Ord. No. 2-79; Ord. No. 28-82; Ord. No. 16-86; Ord. No. 12-91; Ord. No. 14-92; Ord. No. 9-93; Ord. No. 20-94; Ord. No. 30-94; Ord. No. 96-35; Ord. No. 96-42; Ord. No. 2008-8; Ord. No. 2009-14; Ord. No. 2009-15; Ord. No. 2010-20; Ord. No. 2011-2, § 3-5, 1-18-2011)

HISTORY

Amended by Ord. 2021-6 on 3/23/2021

Sec 104-3-6 Conditional Uses Requiring Five Acres Minimum Lot Area

The following uses shall be permitted only when authorized by a Conditional Use Permit as provided in title 108, chapter 4 of this Land Use Code: Private dog kennel, for noncommercial purposes subject to the following:

- (a) No more than ten dogs older than ten weeks;
- (b) A minimum of 25 feet from any lot line, 100 feet from a property line adjacent to a street, and 75 feet from a dwelling on an adjacent lot.

(Ord. No. 2011-2, § 3-6, 1-18-2011)

Sec 104-3-7 Site Development Standards For RE-15 And RE-20 Zones

The following site development standards apply to the RE-15 and RE-20 Zones:

	RE-15	RE-20
Minimum lot area		
Uses listed in 104-3-2 and 104-3-5	15,000 sq. ft.	20,000 sq. ft.
Uses listed in 104-3-3	40,000 sq. ft.	40,000 sq. ft.

	Exhibit B. Existing Cobabo Bovelopmont	rigicomoni i ago oo oi o i
Uses listed in 104-3-4	5 acres	5 acres
Minimum lot width	100 feet	100 feet
Minimum yard setbacks		
Front	30 feet	30 feet
Side	•	
Dwelling	10 feet with total width of 2 side yards not less than 24 ft.	
Other main building	20 feet each side	
Accessory building	10 feet except 1 foot if located at least 6 feet in rear of main building	
Accessory buildings over 1,000 sq. ft. for storage of personal equipment and materials	See section 108-7-16	
Side; facing street on corner lot	20 feet	20 feet
Rear	•	
Main building	30 feet	30 feet
Accessory building	One foot except 10 feet where accessory building rears on side yard of adjacent corner lot	
Main building height		
Minimum	1 story	1 story
Maximum	35 feet	35 feet
Accessory building height	25 feet unless meeting requirements of section 108-7-16, Large accessory buildings	

(Ord. of 1956, § 3-6; Ord. No. 3-72; Ord. No. 7-76; Ord. No. 28-82; Ord. No. 14-91; Ord. No. 2002-8; Ord. No. 2009-14; Ord. No. 2010-20; Ord. No. 2011-2, § 3-7, 1-18-2011)

Sec 104-3-8 Sign Regulations

The height, size and location of the following permitted signs shall be in accordance with the regulations set forth in title 108, chapter 7 or title 110 of this Land Use Code.

- (a) Business signs for legal nonconforming commercial or industrial use including flat, freestanding, projecting, temporary or wall type signs.
- (b) Nameplates flat or wall type.
- (c) Identification and information signs directional, flat, freestanding, projecting, temporary or wall type signs.
- (d) Property signs directional, flat, freestanding, projecting, temporary or wall type signs.

(e) Service signs directional, flat, freestanding, or projecting type signs.

(Ord. of 1956, § 3-7; Ord. No. 7-76; Ord. No. 2010-20; Ord. No. 2011-2, § 3-8, 1-18-2011)

Exhibit "N" Burdened Parcels

<u>Legal Descriptions</u> [totaling five (5) pages]

PART OF THE NORTHEAST QUARTER OF SECTION 21, TOWNSHIP 7 NORTH, RANGE 1 EAST, OF THE SALT LAKE BASE & MERIDIAN. BEGINNING AT NORTHEAST CORNER OF SAID QUARTER SECTION, TUNNING THENCE ALONG THE EAST LINE OF SAID QUARTER SECTION SOUTH 0°20'34" WEST 2117.87 FEET TO THE NORTH BOUNDARY LINE OF PATIO SPRINGS UNIT 1. THENCE ALONG SAID NORTHERN BOUNDARY OF EAGLE RIDGE CLUSTER SUBDIVISION PHASE 4, THENCE ALONG SAID NORTHERLY BOUNDARY OF EAGLE RIDGE CLUSTER SUBDIVISION PHASE 4 FOLLOWING TWO (2) COURSES: (1) NORTH 32°26'24" WEST 185.79 FEET; (2) SOUTH 57°35'00" WEST 157.71 FEET TO THE NORTHERLY BOUNDARY OF EAGLE RIDGE CLUSTER SUBDIVISION PHASE 5. THENCE ALONG SAID NORTHERLY BOUNDARY OF EAGLE RIDGE CLUSTER SUBDIVISION PHASE 5 FOLLOWING FOUR (4) COURSES: (1) ALONG THE ARC OF A 329.99 FOOT RADIUS CURVE TO THE LEFT 184.03 FEET, HAVING A CENTRAL ANGLE OF 31°57'06" WITH CHORD BEARING NORTH 50°46'25" WEST 181.65 FEET:(2) NORTH 66°55'58" WEST 112.60 FEET (3) ALONG THE ARC OF A 329.99 FOOT RADIUS CURVE TO THE LEFT 59.57 FEET HAVING A CENTRAL ANGLE OF 10°20'36" WEST A CHORD BEARING NORTH 71°55'16" WEST 59.49 FEET: (4) NORTH 15°23'05" EAST 203.17 FEET, THENCE NORTH 15°21'56" WEST 220.64 FEET, THENCE ALONG THE ARC OF A 590.00 FOOT RADIUS CURVE TO THE RIGHT 279.01 FEET, HAVING A CENTRAL ANGLE OF 27°05'42" WEST A CHORD BEARING SOUTH 88°10'56" WEST 276.42 FEET, THENCE NORTH 78°16'13" WEST 366.24 FEET, THENCE ALONG THE ARC OF A 2500.00 FOOT RADIUS CURVE TO THE LEFT 488.75 FEET, HAVING A CENTRAL ANGLE OF 11°12'05" WITH A CHORD BEARING NORTH 83°52'16" WEST 487.97 FEET, THENCE NORTH 89°28'18" WEST 231.24 FEET, THENCE NORTH 0°23'31"EAST 23.88 FEET, THENCE SOUTH 89°22'31" EAST 1317.16 FEET, THENCE NORTH 00°22'10" EAST 1337.50 FEET TO THE NORTHLINE OF SAID QUARTER SECTION THENCE ALONG SAID NORTH LINE SOUTH 89°27'39" EAST 1316.19 FEET TO THE POINT OF BEGINNING. LESS AND EXCEPTING THEREFROM THAT PORTION OF THE NORTHEAST QUARTER OF SECTION 21, TOWNSHIP 7 NORTH, RANGE 1 EAST, SALT LAKE BASE & MERIDIAN LOCATED IN THE COUNTY OF WEBER, STATE OF UTAH, DESCRIBED AS FOLLOWS: COMMENCING AT THE NORTHEAST CORNER OF SAID SECTION 21. THENCE SOUTH 90°00'00" WEST 640.98 FEET TO THE TRUE POINT OF BEGINNING. THENCE SOUTH 54°32'05" WEST 44.00 FEET, THENCE NORTH 35°27'55" WEST 64.00 FEET, THENCE NORTH 54°32'05" EAST 44.00 FEET, THENCE SOUTH 35°27'55" EAST 64.00 FEET TO THE POINT OF BEGINNING. LESS AND EXCEPTING: FAIRWAYS DRIVE ROAD DED PLAT BK 93 PG085-089. E# 3248948

Weber County Parcel No. 22-015-0110 (Totaling 61.12 Acres)

PART OF THE SOUTH 1/2 OF SECTION 22, TOWNSHIP 7 NORTH, RANGE 1 EAST, SALT LAKE BASE AND MERIDIAN, U.S. SURVEY. BEGINNING AT A POINT WHICH IS DUE SOUTH 1551.52 FEET AND DUE WEST 458.97 FEET FROM THE CENTER OF SAID SECTION 22 (MON. IN PLACE); RUNNING THENCE NORTHEASTERLY ALONG THE ARC OF A REGULAR CURVE TO THE LEFT 101.51 FEET (R=2224.06 FEET, CHORD BEARS NORTH 44°56'17" EAST 101.51 FEET); THENCE NORTH 43°37'50" EAST 169.28 FEET; THENCE NORTHEASTERLY ALONG THE ARC OF A REGULAR CURVE TO THE LEFT 30.00 FEET (R=2669.00 FEET, CHORD BEARS NORTH 43°18'30" EAST 30.00 FEET), THENCE SOUTH 43°45'16" EAST 300.00 FEET; THENCE SOUTH 44°02'23" WEST 300.77 FEET; THENCE NORTH 43°45'16" WEST 300.00 FEET TO THE PLACE OF BEGINNING. (P.O.B.IS P.C. ON EASTERLY R-O-W LINE OF WOLF CREEK DRIVE). EXCEPTING THEREFROM: A PARCEL OF LAND IN FEE FOR STATE HIGHWAY SR-158 INCIDENT TO THE CONSTRUCTION OF IMPROVEMENTS DEEMED NECESSARY UNDER PROJECT HPP-0158(116)0, BEING PART OF AN ENTIRE TRACT OF LAND SITUATE IN THE SOUTHEAST 1/4 SOUTHWEST 1/4 OF SECTION 22, TOWNSHIP 7 NORTH, RANGE 1 EAST, SALT LAKE BASE & MERIDIAN, THE BOUNDARY OF SAID PARCEL IS DESCRIBED AS FOLLOWS: BEGINNING AT THE INTERSECTION OF THE GRANTORS NORTH PROPERTY LINE WITH THE EXISTING EAST RIGHT OF WAY LINE OF SAID STATE HIGHWAY SR-158 AT A POINT 1334.89 FEET SOUTH 00°17'28" WEST ALONG THE QUARTER SECTION LINE AND 248.67 FEET WEST FROM THE CENTER OF SAID SECTION 22, RUNNING THENCE ALONG SAID EAST RIGHT OF WAY LINE THE FOLLOWING THREE (3) COURSES: (1)SOUTHWESTERLY 30.00 FEET FOLLOWING THE ARC OF A CURVE TO THE RIGHT, HAVING A RADIUS OF 2669.00 FEET (NOTE: CHORD BEARS SOUTH 43°34'17" WEST FOR A DISTANCE OF 30.00 FEET); (2) SOUTH 43°55'11" WEST A DISTANCE OF 169.28 FEET: (3) SOUTHWESTERLY 101.50 FEET ALONG THE ARC OF A CURVE TO THE RIGHT HAVING A RADIUS OF 2224.06 FEET (NOTE: CHORD BEARS SOUTH 45°11'42" WEST FOR A DISTANCE OF 101.49 FEET) TO THE GRANTORS SOUTH PROPERTY LINE, THENCE SOUTH 43°27'56" EAST A DISTANCE OF 19.05 FEET ALONG SAID SOUTH PROPERTY LINE, THENCE NORTH 49°12'35" EAST A DISTANCE OF 115.84 FEET, THENCE NORTHEASTERLY 185.38 FEET ALONG THE ARC OF A CURVE TO THE LEFT, HAVING A RADIUS OF 943.00 FEET (NOTE: CHORD BEARS NORTH 43°34'41" EAST FOR A DISTANCE OF 185.08 FEET) TO SAID NORTH PROPERTY LINE, THENCE NORTH 43°27'56" WEST A DISTANCE OF 26.63 FEET ALONG SAID NORTH PROPERTY LINE TO THE POINT OF BEGINNING. THE ABOVE DESCRIBED PARCEL CONTAINS 8192 SQ FT OR 0.188 ACRE IN AREA.

Weber County Parcel No. 22-016-0079 (Totaling 1.87 Acres)

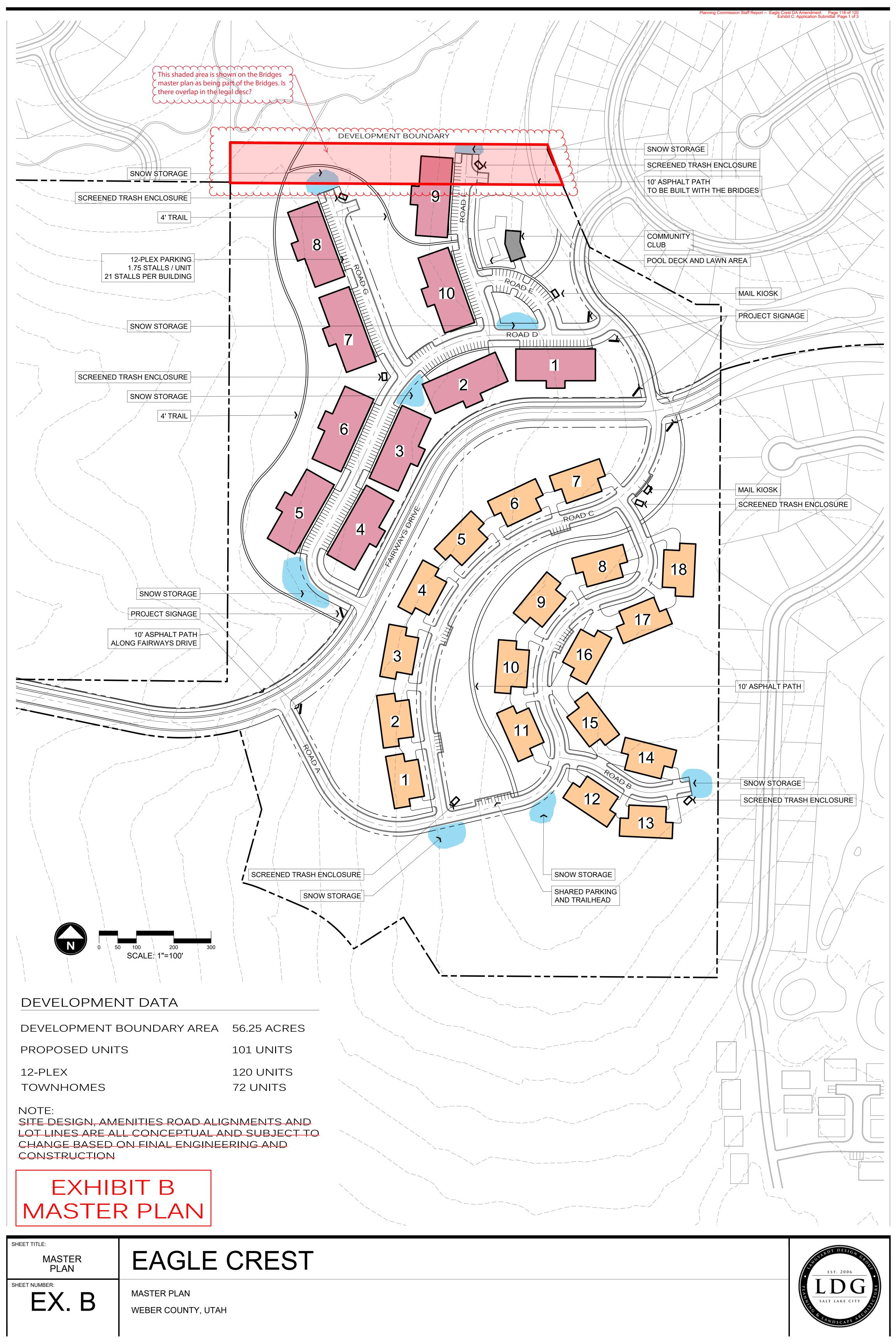
A PART OF THE SOUTH HALF OF SECTION 22. TOWNSHIP 7 NORTH, RANGE 1 EAST, OF THE SALT LAKE BASE AND MERIDIAN. BEGINNING AT A POINT ON THE EASTERLY RIGHT-OF-WAY LINE OF WOLF CREEK DRIVE BEING LOCATED SOUTH 00°17'28" WEST 1354.41 FEET ALONG THE EAST LINE ON THE SOUTHWEST QUARTER OF SAID SECTION AND NORTH 90°00'00" WEST 230.22 FEET FROM THE NORTHEAST CORNER OF SAID SOUTHWEST QUARTER: RUNNING THENCE ALONG SAID EASTERLY RIGHT-OF-WAY LINE THE FOLLOWING FIVE (5) COURSES: (1) ALONG THE ARC OF A 943.25 FOOT RADIUS CURVE TO THE LEFT 11.87 FEET, HAVING A CENTRAL ANGLE OF 00°43'16", CHORD BEARS NORTH 37°34'48" EAST 11.87 FEET; (2) NORTH 37°13'11" EAST 62.30 FEET; (3) ALONG THE ARC OF A 3633.87 FOOT RADIUS CURVE TO THE LEFT 196.11 FEET. HAVING CENTRAL ANGLE OF 03°05'32", CHORD BEARS NORTH 35°40'25" EAST 196.09 FEET; (4) ALONG THE ARC OF A 2699.04 FOOT RADIUS CURVE TO THE LEFT 562.11 FEET, HAVING A CENTRAL ANGLE OF 12°04'00", CHORD BEARS NORTH 31°12'55" EAST 561.07 FEET; (5) NORTH 25°10'55" EAST 167.79 FEET; THENCE SOUTH 64°49'05" EAST 159.47 FEET; THENCE SOUTH 36°26'32" EAST 261.29 FEET; THENCE SOUTH 52°33'51" WEST 109.84 FEET; THENCE SOUTH 37°26'09" EAST 19.37 FEET; THENCE SOUTH 36°26'32" EAST 50.01 FEET; THENCE SOUTH 53°49'51" EAST 373.44 FEET; THENCE SOUTH 46°20'04" EAST 394.83 FEET; THENCE SOUTH 20°10'47" WEST 172.94 FEET; THENCE NORTH 86°04'28" WEST 334.28 FEET TO THE NORTHEAST CORNER OF THE CASCADES AT MOOSE HOLLOW CONDO PHASE 5; THENCE ALONG THE NORTHERLY BOUNDARY LINE OF SAID PHASE 5 NORTH 44°47'34" WEST 165.96 FEET TO THE NORTHWEST CORNER OF SAID PHASE 5 SAID POINT ALSO BEING THE NORTHEAST CORNER OF THE CASCADES AT MOOSE HOLLOW CONDO PHASE 6; THENCE ALONG THE NORTH BOUNDARY OF SAID PHASE 6 THE FOLLOWING TWO (2) COURSES: (1) NORTH 44°47'34" WEST 42.13 FEET; (2) NORTH 39°12'48" WEST 81.82 FEET TO THE NORTHWEST CORNER OF SAID PHASE 6 SAID POINT ALSO BEING THE NORTHEAST CORNER OF THE CASCADES AT MOOSE HOLLOW CONDO PHASE 7; THENCE ALONG THE BOUNDARY LINE OF SAID PHASE 7 THE FOLLOWING FIVE (5) COURSES: (1) NORTH 39°12'48" WEST 148.45 FEET; (2) NORTH 60°27'05" WEST 71.76 FEET; (3) NORTH 84°14'30" WEST 49.97 FEET; (4) SOUTH 34°17'37" WEST 213.48 FEET; (5) SOUTH 00°31'06" WEST 253.28 FEET TO THE SOUTHWEST CORNER OF SAID PHASE 7 SAID POINT ALSO BEING ON THE NORTH BOUNDARY LINE OF THE CASCADES AT MOOSE HOLLOW CONDO PHASE 3; THENCE ALONG THE BOUNDARY OF SAID PHASE 3 THE FOLLOWING TWO (2) COURSES: (1) SOUTH 90°00'00" WEST 118.57 FEET; (2) SOUTH 00°27'18" WEST 98.78 FEET TO THE SOUTHWEST CORNER OF SAID PHASE 3 SAID POINT ALSO BEING THE NORTHWEST CORNER OF THE CASCADES AT MOOSE HOLLOW CONDO PHASE 1; THENCE ALONG THE BOUNDARY LINE OF SAID PHASE 1 AND ITS EXTENSION SOUTH 70°55'49" WEST 263.86 FEET; THENCE NORTH 79°07'31" WEST 98.17 FEET TO THE SOUTHEAST CORNER OF PARCEL NUMBER 220160079; THENCE ALONG THE BOUNDARY OF SAID PARCEL 220160079 THE FOLLOWING TWO (2) COURSES: (1) NORTH 44°17'09" EAST 300.74 FEET; (2) NORTH 43°29'21" WEST 271.81 FEET TO THE POINT OF BEGINNING. CONTAINING 15.975 ACRES.

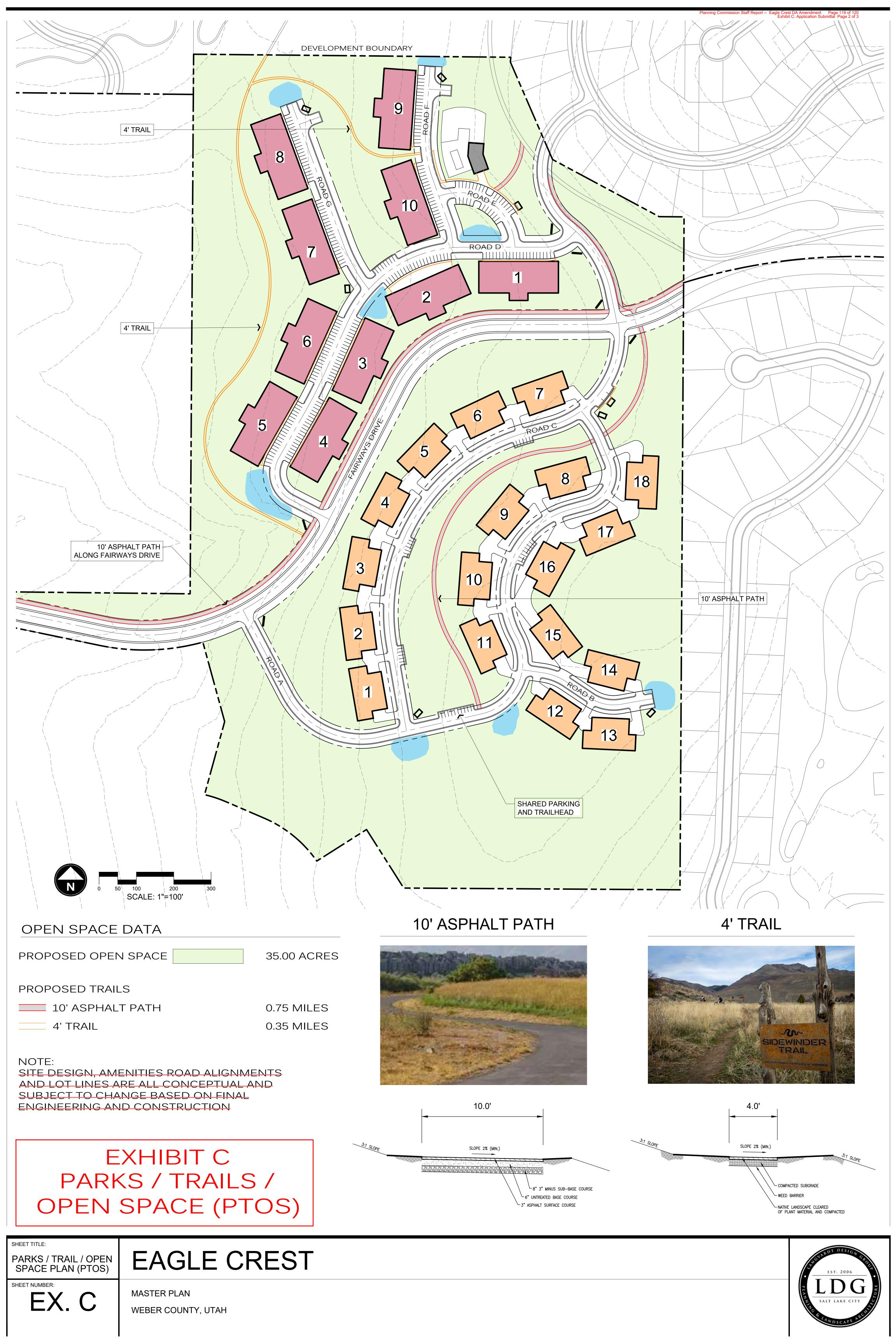
Weber County Parcels 22-016-0108, 22-016-0085 and 22-016-0098 (Totaling 15.975 Acres)

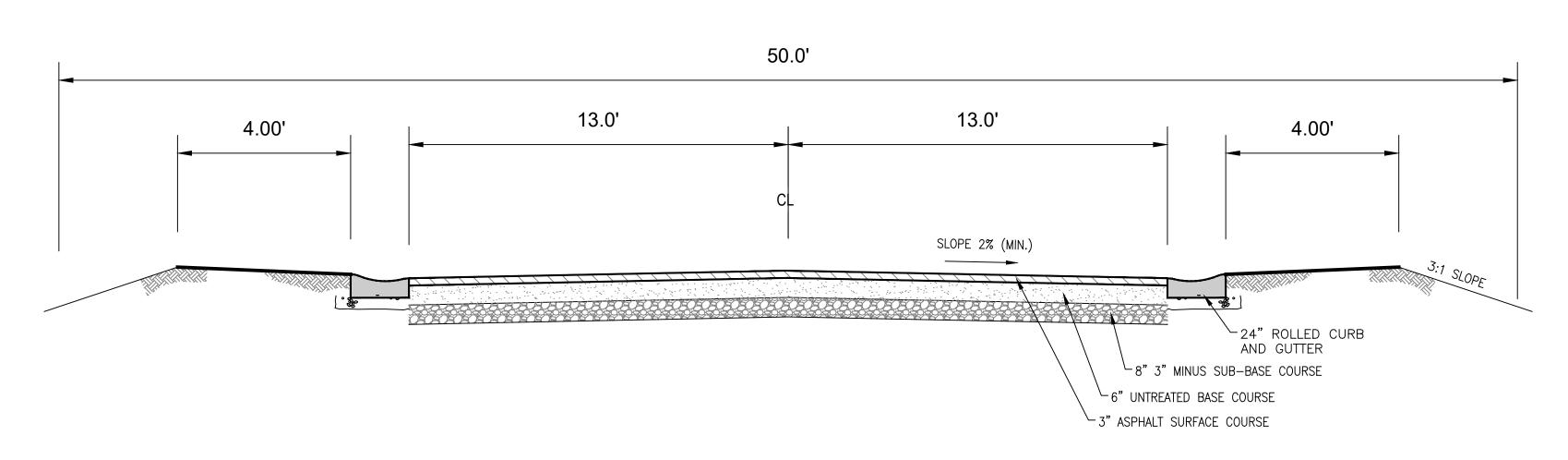
ALL OF THE PARK WITHIN ELKHORN SUBDIVISION PHASE 3, WEBER COUNTY, UT Weber County Parcel No. 22-148-0014 (Totaling 4.77 Acres)
PART OF THE NORTH HALF OF THE NORTHWEST QUARTER OF SECTION 26, TOWNSHIP 7 NORTH, RANGE 1 EAST, SALT LAKE BASE & MERIDIAN. BEGINNING AT A POINT EAST 2632.68 FEET AND SOUTH 3862.30 FEET FROM THE CENTER OF SECTION 22, TOWNSHIP 7 NORTH, RANGE 1 EAST, SALT LAKE BASE & MERIDIAN (BASIS OF BEARING: NORTH 89°14'39" WEST FROM SAID CORNER TO THE WEST QUARTER CORNER OF SAID SECTION 22); THENCE AS FOLLOWS: SOUTH 89°47'44" EAST 942.59 FEET; THENCE SOUTH 00°12'16" WEST 162.31 FEET TO THE SOUTH LINE OF THE NORTH HALF OF THE NORTHWEST QUARTER OF SAID SECTION 26; THENCE NORTH 89°48'10" WEST 943.33 FEET TO THE WEST SECTION LINE OF THE SAID SECTION 26; THENCE NORTH 00°27'53" EAST 162.43 FEET ALONG THE WEST SECTION LINE OF THE SAID SECTION 26 TO THE POINT OF BEGINNING.
Weber County Parcel No. Parcel 22-020-0028 (Totaling 3.51 Acres)
A PART OF THE WEST HALF OF SECTION 26, TOWNSHIP 7 NORTH, RANGE 1 EAST, OF THE SALT LAKE BASE AND MERIDIAN. BEGINNING AT THE WEST QUARTER CORNER OF SAID SECTION 26 AND RUNNING THENCE NORTH 00°26'26" EAST 1301.92 FEET ALONG THE WEST LINE OF THE NORTHWEST QUARTER OF SAID SECTION 26; THENCE SOUTH 89°48'06" EAST 2480.76 FEET ALONG THE SOUTH LINE OF THE TRAPPERS RIDGE AT WOLF CREEK P.R.U.D. PHASE 6 IN PART; THENCE SOUTH 18°43'07" WEST 794.95 FEET; THENCE SOUTH 64°21'31" WEST 942.83 FEET; THENCE SOUTH 06°50'26" WEST 798.28 FEET; THENCE NORTH 89°34'09" WEST 1295.09 FEET TO THE WEST LINE OF THE SOUTHWEST QUARTER OF SAID SECTION 26; THENCE ALONG THE WEST LINE OF SAID SOUTHWEST QUARTER NORTH 00°22'02" EAST 650.49 FEET TO THE POINT OF BEGINNING. CONTAINING 82.147 ACRES.
Weber County Parcel No. 22-020-0040 (Totaling 82.147 Acres)

A PART OF THE SOUTHWEST QUARTER OF SECTION 26 AND THE SOUTHEAST QUARTER OF SECTION 27, TOWNSHIP 7 NORTH, RANGE 1 EAST, OF THE SALT LAKE BASE AND MERIDIAN. BEGINNING AT A POINT ON THE WEST LINE OF SAID SOUTHWEST QUARTER BEING LOCATED SOUTH 00°22'02" WEST 650.49 FEET ALONG THE WEST LINE OF SAID SOUTHWEST QUARTER FROM THE WEST QUARTER CORNER OF SAID SECTION 26; RUNNING THENCE SOUTH 89°34'09" EAST 1295.09 FEET; THENCE SOUTH 06°50'26" WEST 90.20 FEET; THENCE SOUTH 37°35'19" WEST 417.03 FEET; THENCE SOUTH 00°11'11" EAST 249.54 FEET; THENCE NORTH 89°53'01" WEST 384.50 FEET; THENCE SOUTH 01°24'08" WEST 241.54 FEET; THENCE SOUTH 87°08'25" WEST 28.30 FEET; THENCE SOUTH 00°18'15" WEST 296.81 FEET; THENCE NORTH 89°14'24" WEST 612.99 FEET; THENCE NORTH 07°06'32" WEST 40.83 FEET; THENCE NORTH 89°39'49" WEST 1320.00 FEET; THENCE SOUTH 00°13'11" WEST 367.32 FEET; THENCE SOUTH 85°37'40" WEST 1296.42 FEET; THENCE NORTH 00°16'28" EAST 810.03 FEET; THENCE SOUTH 89°38'25" EAST 1011.78 FEET; THENCE NORTH 13°28'41" WEST 861.60 FEET; THENCE SOUTH 89°34'09" EAST 1806.75 FEET TO THE POINT OF BEGINNING. CONTAINING 90.542 ACRES.

Weber County Parcel Nos. 22-021-0048, 22-021-0006 and 22-021-0111 (Totaling 90.542 Acres)



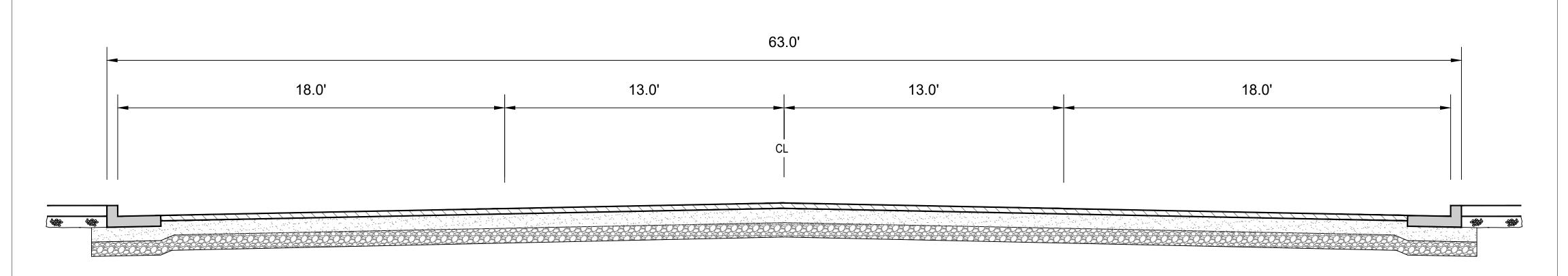




NOTE:
ALL DEPTH STANDARDS ARE MINIMUM AND MORE CAN BE REQUIRED BASED ON GEOTECHNICAL REPORT

50' ROW - TYPICAL PRIVATE ROADWAY

NOT **TO** SCALE



NOTE: ALL DEPTH STANDARDS ARE MINIMUM AND MORE CAN BE REQUIRED BASED ON GEOTECHNICAL REPORT

50' ROW - TYPICAL PRIVATE ROADWAY

NOT **TO** SCALE

ROAD PROFILES

NOT TO SCALE

EXHIBIT D TECHNICAL GUIDELINES

TECHNICAL GUIDELINES

SHEET NUMBER:

EX. D

SHEET TITLE:

EAGLE CREST

